



Old Blandford Church, Petersburg, Virginia {Richard Yarborough's grave marker is bottom center, above.}

Volume 8 Assorted Yarbroughs in Alabama, Georgia, South Carolina & Virginia

Compiled by Pauline Gray

Leonard Yarbrough, Editor

June 2015

Published by The Yarbrough National Genealogical & Historical Association, Inc. [©] Yarbrough National Genealogical & Historical Association, Inc. 2015.

Dedication

Whether we wish to admit it or not, we are the future of our ancestors, as our descendants are our future. We owe our descendants our dreams and bequeath to them the legacy of our collective accomplishments – nothing more and nothing less. To our descendants, we charge you with the honoring of your heritage. Your ancestors were hardy folk, god-fearing and plain spoken, and who recognized that nothing was due them except that which they themselves earned. They were not ashamed to profess their belief in God, their country and the American ideal. Of course, there were a few rapscallions in our collective history, but neither more nor less than in any other family.

We too easily forget what it took to forge a life in a new world, one rife with peril and with little at hand but a steadfast determination to not only survive but to thrive. Our ancestors bequeathed us with their genes, aspirations and talents. It is therefore fitting that the Blandford Series of Yarbrough Family Records be dedicated to them for making it possible for us to be who we are.

To paraphrase Robert Kincaid¹, "The dreams they had were good ones. They didn't all come true, but they were worth having, all the same."

Acknowledgement

100000

The Yarbrough Association is greatly indebted to the vision and efforts of Cathy Y. Walker and William A. (Bill) Yarbrough, the late president and vice-president of the YNGHA, respectively, for beginning the project to digitize the 150+ volumes of records accumulated over the life of the Association. Fulfilment of the project was through the efforts of a number of officers and members, including Bill's son Mark, Rachel and Don Yarbrough, Hal Yarbrough, Jan and Jim Yarbrough, Ann and Al Bush, Elaine and Lyle Wolf, Joan Y. Singlaub, and Joanne and Bill Augspurger.

It was my privilege to be a part of this dedicated team.

Leonard

Leonard Yarbrough, Editor Blountsville, AL June 14, 2015

¹ The Bridges of Madison County, Robert James Waller, Warner Books, Inc., New York, 1992

Preface

These records are the legacy of our Yarbrough family researchers, to whom much is owed. The known family researchers include Jean Baker, Ann Y. Broadbent, Mary Y. Daniel, Frances (Rea) Donohue, Betty Humrighouse, Pauline Gray, Evelyn Goble, Nelle Morris Jenkins, Ophelia Kessler, Frances Lockwood, Karen Mazock Renee Smelley, Dorothy Svec, Jeanette Wilson, Cleveland "Cy" Yarborough, Edna Yarbrough, George A. Yarbrough, and Robert Price Yarbrough.

The originals of these volumes are being kept for the benefit of future generations by the Williamson County Library, Franklin, Tennessee.

No claims of accuracy or authentication of the material herein are made or may be assumed. Many of these records have been superseded by subsequent research. Hence, there are records which are erroneous and unreliable; it would have been a Herculean task to attempt to correct all of them. Fortunately, there are only a few critical genealogical facts that are involved, and which are correctly stated here:

- Richard (the Immigrant) Yarborough was never married to Frances Proctor;
- Ambrose Yarbrough did not immigrant from Yorkshire; he is now believed to be a descendant of Richard the Immigrant;
- There are so far only two proven sons of Old Richard John and Richard II;
- There is so far no evidence proving Joshua Yarborough I to be a descendant of Old Richard.
- The "Old Country" referred to in old documents and letters is the Colony of Virginia, not England or the Old World.
- There were not seven brothers who immigrated from "the old country"; in fact, it now appears there were three brothers and four sons of the brothers. Which were the fathers and which were the sons are so far unknown.

In spite of these inaccuracies, these records comprise much of our history and some of our accomplishments. There are pages whose print quality is so poor that word recognition was not possible. In spite of that, at least partial capability for searching these volumes is provided, as well as an index to each volume. Nonetheless, the viewer is cautioned to perform his/her own due diligence in connection with any use of this material.

The various spellings of the Yarbrough surname have never been applied consistently, even within a given family. To the extent possible, the names in the index reflect the names used on the source pages; where it wasn't clear as to which might be the proper spelling, the spelling used is "Yarbrough".

The material contained herein is subject to the copyright laws of the United States. Material may be freely used by Yarbrough family researchers so long as proper attribution to the <u>Yarbrough</u> <u>National Genealogical & Historical Association, Inc</u>. is given. This material, in whole or in part, may not be used for any other purposes without the express written permission of the Yarbrough National Genealogical & Historical Association.

We welcome the <u>submission</u> of any Yarbrough family information that can be added to our growing data base. More information about the extended Yarbrough families can be found at our website, <u>http://www.yarbroughfamiy.org</u>. If you are a Yarbrough or a member of one of our allied families, we invite you to join our family association.

WILL of JAMES W. YARBROUGH²

The State of Alabama) Coosa County) Orphans Court Vacation August 12th A.D. 1839

This day came William G. Yarbrough and produced to the Court an instrument writing of which the following is a copy, to wit,

"James W. Yarbrough in the time of his last sickness being of sound mind and memory, though debilitated in body, on the evening of the seventeenth of July in the Year of Our Lord One Thousand Eight hundred and Thirty Nine, being the evening of the day preceeding his death, at his habitation in the City of Wetumpka, in that part of it known as the Sixth Ward, and comonly [sis] called the Fraction or North Wetumpka, where he the said James W. Yarbrough had resided for several years previous to his death, made, declared and published <u>this</u> nuncupative Will in the presence of Hardy Griffin Silas B. Cater, and Henry M. Gleason, who have hereunto subscribed our names as Witnesses thereto in words and in substance as follows.

"I concideration [sis] of the love I have for my Brother William G. Yarbrough, who is only a half Brother of mine, but who has been a brother to me and in concideration [sis] of a previous agreement which has Existed between myself and the said William G. Yarbrough and for the many services, work and labour done by the said William G. Yarbrough for my benefit, my will is that the said W^{m} G. Yarbrough have one third of the lot and improvements occupied by Pinkney Stow and called <u>Mascu</u>'s Lot, which have been improved by myself and the said William G. Yarbrough."

to which he called upon the persons present without nameing [sic] any person or persons, particularly, to understand that.

¹Coosa County, Alabama Wills and Probate Minutes, Vol.A, p.296. such was his last will & intention and that he (the said James Yarbrough) wished his Executors or administrators to do him Justice. Given under our hand this 2nd day of August 1839.

/s/ Hardy Griffin /s/ Silas B. Cater /s/ Henry M. Gleeson

and prays that the same may be admitted to probate as the nuncupative Will of James W. Yarbrough Deceased and it appearing to the satisfaction of the Court that the said James W. Yarbrough, while in sound mind and memory did declare said instrument or the substance thereof in the presence of the subscribing witnesses thereto to be his last Will as aforesaid. And it further appearing to the Court that the residence of the said Yarbrough at the time of his death was in Coosa County, that there is no widow or next of kin other than William G. Yarbrough within this County of this State to whom Letters Testamentary or Letters of Administration could Issue--It is therefore ordered that said instrument of writing be admitted to probate and probated as the Nuncupative Will of James W. Yarbrough deceased And it is further ordered by the Court that Letters of Administration with the Will annexed Issue to William G. Yarbrough on his entering into bond with approved security in the sum of Twenty Thousand Dollars

14 1

· · in

/s/ E. Pond Judge C.C.C.C.

8

FAYETTE CO ALA. CEMETERY

Yarbrough, Mary Frances1869-1941

- 1. June 5, 1844-Aug. 2, 1912 s.
- Mrs. Victory, wife of S. Yarbrough Jan. 1, 1841-Jan 31, 1912 **
- 11 F. D.
- Oct. 27, 1867-Oct. 5, 1895 May 12, 1861-July 27, 1911 1 41 J. A.
 - 11 Hester--wife of H. F. Yarbrough Jan 29, 1863-May 16, 1890
 - Albert F. son of H. F. and Hester, May 13, 1883-May 20, 1890--7 yrs 2 mo. 7 days.

..

PARTIAL LIST OF MARRIAGES IN FAYETTE CO., ALA taken from Birmingham Gen. Soc. Quarterly-Pioneer Trails

n

Isaac Yerby to Mahala Walder-Dec. 18, 1873 James T. Yerby to Maggie Hone-April 2, 1884 Louisia Yerby to Noah Oswalt--April 25, 1880 S. E. Yerby to J. D. Michell-Jan. 29, 1878 J. N. Bud Yerby to M. E. Shepherd--Feb. 13, 1879

ALABAMA MAFRIAGES

Chambers County--from folder of Lillian Head and from Velma Winn

Littleton Yarbrough and Malissa House 16 Jan. 1840 by John M. Duke M. G. p. 33 John H. Yarbrough and Mary A. Muldrew 6 April 1840 by Wn. B. Richardson Jackson Yarbrough and Mary Farrar 7 July 1840 Eliza Yarbrough and Benjamin Stoneaker 30 Dec. 1840

Nimrod Yarbrough (L. S) for both Littleton and John H.

These from only Mrs. Winn. Franklin Yarbrough and Elizabeth Foster Apr. 28, 1836

John Yarbrough and Jane Roberts Apr. 10, 1837 Wm J. Yarbrough and Eliza J. Holt Feb. 5, 1856

Juni Stone & The Recordo 6 July 1852 Julin 12 Dysin & whe & mily of Wilker Co., Sho to Henry m you gtermestine co ala g Book 8 P. 187 Things Morgan to Henry yarbrough 29 Sept 1849 all 9 Stotegela & firmestore Co. 72 \$200 Joly 7852 John A And willing of Estate & Pary Bartlet ded it Jok - yoursough in right John wife Harry unn, firmerly, narry linn & Corf 36 June 18 4 8 El. Rever Semilare Co. S. y yarder give Segur Themater mannel for the are wit

Marriages of MARENGO COUNTY--from folder of Lilian Head in file of Charles Yarbrough

Nathan Yarbrough and Melinda Young, 24 Aug. 1820 William Yarbrough, security. Elizabeth Yarbrough and William Anderson, 8 Aug. 1822 (23 Aug. 1822 another source) Milly Yarbrough and Cainan Pistole, 12 June 1823 Nathan Yarbrough, security Mary Yarbrough and Wilson Hildreth, 3 May 1825 Richard Pearson and Laurdray Yarbrough, 2 May 1825 William Yarbrough and Martha Sample, 15 Oct. 1826 Martha Yarbrough to William Hildreth, 23 Jan 1822 Laurene Yarbrough to Leonard Pearson, 2 June 1825 Eydia Yarbrough to W. N. Yarbrough 20 Aug. 1829 Lydia Yarbrough to John M. N. Smith 5 Oct. 1829 executed 20 Aug. 1829, Alfred Yarbrough, security, Book 8 p. 197 Sarah Yarbrough to Wm Pace, 8 April 1830

James Yarbrough to Sarah Axion, 21 Nov. 1833 Thomas Yarbrough to Yarbrough 5 Nov. 1830

SUMTER COUNTY, ALABAMA

Complete file of all Yarbrough grooms of Sumter Co. listed in marriage books through 1964 Nathan M. Yarbrough to Mary J. Tidmore, 4 Oct. 1851, W. M. Yarbrough, security;

Book 2, p. 144.

Wm. N. Yarbrough to Mary E. Lewis, 25 Oct. 1851, N. M. Yarbrough, security, Book 2, p. 146.

George Yarbrough to Ada Amson, 1 aug 1842 Book 1, page 226 William Yarbrough to Sarah Good, 8 July 1846, Book 1, page 371 William Yarbrough to Catherine Boyd, 5 Nov. 1846, Book 1, p. 377. James Yarbrough to Mary G. Ranier, 8 Feb. 1854, Book 2, p. 223 George W. Yarbrough to Frances Chatman, 28, Dec. 1857, Book 2, p. 361 N. S. Yarbrough to Sally S. Manley (or Hanley) 17 June 1858, Book 2, p. 375. J. H. Yarbrough to Ida Culpepper, 14, Dec. 1885, Book 4, p. 388 David Yarbrough to Eleanor Woods, 16 Nov. 1860, Book 9, p. 33 Sunter County, Alabama

HENRY COUNTY, TENNESSEE

Deed Book J Page 247

The State of Alabama Sumter Co.

I, William Jefferson Yarbrough of said county being son of Phebe Yarbrough (dec'd) farmer wife of George Yarbrough and daughter of Zechariah Wyatt, dec'd, formerly of Henry Co., Tenn. appoints brother George W. Yarbrough of Sumter Co. lawful attorney, to sue and recover from John H. Warren and Nathaniel Porter executors of last will and testament of my grandfather Zechariah Watt (dec'd).

15 Sept. 1849 Signed William Jefferson Yarbrough recorded 5 Nov. 1849

Book I page 164

James J. Yarbrough of Benton County, Tennessee, one of the heirs of Phoebe Yarbrough dec'd of Sumter Co., Ala. . . . grant. . .Nathaniel Portor. . . . all the right title. .to estate of Zachariah Wyatt, Dec'd.

11 Dec. 1846 Signed James J. Yarbrough Recorded 1 Mar. 1847

Tuscaloosa Co. Ala Marriages

from Birmingham Genealogical Society Quarterly--Pioneer Trails

(Yerbys one of 1st settlers from N. C. between 1810 and 1820)

Martha Yerby to Allridge Dec. 30, 1847 Enoch W. Yerby and Narcissa Burroughs—July 18, 1848 James Yerby and Margarette McAlter 1851 Mary Yerby and Thomas E. Evans—Aug. 3, 1838

SENATOR GEORGE W. YARBROUGH

After thirty years' service in Alabama public education, GEORGE WASHINGTON YARBROUGH of Randolph County, Alabama, ran for and was elected to the Alabama State Senate for the 1955-59 term, where he served as Chairman of the Senate Education Committee.

Having been educated in the public schools of Randolph County, he received in 1924, as Valedictorian, his A.B. degree from Howard College, where he was President of the Student Body. Later, in 1940, he received an M.A. degree, in School Administration, from the University of Alabama.

Senator Yarbrough was horn in Randolph County, Alabama, the county in which he lived many years, on November 22, 1892, at Lamar. He was the son of John Thomas Yarbrough and Lucinda Chaffin Yarbrough.

This line of Yarbroughs connects with English Yarbrough line of Richard Yarbrough, who immigrated to America in 1653. Senator Yarbrough has personally done genealogical research which connects his immedite predecessors with Richard Yarbrough.

From his grandfather, William Yarbrough of Henry County, Georgia, who married Eleanor Gentry, George W. Yarbrough's line goes back as follows:

> William Yarbrough of Henry Co., Georgia Thomas Yarbrough of Fairfield Co., South Carolina John Yarbrough, Jr. of Fairfield Co., South Carolina John Yarbrough, Sr. of Amelia Co., Virginia Thomas Yarbrough of Amelia Co., Virginia John Yarbrough of King William Co., Virginia Richard Yarbrough, Immigrant, King & Queen Co., Virginia

Prior to his entry into politics, Senator Yarbrough's life work was school administration and college teaching. He worked as an administrator in schools at Berry and Wedowee, Alabama, as well as teaching in Howard College. Also, he served his country in 1917-19 in Worl War I. Following his term in the Alabama State Senate, he retired to his home in Wedowee, Alabama.

-95-

SEVIER COUNTY.	ARKANSAS	1860	CENSUS
----------------	----------	------	--------

FRANKLIN TWP

JACKSON TWP

PARACLIFTA TWP

D-229		D-988	
YARBOROUGH, M. P. (fm:	r) 42 m Miss	YARBOROUGH, Gilson Eblksm)	50 m Il
Minerva	31 f #	Elizabeth	30 f #
James	16 m "	Georgia A.	12 f Te
Alfred	10 m "	William	8 m Ar
Abigil	7f "	Martha J.	4 f Ar
Hiram	5 m "	Noah	2 m *
J. H.	3 m "		
Smith, Edward	25 m NY	D-989	
Rena, Solomon	34 m Pa	YARBOROUGH, Owen	22 m Ar
Osteen, D. J.	25 m Miss	Helen	19 f Mi
Phillips, H. A.	22 m Va.		

RED RIVER TWP

D-317	10	00	D-1198	32 m NO
YARBOROUGH, Jesse H.	(1mr)07 m	DU	YARBOROUGH, S. M. (mech)	
Mary A.	60 f	SC	Amanda	20 f Te
Nancy M.	30 f	Ala	Joseph	5 m "
William	20 m	Ala	Nancy	3 f '

D-318

YARBOROUGH, Jesse W. (fmr)29 m Ala

Rachel H.	24 f	Ala
John M.	5 m	11
Elizabeth A.	31	Ark
Ellen	1 f	#

D-319

YARBOROUGH, Jno. H. (fmr) 31 m Ala Louisiana 18 f Miss (married within year)

MARRIAGE BOOK TWO

CAROLAN, William B., 32, to Melissa Ann YARBOROGH, 16, 11 Nov. 1857 by A.J. Smith, MG, 2-105

YARBROUGH, Hilliard to Miss Wesley Louisiana Lephard, at house of brid father, 2 Oct. 1859 by J. W. Hatton, JP, 2-193

Copied by:

Mrs. Boyd Echols 403 N. 15th. Street Lamesa, Texas 79331 February, 1968 From:

SEVIER COUNTY, ARKANSAS

UNITED STATES CENSUS

OF

1860 Published by Capitola Glazner and Bobbie J. McLane 1967

GEORGIA LAND. GRANTS

English Crown Grants in St. George Parish, 1755-1775

100 acres in St. George Parish gramted pm 5 June 1771--Grant Book I, Page 354. 100 acres bounded on the southwest by Ogeechee River.

Index to Headright & Bounty Grants of GA, 1756-1909

Above record repeated

above.

F	Above record rep								1001
+ :	Thos Yarborough	11	Book:	DDDDD DDD	Page:	200 224 225	Acres:	50 100 100	Year: 1801 1784 1784
	11			DDD		699		150	1788
				QQQ		700		300	1799
		"		QQQ JJJnJJ	5 03	706		2871	1786
		Washing	ton	000 4 0 0	· ·				1784
				FEF		152		287/2	
-1	for you hough - f	bankles.	-	EEE LLL		116	5	28742	1786
1	La zjackrough -	Manny.		24.5	5	334		2 3/10	1752
-0	11					216		200	1785-
TO		Helkis		HHH					1788
+9	2000		,	PFP	6	05	3	00	
t	ittleter "	Rechmont			30	0.8	13	50	1796
701	11 12	4	2	12/21			- 1	871/2	18:4
+	71		E	EEEE	83	54	20	112	
4		achington			33	5u	10	0	1771
	1 "	t berig	- "	d	00	7			1881
1+ m					731		8	2	
		herty	h	1-B			201		1785
+ 1.				abb	31	C.	200		
1		1.11:		到台台.					
+ The	liam 1 V	helkis							
+ me	Committee								

APPLING COUNTY MARRIAGES (Georgia)

William Yarbrough born 1802 married Elizabeth Handley, Appling Co. He was born Montgomery Co. Ga. died Ward Co., Ga. Marriage Book A 1806-20

William Yarbrough and Hannah King-Feb. 17, 1819 by John K. Scott, J. P. P. 73 Baldwin Co. Marriage Book A

1807 Fergia Rend Lettery by Lucas. Balawen Ce. John Yurborough, 1st Militia Dict, Lat 115 Dich & County H. 1820 Genges Land Lattery (3rd Kallery) Lat H lation Benjamin 2 arborough - Marshali militer Diet -County - Irwin Scontil Baldwin Co. 13 620

Buske Co., Gr. - One of Signers of petition of Parish sy St. George Province of Georgia (later Bushe Co.) 1774 - Clement Zjackrough Georgia Historical Collection of Ga - by White + Burbe Co. citizena signing a character recommendation for dahn Lasseter Lasseter d. P Dec. 1794 - Thomas zjardraugh. - Burbe co Juroras 1790 - 1791 - Thomas Zarbrough. 1805 Georgia Land Lattery proje or Alonk. Country Jerusta Garborough 4 PP Barke Bushe Thereas " (orghong) 1

Bute Co., Da

Bute Co., Ga. maniages from Ga. Gen. May. 47-50 Mary Yachrough to James The Elder Nov. 23, 1850

CHATTONOOGA COUNTY, GA.

1

Marriage Book 1 -- from Jenkins Quarterly

p. 261 Nancy Yarbrough to Henry H. Bruster 23 Jan 1855

MARRIAGES

CLARKE COUNTY, GA.

- + Do Den. Mag. 1965 from Georgia Genealogist Clark Co. Blannage Book A James Yarborough to Eliz. Harris 11-20-1806 Mamesn Xaxbananghxhan Mannyn Zashanyn x 6×6×6×6

William yarbrough + Elizabeth Glouson 31 Dec 1820 Jeremiah Yarborough to Elizabeth Simmons 8-27-1807

11

1805 Georgia Land Katteries Clarke & DA. 1805 Jeorgia Land Katteries Clarke & Dige on themat courts is # BB. Clarke Burwell Zjachrough. Stat # Thomas " 7 William " 9 th 58 65

TOLAND, Hary Porter Sertember 25, 1861 at 2, 1946

usid no

TURNER, Alma V. Hule u/o H. L. Turner August 7, 1978 (72) October 10, 1905

TURNER, Audrey Soptember 26, 1904 July 1, 1907

TURNER, Ester B. Novamber 26, 1903 only date

TUINER, Frances Butler 1878-1961

TURNER, Homer Linwood 1877-1948

TURNER, Howard C. December 13, 1879 December 12, 1923

TURNER, Mary Lynn May 28, 1911 April 14, 1917

TURER, Olivie H. January 14, 1884 no death date w/o Howard C.

V.MDIVIERE no dates

WED:MAN, Judy Mae "dau" April 3, 1958 February 17, 1976

MEENS, Charles H. January 26, 1884 March 17, 1966

WEENS, Clifford 0. member 7, 1888 Mrch 20, 1948

WEENS, Sarah V. August 25, 1887 October 14, 1967 WELCH, George B. H. February 23, 1370 January 5, 1949

he leadther moral

ll Known

WELCH, Nora Jones May 19, 1873 December 18, 1960

WELCH, Orlena September 17, 1894 February 17, 1929

WILSON, Hazel M. July 8, 1917 only date

WILSON, Woodey January 22, 1917 December 8, 1973

WHITMIRE, Albert N. September 17, 1897 June 9,1953

WHITMIRE, Bertha Alene August 31, 1901 only date

WHITHIRE, James C. 1868-1943

WHITMIRE, James C. 1868-1943 .

WHITMIRE, Linda Louise December 23, 1944 March 11, 1971

WHITMIRE, Mamie G. December 6, 1903 March 22, 1925

WHITMIRE, Mary June 30, 1842 October 18, 1935

WilTMIRE, Mary Anna June 27, 1879 "Manie" January 25, 1953

WHITMIRE, Mattie C. 1880-1945

WHITMIRE, R. R. November 5, 1843 (49) August 19, 1903 WHITTIRE, William J. October 20, 1873 December 31, 1954

Clayton & Ha

Combilis

man to the state of the state in

WHITMIRE, William S. September 3, 1902 January 14, 1972

WHITAKER, William C. September 23, 1922 October 3, 1973

YANCEY, Herman C. September 16, 1895 October 5, 1971

YARBROUGH, Carrie E. April 13, 1884 April 10, 1913

YARBROUCH, Charlie R. s/o Mr. & Mrs. X. A. August 8, 1875 January 12, 1901

YARBROUGE, John Gorden December 11, 1877 "father" November 16, 1951

YARBROUGH, Nancy Kather January 14, 1855 "contact" January 8, 1928 (26)

YARBROUGH, Noncy Tidal: March 18, 1879 "nother" January 21, 1969

YARBROUGH, Robert Ferry August 15, 1890 February 2, 1902

YARBROUGH, Xneophen A. December 14,1051 October 23, 1935

Note: one marked caly S. H. T.

Mr. Garrett surveyed this cometery - May 13, 1931 county: Cl

TTE FAMILY

mis camete mi Clark I 1, 1930.

annut, Will 2. "during

John &

:::05, E11 Tirch 5, 1 ::bout: 191

"1075, E11 "muary 4, "ma 5, 19

CIGGS, Emm . 'o John S 2: about 3

1003, Isa c/o John H i: about 1

d: nhout

cinos, J. c/o John 4: about

into, Cha i comber fune 19,

ToD, Jan Suly 8, 1 Sovember COLUMBIA COUNTY DEEDS FROM GA. Gen. Magazine

1971--р. 148

Columbia County Deed Book B p. 148

+ 28, 1793 Littleton Yarbrough and Elizabeth, wife, of of Columbia County and Benjamin Finney of Columbia Co. 100 lb. sterling. . . 300 acres. . . land originally granted to Littleton 29 April 1788. Signed Littleton and Elizabeth Yarborough. Elizabeth relinquished dower 27 Nov. 1793 before Thomas Haynes, J.P.

There made in Partie Co. 2. by Formale

divis to starcas y analy to bring to the in

405

1970 Ga. Gen. Mag. page 160

+ Columbia Co. Deed Book A. p. 138 Rec. 2 July 1792--Power of Attorney dated 29 June 1792 from Littleton Yarborough of Columbia to Joshua Grinage. Signed

+ Littleton Yarborough. Witness Peter Crawford, J.P.

time to the - the there may

GEORGIA COLONIAL RECORDS VOLUME XI 1770-1771

p. 40

St. George's Parish (probably Burke Co) May 1770 Read a petition of Manoah Yarborough setting forth that he had eight months in the province from N. C.; had had no land granted him and was desirous to obtain for cultivation, therefore, praying for one hundred acres on Ogechee at a place called Case's Camp in St. George's Parish about 3 miles below the lower trading path.

(just below it on same page)

Resolved that on condition that the petitioner doth take out a grant for the said land within seven months from this date and that he doth also register the said grant in the Register's Office of said province within six months from date thereof that his Majesty may not be defrauded of his Quit Rents, the prayer of the said petitioner is granted.

Page 406

Governor signed the following grants on June 1771 Manoah Yarborough 100 acres in St. George's Parish (others also listed)

Page 326 April 1771

Read the petition of Manoah Yarbrough. . .had order 100 acres of land in St. George's Parish which had been surveyed and returned and a Fiat for same passed by Attorney General but time had elapsed in which the grant should be taken out. He praying that notwithstanding lapse of time, he might be permitted to take out Majesty's Grant for said land and that the secretary might be ordered to prepare the same.

(just below of same page)

Resolved that on condition only that petitioner doth take out grant for land within 2 motns from this date and also register the grant in the registrars office within six months petition is granted.

Ga. Gen Mag. 1963 page 567 John Houston of Savannah to Harriet Louisa Baillie land in St. George Parish adjacent to Thomas Yarbrough July 29, 1775.

Page 576 Thomas Yarbrough on 1790 Burke Co. grand jury.

P. 586 Thomas Yarbrough 1794 signed character recommendation concerning John Lasseter, J. P. in Burke Co.

P. 632 Thomas Yarbrough witness to sale in St. George Parish.

P. 666 Thomas Yarbrough signed certificate for reputation of Henry Caldwell of Burke Co. 1797.

P. 703 George Baillie of Savannah, Esq. to daughter Jourdaine Cunningham Baillie deed. 1000 acres in St. George Parish adjacent to Thomas Yarbrough Deed Book DD p. 286.

COLUMBIA CO., GA. MARRIAGES

from Georgia Gen. Quarterly 1968 p. 398

Thomas Yarborough and Polly Walton 23, May 1809 Thomas Yarbrough and June Warren 24 Dec. 1809 (I think, I copied it this way but I seem to remember 1814 or near by) Miss Rebecca Yarbrough and John Tinsley 25 Dec. 1817 Jinsey Yarborough to Wilkins Smith 2-19-1793 Nancey Yarborough to Thomas Dozier 12-22-1797 James Yarborough to Nancy Zachary 3-17-1806 - lang. I Worn. I Theray Jackery * Bealle Harborough and Reberca & Halton July 12, 18" (son of Fulleton & Eliz Beal) yrcherough. a daughter of Bealle & Rebocca, Elizabeth Thomas yarborough, mentioned in will of his christher frater I yardersugh. She was mentioned in will of Elipsuch yararange, marker " Rebecca -* William Tarkrough and Catherine Jones Duc 21, 1819 James Zparkrough & Mary & Sturges 12 Feb 1836 - Sie Gen Mag. 1972 1.17. Miss man; Elizabeth Zjarbrough + Richard & Doggelt & 17 Oct 1833 - Sa Den. Mag 1972 P. 75 ann 4 yarberough te Benjamin Walkins 9 oct 1844 - De Den may 1972 P. 350

Crawford Co. Ga.

Marriages - from they were there Val 5-.

Minned B. Yarbrough to Sarah Blackstone 9-19-1826

Sarah Zyarbrough to John Helson 10-5-1928 John Zarbrough to Elizabeth Monk. 9-23-1829

Dougherty Co Ha.

Company & 18th Reg. Gr. Velunter by. Davis tavinukles County left Company left albany, Ga. 4-28-1861 arrived Portamonch, Va 5-6-1861

Effingham Co. St 1805 hand tattery & &H sandset I regarded county John Zjarkowigh 22. 58 Effingham * .

Floyd co., AH

5 740 25 1 2 L 11 to

. " Y. "b." . .

Jeo: i Floyd Sounty I is in enture male - entered into) . this the Forth day of M ner in the Lots 40 % 45 5 Jiv of none) year of our Lord El ateen a adred & forty Sim.t between Jonn Yarbrough

2

of the State and county above named of the one part & Mathan Yarbrough of the same clace of the other part, witnesset that the said Joan Yarbrou 1 for 2 is consideration of the sum of one hundred 2 fifty dollars by the said Nathan Yarbrough to him in hand baid at & before the sealing & delivery of these presents the receipt whereof is hereby acknowledged hath granted bargained sold & conveyed onto the said Jathan Yarbrough his heirs & assims all of the two town lots lying & being in the City of Rome in said State & County known & distinguished in the plan of said city by numbers forty (40) and forty five (45) in the Stowah Division of said ferm or City to have % to told said lots or parcel of land unto the suid dather Yarbroug. his heirs and assigns to ether with all Singular the rights members The apartenances thereof to the said lots in any onner belonsing or in any wise a mertaining thereunto to his own proper use benefit ' beavof forever in fie simple " the said John Yarbrouch for himself his heirs & executors administrators & assigns the said bargained premises not the said Jatian Yarbroust his heirs & assishs will murrant a forever defend the right & title of said lots against the claims of them alves and a minst the claim of all other persons claimin unier t e said John Yarbrout dis heirs or assists ? no other rerson I testimony whereof the suid John Yarbraus, hat. inreanto et ils iand & seal the day & year above written. Minol Jewlei & telivered)

1. the mension of Jesse hundirt

Join Yarbrouch SEAL

Alfred 3. Do tor intery Pub. RAL

Recorded Tirc. 16t. 1743

's. 741 Mose: N. Giddell) to interession of the second second

Dennis Hill Clk State of Heorgia Floyd County This Indenture made i entered the twentit day of Sares one thousa t 's ? Etswa's Divi ion of nome) eight hundred - forty six between Mores M. Siddelle of the State &

county afores if of the one part and Tathan Yarbrouth of the same state . county of Floyt of the other part witnessets that wiereas I the sold page ". Siduell for & in consideration of Three havined dollars to be gaid by the said fathar Yarbrough to grant sail & clivez unta

(ext e "issin")

GALOTING ALLEGEDELOGIE

~

Book T 127 DEED dated Franklin Co. 10 Jan. 1810, rec. 29 Jan. 1811, Irom ... and wife PATSEY of Franklin Co. to CASTELETON LYON of same. In cons. of, \$300,

conveys 120 ac. in Franklin Co., being part of land granted to Joseph Ryan on south side of Middle Fork Broad Riv., adj. Samuel Payne, Jacob White, GROVES YARBROUGH. Wit: Baker Ayers, Sam'l Payne, J.P.

Book RRR 71 SCHEDULE OF PROPERTY dated Franklin Co. 2 Mar. 1812, rec. 16 Mar 1812, signed by ASA AYERS, who declares the following to be the property he was possessed of in May 1810, at which time his wife Elizabeth Ayers eloped from his bed and board without cause, and has not returned: 100 ac. in Franklin Co. on Leatherwood Crk., adj. Nathaniel Williams and GROVES YARBROUGH; also two horses, five head of cattle, 13 head of hogs, two beds and furniture, six chairs, a cotton wheel, a chest, two pots and oven, six plates, four bowls, four basons, two dishes, set of cups and saucers, four mugs, tea kettle, six knives and forks, two dozen tablespoons, axe, hoe, mattock and two plows. Wit: Joel Yowel, J.P.

Book MMM 82 DEED dated Ga. 4 Jan 1814, rec. 1 April 1816, from JACOB HOLLINGSWORTH, JR., and THOMAS HOLLINGSWORTH of Franklin Co. to JOHN HOLLINGSWORTH of aforesaid. In cons. of \$500, conveys 250 ac. in Franklin Co. on south side of Leatherwood Crk., adj. Robert Williams, Jacob White, Jr., GROVES YARBROUGH, Dudley Jones, and a line run by said Williams and Samuel Boling. Signed "Jacob Hollingsworth, Th. Hollingsworth." Wit: Henry Hollingsworth, Timothy Terrell, J.P.

Book MMM 131 DEED dated Oglethorpe Co. Ga. 13 Aug. 1816, rec. 20 Sept. 1816, from ELIZABETH YARBOROUGH (x) of aforesaid to GROVES YARBOROUGH of Franklin Co. In cons. of \$50, conveys 32 ac. in Franklin Co. on Middle Fork Broad Riv., adj. Stephen Chatham, James Martin, being a molety or her part of 287½ ac. granted to JAMES YARBOROUGH, which she bacame entitled to at his death, as one of his legatees. Wit: Jack Lumpkin, Anna R. Lumpkin, Yelerton Thaxton, J.P.

Book HH 55 RELINQUISHMENT dated 9 Dec. 1816, rec. 19 Dec. 1816, from JESSE BOWDEN (x) of Jasper Co. Ga., one of the legatees of JAMES YARBROUGH deceased, to GROVES YARBROUGH administrator of said JAMES YARBROUGH'S estate, In cons. of \$150, relinquishes his part of a tract on Middle Fork Broad Riv. belonging to heirs of said JAMES YARBROUGH, adj. STEPHEN CHATHAM. Wit: Edm's Strange, William W. Kennon, J.I.C.

Book B 35 DEED dated Franklin Co. 12 March 1819, rec. 26 May 1820, from GROVES YARBROUGH to STEPHEN CHATHAM, both of aforesaid. In cons. of \$300, conveys 15 ac. in Franklin Co. on north bank of Middle Fork Broad Riv, being part of land granted to JAMES YARBROUGH. Wit: James Yarbrough, B. Starrett. Sworn to by Benjamin Starret before Jno. E. Carson, J.I.C. 29 Feb. 18

Book B 96,97 DEED dated Franklin Co. 12 March 1819, rec. 15 Jan. 1822, from STEPHEN CHATHAN to GROVES YARBROUGH, both of aforesaid. In cons. of \$300, conveys 30 ac. in Franklin Co. on Middle Broad Riv. adj. Ryan's survey, being part of land granted to Joseph Ryan. Wit. James Yarbrough B'n Starrett. Sworn to by Benjamin Starrett before John E. Carson, J.I.C. 29 Feb. 1820.

Franklin Co., Ga. Deeds

Deed Book B. p. 97

Deed dated Franklin Co. 12 May 1818 recorded 16 Jan. 1822 from Joshua Yarbrough of Oglethorpe County, Georgia to Groves Yarbrough of Franklin County. In consideration of \$50 conveys 32 acres in Franklin County on Middle Fork Broad River adjacent Stephen Chatham and James Martin, being part of 287½ acres granted to James Yarbrough, to which said Joshua, as one of heirs, being entitled at death of James Yarbrough. Witnesses: T. M. Bragg, Stephen Chalham, Sworn to by Chatham before Jno E. Carson, JIC

Book B Page 205

Deed dated F ranklin County Ga. 20 Aug. 1816, recorded 17 May 1824 from George Williamson of Oglethorpe County, Ga., to Henry Hardin of Morgan County, Ga. In consideration of \$500 conveys 143 3/4 acres in Franklin County on Middle Fork Broad River now occupied by Groves Yarbrough being ½ of the land granted to James Yarbrough to which said Williamson became entitled at death of said James Yarbrough to which said Williamson became entitled at death of said James Yarbrough by Williamson's marriage to Susannah Yarbrough, having lawfully purchased and obtained rights from Mary Patrick, John Yarbrough, Anderson Berry and Jeremiah Yarbrough, heirs of said James Yarbrough. Witnesses Wm Lumpkin, Sr. Jack Lumpkin, Yelventon Thaxton, J. P.

Deed Book B P. 35

Franklin County, Ga. 12 Mar. 1819; recorded 26 May 1820 from Groves Yarbrough to Stephen Chatham both of Franklin County. In consideration of \$300 conveys 15 acres in Franklin County on north bank of Middle Fork Broad River. Part of land granted to James Yarbrough. Witnesses: James Yarbrough and B. Starrett

Book O, Page 53

Deed Franklin County, 24 Oct. 1784; recorded 22 May 1802 from James Yarbroth to Adam R. Lester for E50 287¹/₂ acres in Franklin County on Broad River and Payne Creek adjacent Henry Nail signed J

Book R. P. 99

Deed dated 5 Jan. 1807 recorded 30 June 1807

Mary Patrick of Oglethorpe County, Ga., to George Williamson of same. for \$100 . . .95 acres in Franklin County on Broad River and waters of Paine Creek it being her part as legatee of James Yarbrough deceased to a 287½ acre tract granted to said Yarbrough. Witnesses: David Patrick, David McLaughlin, William Campbell, J.P.

Book R. Pages 102-103

26 April 1805 recorded 2 July 1807 from John Yarbrough (X) of Oglethorpe County to George Williamson of same. In consideration of \$100...33 acres in Franklin County being John's part as legetee of James Yarbrough dec'd... 287¹/₂ acre tract granted James Yarbrough lying on Broad River and Pain Creek adjacent Henry Nail.

Franklin County Deeds

Deed Book HH page 55

Relinquishment dated 9 Dec. 1816 recorded 19 Dec. 1816 from Jesse Bowden (X) of Jasper Co., Ga., one of legatees of James Yarbrough, dec'd to Groves Yarbrough, administrator of James Yarbrough's estate for \$150 relinquishes his part of tract on Middle Fork Broad River belonging to heirs of said James Yarbrough.

Deed Book MM pages 63-64 15 April 1813; recorded 27 Mar. 1815. Jeptha Yarberath of Randolph Co., Ga. to Charles Warren of Franklin Co. In consideration of \$300 conveys 100 acres in Franklin County on waters of Hudson River and Little Nails Creek on a conditional line between Yarberath, John Reed and Wm. Ritchie, granted Moses Archer Galcombe, Benjaman Yarbrough, Datson Howell, Joseph Hamilton, J. P.

Deed Book 00 page 62 6 Oct. 1804, recorded 1 Nov. 1804 from Moses Alread to Mary Rice land adjacent Jeptha Yarber.

Deed Book RR pages 19-20 Feb. 5, 1807, recorded 31 Oct. 1807 from Jeptha Yarrough to James Douglas \$150. . .85 acres in Franklin County on L. Nails Creek waters of Hudson River being part of 393 acres granted Moses Allred.

Deed Book PP pages 32, 33 9 April 1804, recorded 24 April 1806

Moses Allred (X) of Franklin County to Jeptha Yarbour of same. . .\$100. . .143 acres Franklin County. . .L. Nails Creek of Hudson River whereon said Yarber now lives on a conditional line between said Jeptha Yarber and his brother Gideon Yarber being part of the land granted to said Allred. Witnesses: John Douglas and Gideon Yarbrough.

Deed Book RR pages 94-95 27 Oct. 1807, recorded 8 Mar. 1809 Anderson Berry of Baldwin County, Georgia to George Williamson of Oglethorpe Co. Georgia. . .\$100 conveys all rights Berry has as legatee of estate of James Yarbrough, dec'd to a 287½ acre tract granted to said Yarbrough.

1808 -- Deed between Wm Patrick and James Martin. . . l'and adjacent lands surveyed in names of Thomas McWue?, James Yarbroth and Moses Spencor.

Note in book: Page 101 is missing in the deed book but the General Index lists James Yarbrough to George Ross (my note: deeds on pages 93-100 are mixed ranging from 1797 to 1807

Deed Book TT pages 43, 44 21 Nov. 1808; recorded 3 Jan. 1812 from John Douglas of Franklin County to Jepthah Yarbrough of same. . .\$350. . . 100 acres in Franklin County. . north side Little Nails Creek adjacent Wm. Ritchie.

FRAMKLIN CO GA.

From Ga. Gen. Mag. 1968 Deed Book RRR p. 94

Oct. 7, 1807. Anderson Berry of Baldwin Co. Ga. to George Williamson of Oglethorpe Co. \$100 287½ acres in Franklin Co. on Broad River adjacent land of Henry Nail. Recites that the tract comprises "allm my part or interest I hold as a legatee of the estate of James Yarbrough, dec'd Witnesses: Jesse Haile and William Barton.

Deed Book R p. 183

Deed dated April 20, 1805, from John Yarbrough of Oglethorpe Co. to George Williamson of Franklin Co. Consideration \$100. Conveying 33 acres on Payne's Creek of Broad River adjoining Henry Nail, it being "my part as a legatee of James Yarbrough, deceased.: Witnesses: William E. Crawford, Rowland Hudson, William Campbell, J.P. Recorded July 2, 1807

Franklin Co. Ga. Deed Book R. p. 176

Deed dated Jan. 5, 1807 from Mary Patrick of Oglethorpe Co., Ga. to George Williamson of Franklin Co. Consideration \$100.00 95 acres, conveyed, lying on Payne's Creek of Broad River adjoining Henry Nail "it being my part as a legatee of James Yarbrough, deceased, in a tract of 187½ acres granted to the said James Yarbrough, the date not shown. Witnesses: David Patrick, David McLaughlin, William Campbell, J. P. Recorded June 30, 1807.

from 1966 Ga. Gen. Mag. p. 1221 Franklin Co. Ga. Deed Book II. p. 173-B

Jan. 6, 1794 James R. Whitney, tax collector of Franklin Co., to Thomas Harwood of Calvert Co. Md. 287¹/₂ acres on Payne Creek in Franklin Co. adjoining Henry Neal and vacant land. The tract was surveyed for James Yarbrough Sept. 17, 1784. Sold for arrears in taxes. Witnesses J. Gorham and W. Walton. Franklin County Deeds

Deed Book MMM page 131

Deed dated Oglethorpe County, Georgia 13 Aug. 1816; recorded 20 Sept. 1816 from Elizabeth Yarbrough (X) of aforesaid to Grove Yarbrough of Franklin County. . .\$50. . .32 acres in Franklin County on Middle Fork Broad River 287¹/₂ acres granted James Yarbrough which she became entitled to at his death as one of his legatees.

Deed Book TTT Pages 137, 138 8 May 1810; recorded 4 Dec. 1813 Jeramiah Yarbrough of Oglethorpe County to George Williamson of same. . .\$100. . . 33 acres in Franklin County. . . Jaramiah's share of James Yarbrough, dec'd estate (some omitted) Warranted only against claims of Jaramiah Yarbrough, his heirs, etc. Signed Jarimiah Yarbrough (X) R

FRANKLIN COUNTY GEORGIA

FROM Jenkins Quarterly Katherine Yarbrough to Asa Bellany Dec. 27, 1832 Nancy Yarbrough to James Chatham Dec. 25, 1829 Elizabeth Yarbrough to James Gillipsie Dec. 26, 1826 Jasper Yarbrough to Clarissa Adams 30 Nov. 1851

Frankien C., 374

1821 Kana Rattery & SH militia Div. Kand tet section county Araves Gurhrough (Utron): 202 2 Henry Henry a the set of the set

County Franklin Jeptha 26 88 11

WILL OF GROVES YARBROUGH

State of Georgia) November the 13th 1857 Franklin County) In the name of God, Amen, I Groves Yarbrough of the state and county aforesaid being weak in body, but of strong and disposing mind and memory do will and bequeath as follows.

- 1st. It is my will that my Soul and Body return to God who gave it.
- 2nd. It is my will that out of my property all my just debts be paid.
- 3rd It is my will that after my debts are paid, my beloved wife Martha Yarbrough have all my property to dispose of as she chooses.
- 4th I hereby appoint James L. Gillispie my Executor to carry out the provisions of this my will.--In witness whereof I have hereunto set my hand and seal the day and date above written.

Signed, Sealed in Groves X Yarbrough (seal) mark

- /s/ Milton W. Gillispie
- /s/ James M. Carson

· Georgia) Franklin County) Court of Ordinary December Term 1857, Personally appeared in Open

Court, this day James L. Gillispie Executor of the last will and testament of Groves Yarbrough late of said county Deceased, And produced before the Court, the last will and testament of Said Groves Yarbrough Deceased, and two of the witnesses of Said Will, to wit, James M. Carson and Milton W. Gillispie, which witnesses being duly sworn, depose and say, that they saw Groves Yarbrough, the testator, sign, seal, declare ar

11848-65 Franklin Co., Georgia Will Book, pp.141-43.

ublish the instrument now presented as his last will and tes-:amat, freely, voluntarily, and of his own accord, without any to lsion or Influence whatever, that at the time of the Exetution of the said will, said testator was of sound and disiosing mind and memory; that deponents signed said will as vitnesses in the presence of the Testator, and at his special instance and request and in the presence of each other, And saw Javid H. Payne the other subscribing witness to said will do so likewise.

Sworn to & subscribed in Jpen Court this 7th day of December 1857 's/ John G. York Ordinary

/s/ James M. Carson /s/ Milton W. Gillispie

I James L. Gillispie, do solemnly swear that this writing contains the true last will and Testament of the within named Groves Yarbrough Deceased, so far as I know or believe; and that I will well and truly execute the same, by paying first the lebts and then the Legacies contained in the said will, as fa. as his goods and chattels will thereunto extend and the law charge me; And that I will make a true and perfect Inventory of all such goods and chattels, so help me God:

Sworn to & subscribed in Open Court, this 7th day of December 1857.

/s/ James L. Gillispie

/s/ John G. York Ordinary

GREENE COUNTY, ALL.

from Ala Records Vol 208 Sept. 1962 by Catherine Paul Jones and Pauline Jones Temperance Yarbrough to Charles H. Putman 4 Feb. 1834

Book B p. 73 William C. Yarbrough and Miss Pattie A. Hatfield 5 June 1834 by William R. Henton

from Georgia Gen. Magazine

John Wesley b. 1812 married Amanda Lane in 1836. She was born about 1816. Married Green Co. Ga. by Rev. Samuel Lan.

Friene Co. Jay Fiel 1789 James Zachrough.

RWS - Hall County, Ga. - John Yarborough -- page 2

John and Elizabeth Edwards Yarborough were parents of eight children. Some the children married and reared their families in Hall County. Some moved elsewhere in Georgia and one son went to California.

The art of the the second wat

CHILDREN of JOHN and ELIZABETH EDWARDS YARBOROUGH:

 Ann Yarborough, born Mar. 30, 1806, S.C., and died April 16, 1875, Hall County, Ga. Ann was married in Hall County on Aug. 10, 1824. Jessie Jay either died or the couple were divorced. Ann Jay was married again in Hall County on Mar. 1, 1828 to Burrwell (Burwell) G. Rives. He was born June 20, 1807, and died 1888. Ann and The Rev. Burwell G. Rives are both buried in the Yellow Creek Baptist Church Cemetery near Murrayville, Ga.

Burwell G. Rives was a brother to the famous Baptist preacher, "Uncle" Jackie Rives of Hall County. Both men are named as sons and executors of the will of Thomas Rieves, Sr., dated May 13, 1838, and recorded in Lumpkin County, Ga. Thomas also named a granddaughter, Angeline Edwards, daughter of Elijah and Susannah Edwards.

Children of The Rev. Burwell G. and Ann Yarborough Rives:

- A. John Francis Marion Rives. He was married to Elizabeth Castleberry. He joined the gold rush in 1849 to California and then returned to enlist in the Confederate Army. He died Feb. 7, 1887. Children of J.F.M. and Elizabeth Rives were: Thursie C., Susie, Amanda, Reuben P., Julia, Janie, and Thomas.
- C. Thomas Rives was known as "Shot-Mouth" due to a wound received in the War between the States. He was married first to Carrie Boone. Their children were: Burwell, Annie, Robert, John, Reuben, Elizabeth, and Edward Lee. One son, Webster, was born of the second marriage to Isabella McManus.
- 2. Nancy Yarborough, born Sept., 1808, S.C., and died Jan. 7, 1888, Marietta, Ga. She was married to William Owens. Nancy's headstone in the Citizens Cemetery, Marietta, is inscribed: "Nancy Yarbrough, wife of William Owen, 1808-1876." Buried in the same plot with Nancy are probably her son and daughter-in-law:

"George S. Owen, born Jan. 28, 1849, died May 5, 1925; Sallie R. Owen, wife of George S. Owen, died June 22, 1899."

A William Owen who could be Nancy's husband is buried in the New Hope Methodist Cemetery, Forsyth County, Ga. He died May 17, 1890 at the age of 78 years.

 Sarah Yarborough, born S.C., was married in Hall County on Oct. 25, 1832, to 'Jordan Griffis. (There was a widow, Nancy Griffice, with a family enumerated in the 1830 census of Hall County.

"4. Mary "Polly" Yarborough, born May, 1811, was married to William Craw-

- Hall County, Ga. - John Yarborough -- page 3

ford Hancock. William C. Hancock, son of William, Sr., was born Aug. 17, 1811, and died July 4, 1877. He left a will recorded in Hall County. Mary "Polly" Yarborough Hancock died April 6, 1897. She and William C. are both buried in the old Concord Presbyterian Church Cemetery, Hall County, Ga. The couple left numerous descendants in Hall and Jackson Counties, Ga. Their children were: William Richardson Hancock, John A. Hancock, William Crawford Hancock, Jr., Samuel Hancock, Burrel W. Hancock, and Sarah Elizabeth Hancock who was married to James Madison Watson.

- 5. John Wesley Yarborough, born May 20, 1813, and died December 16, 1879. He was married to Amanda Lane on December 1, 1836.
- 6. Milly Edwards Yarborough, daughter of John and Elizabeth, was born March 14, 1815. She was married in Hall County, September 13, 1832, to Basil (Bassel, Bazel, Bazzel) Lowrey. Emily "Milly" and her husband are both in Cobb County, Ga., Citizens Cemetery, Marietta.

Rev. Bazzel Lowery, born Jan. 12, 1812, Franklin County, Ga. died Atlanta, Ga. April 13, 1894.

Emily Yarbrough, wife of Rev. Basil Lowrey, born March 14, 1815, died December 3, 1905.

Buried also in the family plot are the graves with the following inscribed headstones:

Sarah Carolina, wife of J. W. Biggerstaff and daughter of Rev. B. and Emily Lowrey, born Oct. 31, 1835, died Dec. 3, 1861. Rev. John M. Lowrey born Jan. 23, 1842 died Dec. 18, 1898 Mary E., daughter of Basil and Emily Lowrey, born Jan. 20, 1851, died March 15, 1912

Children of Rev. Bazel and Emily "Milly" Yarborough Lowrey were: Asbury (died young); Caroline married J. W. Biggerstaff; James Fletcher; John McPherson Lowry (a Methodist Minister); Martha, married Charles Shepard; Joseph Tarpley; Elizabeth, married Benjamin'Van Dyke; George Pierce; Mary; Emily Cordelia, married Thomas Veal.

- 7. William Yarborough, son of John and Elfzabeth, went to California and never heard from.
- 8. Elizabeth Yarborough, daughter of John and Elizabeth, according to some records, was married to Welsey Mayne in Habersham County, Ga. One Elizabeth Yarborough was married in Hall County on December 30, 1832, to Charles J. Lowry. This could be the daughter who would be married to the brother of her sister Emily "Milly" Yarborough.

YARBROUGH - YARBOROUGH (English) One who came from Yarborough or Yarburgh (earth fortification), in Lincolnshire. The name has also been spelled as Yerburgh and Yarboro.

Yarborough or Yarburgh is the name of a parish in the union of Louth Co., Lincoln; also a hamlet in the parish of Croxton, co. Lincoln

And a second and a second second second and second and a second second second second second second second second

REVOLUTIONARY SOLDIERS OF HALL COUNTY, GEORGIA

· by

Sybil McRay, Gainesville, Georgia

It is practically established through family records, courthouse records and tradition that many veterans of the American Revolution settled in Hall County, Georgia, after the war. It is believed that many of these veterans died in Hall County and are buried here in unmarked graves. A few graves of these "freedom fighters" have been marked by the Daughters of the American Revolution; however, the majority of the graves are unlocated and unmarked.

One such veteran's grave may now be located. Some family records on the Yarboroughs, compiled years ago, state that JOHN YARBOROUGH, a veteran of the Revolutionary War, moved with his family to Hall County, Georgia, prior to 1820. (Hall County was created in 1818). The records also stated that John was buried in the Hopewell Baptist Church Cemetery which is located near Candler.

When transcribing Hall County tombstone inscription a few years ago I found a crude headstone marker with only the name of John Yarborough transcribed thereon - no dates and other information. This marker was located in the Hopewell Methodist Church Cemetery, just off hgwy #60 (Dahlonega hgwy) near Murrayville, Hall County. This is believed to be the grave of the RWB John Yarborough. It is known that this family lived in the vicinity of Murrayville.

John Yarborough, according to family records, died in December, (1926. He was married to Elizabeth Edwards, probably in South Carolina. Elizabeth was the daughter of William and Milly Smith Edwards. She was born January 4, 1786, South Carolina, and died Jan. 27, 1873 in Marietta, Ga. After John's death Elizabeth evidently moved away with some of her children.

Some records were found in the Georgia States/Archives on the family of Elizabeth Edwards Yarborough:

William Edwards, father of Elizabeth, was born June 22, 1760. He was the son of Edward Edwards and was married to Mildred "Milly" Smith, daughter of William Smith. Mildred Smith was born Oct. 13, 1764, Virginia, and died June 6, 1839, Spartanburg, South Carolina. The Smith family moved from Virginia to South Carolina when "Milly" was quite small.

CHILDREN OF WILLIAM and "MILLY" SMITH EDWARDS:

1. Elizabeth Edwards, born Aug. 4, 1786, Spartanburg, S.C., died Jan. 27, 1873, Marietta, Ga. She married John Yarborough.

- 2. Nancy Edwards, born Jan. 9, 1788, married Miles Rainwater in S. C.
- 3. Enoch Edwards, born Nov. 22, 179 .
- 4. William Edwards, born Feb. 12, 1793, died June 19, 1891.
- 5. Isaac Edwards, born Jan. 5, 1798, died Oct. 7, 1830.
- 6. Newman Edwards, born Jan. 5, 1801, died Aug. 23, 1863, married Ruth Vice.

7. Georgia Edwards, born Feb. 13, 1804.

37

HANCOCK COUNTY GEORGIA

From Ga. Gen. Mag. p. 223 Hancock Co. Ga. Records

Richard Fretwell, admr. of estate of Burwell Yarbrough, dec'd and Jesse Grigg, security, bond for \$200 dated 26 Mar. 1803. well as members of state legislatures. In every war of our country's history, her family has contributed soldiers, a number of them having given their lives in these emergencies.

Mrs. Dickens is a member of the John Hancock Chapter of the D.A.R., Sparta U.D.C., as well as having been at one time President of the local MacDowell Music Club, and served on the Executive Board of the State Federation of Music Clubs.

She is eligible through some of the above lines, to Colonial Dames, Daughters of 1812, Huguenot Society, Scotch Orders and the Order of the Palatines. Her husband, George Foster Dickens, is a native of Hancock County, and served in the S.A.T.C. at Georgia Tech and at Plattsburg, N.Y., during the World War. He is a member of the American Legion, Sparta Post.

> Dorothy Warren Dickens (Mrs. George Foster Dickens)

YARBROUGH

John Yarbrough and his wife, Susan, were very much beloved and honored by their friends and by the citizens of Warren County where they lived and reared their family of eight children, on the farm.

Their son, Wiley Marion Yarbrough, was born in Warten County, Georgia, August 19, 1842, and this was his home until after the close of the War Between the States, when he moved to Hancock County. He served with conspicuous courage in the 48th Regiment Georgia Volunteers throughout the war, and for bravery on the battlefield at Sharpsburg, was offered promotion by brevet which he declined. He was severely wounded in the mine explosion at Petersburg in 1864, losing a leg which terminated his military service.

Almost at once after coming to Sparta he was elected Tax Receiver, a position held by him with rare intervals until his death. In his very early manhood he joined the church and made that profession of the Christian's faith of which he was a shining ornament to the day of his death. In his modesty and retirement he asked nothing but the privilege of acquitting himself like a man as he stood for duty and righteousness all his days in the church and in the world. With him religion meant fidelity to God and man, and none are found to question that his life was the attainment of that goal.

Wiley Yarbrough married Sarah Elizabeth Williams on December 13, 1877, in Sparta, Ga. She was the daughter of Elijah and Martha Jane Williams of Macon County, and the granddaughter of Dr. Charles F. and Amelia Holt Patillo of Houston County, and niece of Rev. George H. Patillo, a beloved Methodist minister.

So she was descended, on her mother's side, from the Patillo family, a very ancient clan of near Dundee, Scotland. The name was originally "Patulloch" and means in Scottish "The foot of the lake." Two brothers came to this country in 1740. It is said that all who bear the name of Patillo are akin.

Wiley Yarbrough and his wife made their home and reared their family in Sparta. Their children: Mattilu, Susan, William Franklin, Mary (who died in infancy) and John Wesley.

Mattilu Yarbrough married Arthur Lester Reynolds of Mayfield, Ga. Their children: Jessie Wylene, Arthur Lester Reynolds Jr. and Marion.

- Jessie Wylene married Thomas Wharton Meigan. One son, Thomas Wharton Meigan, Jr., born July 15, 1936.
- Arthur Lester Reynolds, Jr., born January 23, 1908. Married (1) Marcia Marie Roth. (2) Frances Anderson, born October 27, 1912. They had two children: Arthur Lester Reynolds, third, born July 22, 1935, and Carolyn Roth Reynolds, born July 22, 1940.
- Marion Reynolds, born November 11, 1911, married Cyril D. Stapleton. They had two children: Cyril D. Stapleton, Jr., born Sept. 24, 1934, and Susan Yarbrough Stapleton, born June 6, 1938. Mattilu Yarbrough (Mrs. Arthur Reynolds) was born March 22, 1879, and died August 9, 1952.

John Wesley Yarbrough married Helen Toy of Atlanta, Ga. Their children were:

1. John Wesley Yarbrough, Jr., married Ruth _____, had a daughter and a son.

- 2. Dorothy Yarbrough and (Twins
- 3. Elizabeth (Betty) Yarbrough (Twins
- 4. Margaret Yarbrough.

Wiley Marion Yarbrough died in Sparta, Ga., June 13, 1909. His wife died in Mayfield, Ga., February 22, 1924. They were laid to rest in the Sparta cemetery.

148.

e

1805 Georgie Jana Lattery Let # Suge or Klink. County B. Hancock. James Zarborongh 40 B y 15:41 James " 89 John " 11 BB 42 Lucy " 211 BB 33 James &.

1807 Georgin Land Lattery by Lucas. Jus. yarkerough, Jr. - Theeks militen, Lat 185 Dest. 13. County B.



Marriages

HANCOCK CO., GEORGIA

Isaac Yarbrough and Jane McDantel--Feb. 14, 1822

Hancock Co. Deeds from Ga Gen. mag. 47-50 1828 that youtrough to Samuel Phyler Eroc Wares, John Youbrough of Greene Co. Ga. to daughter Rebekah muse one negro woman, girl & kay Mar. 10, 1794

Denry Co., Ga. Henry co. Ga Deeds from Ga Den. Mag. 47-50 1828 hetween Um. Yarbrough and Thomas Yarbrough \$ 300 . 161 acres Henry County - original grant to William Yarburgh 10 Oct 1822, 1828 Thomas yarkrough to Samuel Phyler # 200

le l'acres.

1970 the pen may . glenny Co; Dr Deed Back A P. 62. Feb 26, 18 23 Deed made in Bris Co., Su by Burnell thing Bith Co. to Thomas Yarhungh & Henry Co. 395 Let # det 92 g 11th Oust y Hury E, Het: Rolet Show , James Mrs. Donald , John Trendwelle, Het: Rolet Show , James Mrs. Donald , John Trendwelle.

HEVER COINTY, GRORGLA

FROM Ga. Gen. Mag. 1972 p. 217 -- taken from Henry Co. Ga. Records

Henry Co. Ga. Records p. 353--Deed headed Jackson Co. (no date) between Isaac

Betz of aforesaid Co. and James Yarbrough of Henry County. \$100. . Lot 92 in 11th dist of Henry Co. containing 202 acres.. Signed Isaac(X) Betts Witnessed by George Pentocost and Thomas (X) Yarbrough. Recorded Oct. 11, 1823.

p. 386 Deed headed Henry Co. 13 Oct. 1823 between James A Crombie and Joseph Yarbrough \$500 Lot 101 202% acres 6th Dist. Henry Co. Witnesses: James Fletcher, Mathew Walldroop, Samuel Henderson

Henry Co. Ga. Records Deed Book A.

Thomas Yarbrough and Martha Yarbrough witnessed deed for Fzekiel Claud of Putnam Co. Ga to Wm. Hardin of Henry Co. Dec. 14, 1922.

Henry Co. Deed Book A.

Levis Yarbrough witness to Pover of Attorney executed in Pulaski Co. Ga. by Alexander Bannester to Nathan Parris both of Pulaski Co., empowering the latter to sell lot #105 of 11th Dist. Henry Co. Witness: Levis Yarbrough, J. I. C. Oct. 19, 1822.

JACKSON COUNTY, GEORGIA

Book A, B, and C.

p. 143	Milly Yarbrough to Joel Culpepper	25 Dec. 1823
184	Jonathen Yarbrough to Delia Abner	27 Dec. 1830
431	Caroline F. Yarbrough to Gilbert E.	Williamson 20 April 1859

1820 Desigia Land Latting 13rd Kattery) Brontie ambroaz Zarbrough Dickeon milita Dir - 78 11 Ania

MADISON COUNTY, GA. MARRIAGES

Book 1812-1843

p. 100 Wm Yerby and Sarah H. Ware married 4 Sept 1834 by Elisha Ware, J.P. recorded 18 Sept. 1834

Book 1843-1917 p. 222

Calo Yerby to Sarina Ware 30 Jan. 1869 by H. S. Sanders, J. P. Recorded 4 Jan. 1870

JEFFERSON COUNTY GEORGIA MARRIAGES

Joseph Yarborough to Jane Baily 7-28-1806

1820 Georgia Land Lattery Grantie: Jefferson Country Joseph Zyarkerough (Lumps militie Div.) - Jet # 28% Sec. 6 County appling

JASPER COUNTY, GA

from 1966 Ga. Gen. Mag p. 1322

Deaths from "The Southern Recorder of Milledgeville, Georgia

July 17, 1838 at his residence in Jasper County on the 13th ult., Mr. Silas Yarbrough in his 29th year. He joined the Methodist Church in 1834 on the Cedar Creek Ciruit. Widow and 2 children survive. He was reared in Franklin Co. where his parents still live.

1820 Deergia Land Tellery & Fuces.

Jeptha Zjarkrough - Evens militic Diet - Let # 2 sation 3 Eppling Jesich " - Kennedyp " 203 11 Driven

MONROE COUTY, GEORGIA

Marriage Book 1822-36--from Jenkins Quarterly

p. 43 William Yarbrough to Sarah Yarbrough 2 Jan. 1825
p. 148 Wyatt Yarbrough to Cynthia Parnell 25 Mar. 1830
p. 205 Wyatt Yarbrough to Doris Campbell 30 July 1830

Montgomery Co., Learge 1805 Deorgia Land Fatting Thellion Zuckrough 66 Fing a blood Country monlgaming 18 6

1765

Henry Yarbrough buys land from John Hampton. (Pauline Gray has this)

1768*

20 Oct. Thomas Yarborough will, Nottoway Parish, Amelia Co. Va. Pro 23 Mar 1769; Names James Yarborough-no relationship given; sons: Jordan & Archibald; daus: Hannah, Mary, Jane, & Catherine; Wife, Hannah; Exr. Robert Munford. Mits: Oliver Jeter, John Robertson, Dickerson Jennings, William Jennings. Son Jordan given 400 acres land on Whetstone Creek whereon James Yarbrough now lives; Son Jordan given 200 acres of land of lower part of tract whereon Thomas now lives adj. the lines of Henry Robertson & Giles Nance. Names Grandson Thomas Yarbrough. WB 2X, p 271

1769

5 Nov. Samuel Yarborough Will; Orange Co, NC, Pro Apr 1770. Names wife, Sarah; son William who is left land in Amelia Co. Va "whereon his grandfather lived lying between Cold & Nottoway"; Samuel likewise left land on the Tarr River adj. Robert Fumpas in NC. Will names wife, Sarah. Daus: Elizabeth, Sarah & Lewcey Yarborough, all under 18 years of age; sons: Samuel & John both under 21 years of age; Exrs: wife Sarah, William Yarborough & John Bumpass. Wits: Abraham Womack, Jr., Isaac Johnston & James Evans. Orange Co, NC Will Book A, p 107.

1769

Henry Yarbrough sells land to Major Erumfield (Pauline Gray has this) An Kack

1770 7

3 Jan. Jordan Yarborough will. Pro 5 Oct 1770. Names sisters: Janny & Catherine Yarbrough; Brother Archibald. Sister Catherine left 200 acres of land "I am now setling" Joseph Quinn (I believe this to be <u>Winn</u>) left 100 acres of land. Bro Archibald left rest of lands. Exr Marston Green & Brother. Wits: Mary Quinn (Winn), John Philips, Hannah Yarbrough. Will Pook 2X, p 332

NOTES: Will does not mention a son Thomas - grandson Thomas mentioned in 1769 Thomas Y will the son of Archibald? In the old records the OUinn name -- the word Mill looks like Quill . I believe that Quinn is actually a W. Sister Mary is not named in will. Possible that she was wife of Joseph who was left land.

Alerry yadwagt of County of Buckenghin I. 27 700. 1769 major Bramfuld of Co. J amelia for 40 los a tract of land containing 100 acres more at les Situated and heing in county of amelin lying on branches of Sandy Creek - 2bm farley line to head of Spring Granch -- along Lowels line down said burnch to Sandy Crack thence along theto line up leady creek to foster line there along Helta line up Sandy Creek to Festers line to Janett Jahnsons line to Ferleys line beck Any This yarbrough to beginning.

witnesses Access Recions General Johnson Peter Farley recorded Mar 1770

1771. 55 An indenture of Fearment theleven Thalin Gerdaugh and head his wefe of one part & George Walton of the other 287eh pats + a meno + Receipt therean endorsed were proved F.155 hy oath of Jennings Fawlike and John Raderbern two of the witnesses there to 6. 171 Alpon Retition of Many Chambers Ext of Hugh Chambers decid against architeld Ejardrowk for \$2/6° lue ty netter the Dog. acknowlegeth the plt. demant to be just sheafne de se conserved by the court that The Alt second agained the deft. lite said 3 2/6"

(AMELIA COUNTY, VIRGINIA)

1770 9 Apr. Richard Beasley Will, Nottoway Parish, Amelia Co. VA, pro 20 Sep 1771. Left only one son, Ambrose, called "Pitts". Wife of Richard Beasley was Nancy Ambrose. Will named children of Ambrose as Richard Beasley, Jr., Wm Eeasley & Ann Beasley. Son Ambrose was Exr. WB 2, p 7

> Ambrose m. Sarah Ryland. Their daughter Nancy m. Archibald Yarborough, son of Thomas & Eannah (Jordan) Yarborough. See line in THE RUCKER FAMILY GENEALOGY, Wood, Richmond, VA, 1932, page 519.

1770

25 Jul. Charles Lewis & wife Elizabeth of Amelia to Stith Bolling of Prince George Co; 2004 a on Yarborough's Run. Bk 13, p 31

1770* 24 Oct. William & Sarah Yarbrough of Province of NC, Co of Orange sell to George Walton of Amelia Co., VA; 572 acres in Amelia Co, both sides Mallory's Creek; John Fowlkes corner; Joseph Fowlkes line; Samuel Thompson line; William Yarbrough line; Abraham Forrest line: Edward Robertson line; George Fotters (?) Corner. DB 11, p 268. Reg. 28 Feb 1771

1770 23 Nov. Archibald Yarbrough & wife Anne, of Amelia Co to William Jennings of Amelia Co; 400 acres adj. Henry Yarbrough. DB 12, p 166.

 1773 10 Nov. Wm Jennings, Jun. and wife Agnes of Amelia Co. to Robt Jennings of Hanover Co. 250 acres beginning at corner of Archelaus Yarbrough's. ..part of land Jennings purchased of Henry Yarbrough.
 1774 Jennings Fowlkes to John Fowlkes, land on Mallory's Creek, DB 12 part of land boucht by George Walton of William Yarboro. p. 170 Bk 13, p 9. Date?

1774 (date?) "This Jackson's Road comes into Church Road at Nottaway Road from Yarbrow's to Woody Creek, Crossing Irby's Road." Order Pook 1, P

1774 25 Oct. William Jennings, Jun. and wife, Agnes of Nottoway Parish Amelia Co. to Oliver Jeter of same, 16 acres in fork of Nottoway, being part of 400 acres Jennings received from Archibald Yarbrough by deed 23 Nov. 1773. Witness: Archibald Yarbrough, Dickerson Jennings, Joel Handley. D. Bk *13, page 67. 1773 Archibald Yarbrough to William Jennings. Deed. DB 12, p. 166

1773 10 Nov. William Jennings, Jun. and wife Agnes of Amelia Co. to Robert Jennings of Hanover Co., 250 acres beginning at corner of Archelaus Yarbroughs' (Archibald Yarbrough?) ... part of land Jennings purchased of Henry Yarbrough. DB 12, p. 170.

1773 Wm. Jennings, Jr., and wife Agnes of Nottoway Parish, Amelia Co. to Oliver Jeter of same place, 25 Oct. 1774, 16 acres in fork of Nottoway, being part of 400 acres granted to said Jennings by Archibald Yarbrough by deed

1774? Belcher vs Yarbrough. OB 12, p. 234

1774 Jennings Fowlkes to John Fowlkes, land on Mallory's Creek, part of land bought by George Walton of William Yarboro. DB 13, p. 9.

1774 (?) Spain/Speer vs Yarbrough proved and judgment and cost. OB 13, p. 234.

1774* 17 Mar. William Yarbrough of the Province of North Carolina to Alexander Gray of same province; 130 pounds; 224 acres in Amelia Co., VA; lying & being in said county on the south side Little Nottoway & bounded by cold water & lines of Oliver Jeter or Dickerson Jennings, Jennings Fowlkes & John Fowlkes; Wits: John Winn; John Beesley, Dickerson Jennings, Oliver Jeter, Joseph Gray. Recorded Amelia Co 27 Oct 1774. DE 13, P 75

1783

16 Jun. Marriage bond for John Haines & Frances Yarborough.

Jane Yarborough marries Richard Beasley. Jane Yarborough was daughter of Archibald & Mancy (Beasley) Yarborough. Richard Beasley was the son of William Beasley & Ann Jennings.

1792

The road crossing Lazaretta Creek just below Royall's & Jeter's Mill Seat (Dyson's) shown to have been called Yarborough's Road. Nottaway Deed Book 1, p 275.

AMELIA COUNTY, VIRGINIA

Reel 55--Tithables 1736-1771 unpaged.

1740 Tithables below Deep Creek

Yarborough, William, Sam'l Yarborough, Peter, Judy (4 tithables)

Yarborough, Henry, Charles (2 tithables)

1741 Tith List below Deep Creek

William Yarbrough, James Yarbrough, Peter, Judah (4) Henry Yarbrough, Peter (2)

1742 List below Flatte and Nibbs Creek taken by Edward Booker

William Yarborough, Sam'l Yarborough, Snoah?, Peter (4)

1744, 10 June, Tithables below Deep Creek and above the Cellar?

William Yarbrough, SR., Samuel Yarbrough, William Yarbrough, Jr., Peter and Judah (5) Thomas Yarbrough, Senr., John Yarbrough, Charles (3) Thomas Yarbrough, Junr., Peter (2) Henry Yarbrough, Jack (2)

1746, 10 June taken by Charles Irby below Deep Creek and above Celler

Joshua Yarbrough, Henry Crittenton, Joe, Rob Tony, Harry, Sam, Nell, Isaac, and Jeamy (12 Note: I must have left out a couple I only count 10. Pauline.

Thomas Yarbrough, Jun¹, Peter (2) Thomas Yarbrough, Sr., John Yarbrough, Charles (3) Henry Yarbrough, Jack (2) William Yarbrough, Ezekiah Yarbrough, Peter, Judah (4)

1747 June, Below Deep Fork and above Celler (or Cellen?) Charles Irby List. Yarbrough, Thomas, Sen^r, John Yarbrough, Zackary Yarbrough, Charles (4) Yarbrough, William, Sen^r, Hezekiah Yarbrorough, Peter, Judah (4) Yarbrough, William, Jun^r, (1) Yarbrough, Samuel (1) Yarbrough, Henry, Jack (2) Yarbrough, Joshua (1) Note: Wonder what happened to all the others. Yarbrough, Thom[°], Peter, Patt (3)

1748 List below Flatt and Nibbs Creek Note: Only numbers given on these. Yarborough, Sam (4) In another place of same list I think. Thos Yarbrough, Sr. (No number given)

Henry Yarbrough (2) Tho Yarbrough (3) William Yarbrough, Sr. (3) Sam'l Yarbrough (1) Loose Court papers of Amelia Co., VA 1732 - 1750's

Yarbrough vs Yarbrough 26 July 1747

George the Second by the grace of God of Great Britain France and Ireland King Defender of the Faith &c To the Sheriff of Amelia County Greeting We Command you that you take Thomas Yarbrough Jur and him in your custody safely keep so that you have his body before our justices of Amelia County at the Courthouse of the said county on the third friday in August next to answer Joshua Yarbrough on a plea of trespass upon the case damage fifty pounds current money and have then there this writ. Witness Samuel Cobbs Clk of our said court at the courthouse the seventeenth day of July in the xxi year of our reign.

s/Samuel Cobbs

Yarbrough vs Yarbrough 1747 August (Extremely hard to read)

Joshua Yarbrough complains agt Thomas Yarborough in custody of a plea that he indebted to him the sum of and refuseth paiment wherefore the said plt brings suit. Loose Court papers of Amelia Co., VA 1732-1750's.

(This document not dated, edges frayed, hard to read)

To the Worshipfull Court of Amelia

The Humble petion of us the Subscribes

Showeth

That your petioners has been informed an order for a road from Bush River to Cross Flatt Creek below Capt Watsons Mill so unto the Warwick Road below Tunstalls which is abought seven miels and onley us four to clear it your petitioners conceives it can not be of any use to Foster or anybody else at presant because Foster lives below Flatt Creek and must cross it twice and may get into Capt Watson's Roleing Road from his Road .. in a mile and so into the now ridge Road without crossing Flatt Creekc at all only a branch of it. Your petitioners therefore prays that the order granted to Foster may be reversed and no road granted there till there is more people to worke on it and will be found to be of more use then than at presant.

Signed: Richard Beazley John Robarts John (Vance?) Joshua Yarbrough.

Karen's note: The handwriting of the petition and Richard Beazley's signature are the same, indicating he probably wrote the petition. The signatures on the old document are the original handwriting and are all clear except the one of John V.....

Spelling is as shown in the document.

1748 continued: List below Deep Creek

Samuel Yarbrough William Yarbrough, William Yarbrough, Jun^r, Richard Yarbrough, Ezekiah Yarbrough, Peter (5) Thomas Yarbrough, Jun^r, Joe, Will, Moll, Betty, Poll, Peter (7)

2

1749, June Tithables VERY IMPORTANT TO YOU!!!!!

Thomas Yarbrough, John Yarbrough, Zachariah Yarbrough, Charles (4) Henry Yarbrough, Jack (2) Ellener Yarbrough list, Ezekiah, Moses (2) Samuel Yarbrough (1) William Watson, Jos. Yarbrough, Will M. Davis, Isaac, Th?? (couldn't make out), Tom

Juda, Tony, Harry, Mary, Phillis, Sue, Nell, Dinah. (17) Note: Again I am short. I can hardly believe I left off some on both. The Jos. Yarbrough must be Joshua but why is he listed with William Watson. Of course Henry Crittenton was listed with him in 1746 which also puzzled me. In 1750 William Watson is listed with the same William Davis, also Isham Womack and a group of other given names without surnames which I assume are slaves. Joshua is not listed this time nor is he found again.

1750 Lower end of Nottoway Parish by Chas. Irby

Ellener Yarbrough List, Hezekiah Yarbrough, Moses Yarbrough (2) (Being a woman Ellener evidently doesn't pay tithes on herself)

Thomas Yarbrough, Jun, Patt (2) Samuel Yarbrough (1)

1751 Tithable list

Thomas Yarbrough, Jun., Patt, Juda (3) Ellener Yarbrough List, Ezekiah Yarbrough, Moses Yarbrough (2) Samuel Yarbrough (1)

1752 Capt Tho^S Tabber's Poles Tho^S Yarbrough, Jr. 187 Henry Yarbrough 188 Note: I couldn't figure out what these numbers represented.

1752 Nottoway Parish

Yarbrough, Samuel (1) Yarbrough, Ezekiah, Moses (2) Note: Ellener is not listed here or again. Yarbrough, Henry, Jack (2) Yarbrough, Thomas, Jun., Pat, Juda Yarbrough, Thom^S, Sen^I (1) Yarbrough, John (1) Note: John is evidently out on his own now and I don't know what happened to Zachariah. He is not found again in the records.

1753 Tithe List Yarbrough, Thos⁵, Patt Juda (3) Yarbrough, Henry, Jack (2) Yarbrough, Moses, Ez Yarbrough (2) Yarbrough, Samuel (1)

1754 Tithe List on next page.

AMELIA COUNTY, VIRGINIA 1754 Tithe List Moses Yarbrough (1) (Note: Ezekiah--Hezekiah is not mentioned again. Samuel Yarbrough (1) Thomas Yarbrough, Pat, Judah (3)Henry Yarbrough, Jack (2) 1755 Tithe for Lower end of Nottoway Parish taken by Chas. Irby Yarbrough, Henry, Jack (2) Yarbrough, Thomas, Patt, Judah (3) Yarbrough, Samuel (1) Yarbrough, Moses (1) 1756, 10 June Parish of Nottoway; tithe taken by Charles Irby. Henry Yarbrough, Jack (2) Thom Yarbrough, Patt, Judah (3) Samuel Yarbrough (1) Taxes missing from 1756 to 1761 and some of 1761 pages were dim. No Yarbrough found. 1762 Nottoway Parish by John Winn and Hampton Wade Thomas Yarbrough, Patt, Toba, Whinny (4) Samuel Yarbrough, Thompson, Sam (3) 1763 Nottoway Parish Thomas Yarbrough, Natt, Owen, Toby, Patt, Winny, and Moll--6 tithables; 600 acres. Sam'l Yarbrough 2c? list of 1 572 acres (Tithable column blank) 1764 Raleigh Parish, Benj. Ward list Thomas Yarbrough, Patt, Toby, Winna, Moll -- a tithables; 600 acres. Samuel Yarbrough (Tithable column blank) 572 acres. 1765 Thos. Yarbrough, Jordan Yarbrough, Patti, Toby, Winia, and Moll--6 tithables, 600 acres. 1766 Thomas Yarbrough, Jordan Yarbrough, Robin, Toney, Toby, Patt, Phebe, Winne, and Moll--9 tithables, 600 acres Samuel Yarbrough 572 acres--Tithable column blank. 1767 Samuel Yarbrough 572 acres--Tithable column blank 1768 Thomas Yarbrough, Jordon Yarbrough, Archibald Yarbrough, Robin, Toney, Toby, Patt, Pheby, Moll, Winney (10) Samuel Smith Yarbrough, Merryboy (2) Samuel Yarbrough List, Land 572 acres.

The roll went on to 1771, but many of these pages were very dim. I didn't find any more Yarbroughs.

Page 247 Hampton Wade assignee of Robert Willis plt. vs

in debt

Richard Stone and Thomas Yarborrough, Jr. Deft

This day one of the defts came into court and acknowledged the plantiffs action on his part for three pounds eleven shilling and six pence current money therefore with the assent of the plt it is considdered that he recover against the said deft the sum aforesaid which he is hereby ordered to pay together with his costs about his suit in this behalf expended and the said deft in mercy c⁻.

page 66

William Yarbrough, plt.

vs (Carrie) John Chranshaw and George Cume, Defts.

John Chranshaw and George Cume, Defts. ?? ?? ?? The Deft came not being summoned, the motion of the plt on Alias Seire Facias? is awarded him against the said Deft returnable to the next court and this cause is continued as to the other deft.

P. 82 Mar. 21, 1747

William Yarbrough

John Crenshaw and George Carrie

On a writ of Scien Facias to have execution of a judgment obtained by the plt against said defts as special bail of Andrew Presly for ten pounds seven shillings and six pence current money and one thousand three hundred and ninty-two pounds of tobacco and fifteen shilling or one hundred and fifty pounds of tobacco.

The Deft Currie not being warned and the other deft having been duly summoned and not appearing therefore it is considered that the plt recover against the said defts his debt and cost aforesaid and that he also have judgment against the said Defts for his costs by him in his behalf expended.

Page 91 May 20, 1748

On the petition of Thomas Yarbrough Jr. and others for a bridge over Little Nottoway where Yarbrough's Road crosses it and after motion, deliberation being heard upon the petition ordered that a bridge be built at the place aforesaid and that Wm Irby agree with some person or persons to build the same.

Page 107 Aug. 20, 1748 Joshua Yarbrough vs In case Thomas Yarbrough

This day came the plt by his attorney and the Deft altho solemnly called came not but made default by means whereof the plt remains thereof against him undefended. Therefore it is considered by the court that the plt recover against the said deft his damages Occasioned by the premifses to be ascertained by a jury at the next court unless the said deft shall then appear and plead to Jffue (issue/)

17 June 1749 page 153 Joseph Yarbrough, Plt vs In case

Thomas Yarbrough, Jr.

This day came the parties by their attorneys and by their mutual consent it is agreed that this suit be dismissed and the same is ordered accordingly.

4

Reel 56 Contained

Tithables 1778-1782 and a number of tithables listed under n. d. --evidently meaning no date. Overseers of Poor 1786-1787 County Levy 1743, 1746-1748 Returns of Surveys 1750 Insolvents 1746-1763 Insolvent Land 1787-1813

All of the records were from file boxes but the no. of the file boxes were not given after the entries. In the front it explained which file box different records were from but I didn't take time to copy it for I had 4 rolls and only one day to do them as I had company and was having more.

Tithables 1778-1782 No Yarbrough found. Some pages very dim.

tithables n. d. early Nottoway Parish

Samuel Yarbrough (3)

1769

??? Yarbrough (looked like JO but was so dim I couldn't tell. Archibald Yarbrough James Smith Yearbrough

1786

Yarbrough 24 I couldn't figure out what these numbers represented " 32 " 25 " 21

County Levies (I think, it wasn't really headed)

1747 Amelia Co. Dr. To William Hailme, Constable . . .(several entrie). . . To bringing of Thos. Yarbrough before a justice for having peace taken?? against him. 10 lbs. tobacco.

Surveys:

1739, 8 Oct. Henry and Edw Roberson's survey the lower side of Mallory Creek joyning Yarbrough.

1743, 7 Apr. Richard Beasely survey on both sides of Yarbroughs Run on the south side of Little Nottoway.

1743, 8 Apr. Henry Yarbrough survey on N. side of Little Nottoway River between Yarbrough and Beasely 204 acres.

Same date: Thomas Yarbrough two surveys on the head of Peters Creek on the south side of Little Nottoway joyning Robertson, Yarbrough, Hubbard and Ellis. 600 acres.

1743, 9 Apr. John Neviles survy on s. side of Mallorys Creek joyning Watsons, Yarbroughs and Robertsons lines. Reel 56 continued.

AMELIA COUNTY, VIRGINIA RECORDS

- 1743, 10 April Will M. Yarbrough 3 surveys on both sides of Little Nottoway and Mallory's Creek joyning Beasley, Yarbroughs, Watsons and his own land. 1372 acres.
- .1744, 9 April Thomas Yarbrough, Jun^r, survey on the head of Whetstone Creek joyning Cabines, his own and his father's line. 400 acres.
- 1744, 10 April John Ellis, Junr. a survey on head of Whetstone Creek joining Tabbs, Bollings, Wallers, Yarbrough, and his father's line.

This was as far as the surveys went. A number of the pages of the taxes and other things were dim but all the surveys were plain. Some pages were so dim you could barely tell something had been written. You couldn't make out any of the letters. I don't know why they took the trouble to save them. They had all been taken from file folders. I have searched through boxes file folders in the archives in N. C. and I found a lot of it was in the same condition.and so brittle I didn't think feel they should be handled. I would think they'd make duplicates for people to look through and store the old old records.

AMELIA COUNTY, VIRGINIA

4

Reel 56 Contained

Tithables 1778-1782 and a number of tithables listed under n. d. --evidently meaning no date. Overseers of Poor 1786-1787 County Levy 1743, 1746-1748 Returns of Surveys 1750

Insolvents 1746-1763 Insolvent Land 1787-1813

All of the records were from file boxes but the no. of the file boxes were not given after the entries. In the front it explained which file box different records were from but I didn't take time to copy it for I had 4 rolls and only one day to do them as I had company and was having more.

Tithables 1778-1782 No Yarbrough found. Some pages very dim.

tithables n. d. early Nottoway Parish

Samuel Yarbrough (3)

1769

??? Yarbrough (looked like JO but was so dim I couldn't tell. Archibald Yarbrough James Smith Yearbrough

1786

Yarbrough 24 I couldn't figure out what these numbers represented " 32 " 25 " 21

County Levies (I think, it wasn't really headed)

1747 Amelia Co. Dr. To William Hailme, Constable . . .(several entrie). . . To bringing of Thos. Yarbrough before a justice for having peace taken?? against him. 10 lbs. tobacco.

Surveys:

1739, 8 Oct. Henry and Edw^d Roberson's survey the lower side of Mallory Creek joyning Yarbrough.

1743, 7 Apr. Richard Beasely survey on both sides of Yarbroughs Run on the south side of Little Nottoway.

1743, 8 Apr. Henry Yarbrough survey on N. side of Little Nottoway River between Yarbrough and Beasely 204 acres.

Same date: Thomas Yarbrough two surveys on the head of Peters Creek on the south side of Little Nottoway joyning Robertson, Yarbrough, Hubbard and Ellis. 600 acres.

1743, 9 Apr. John Neviles survy on s. side of Mallorys Creek joyning Watsons, Yarbrough and Robertsons lines. Reel 56 continued.

AMELIA COUNTY, VIRGINIA RECORDS

1743, 10 April Will M. Yarbrough 3 surveys on both sides of Little Nottoway and Mallory's Creek joyning Beasley, Yarbroughs, Watsons and his own land. 1372 acres.

C

- 1744, 9 April Thomas Yarbrough, Jun^r, survey on the head of Whetstone Creek joyning Cabines, his own and his father's line. 400 acres.
- 1744, 10 April John Ellis, Junr. a survey on head of Whetstone Creek joining Tabbs, Bollings, Wallers, Yarbrough, and his father's line.

This was as far as the surveys went. A number of the pages of the taxes and other things were dim but all the surveys were plain. Some pages were so dim you could barely tell something had been written. You couldn't make out any of the letters. I don't know why they took the trouble to save them. They had all been taken from file folders. I have searched through boxes η' file folders in the archives in N. C. and I found a lot of it was in the same condition.and so brittle I didn't **think** feel they should be handled. I would think they'd make duplicates for people to look through and store the old old records. Order Book 1--1735-1746 Amelia Co., VA

Page 76

William Yarbro appointed surveyor of a road to be cleared from the head of James Anderson's road to the head of Cold Water run upon the ridge between Nottoway and the Lazareka?? The persons to do the same Henry Yarbro, Christo: Robertson Jr., Edmo Robertson, Rob Rowland and Richard Hix.

Order Books 1A unindexed and unpaged. 1746-1751

July Court 1747 jury: Thos. Yarbrough

Aug Court 1747 jury: Henry Yarbrough, Tho Yarbrough, Wm. Yarbrough

Sept. Court 1747

William Yarbrough, plt

vs Judgment for plaintiff 10 1b 7 shilling 6 pence Andrew Presley, def.

Wm Helms witness for Yarbrough pd for 8 days attendance. Chrisp. Shelton witness for Yarbrough pd for 14 days attendance. Sam'l Yarborough witness for Yarbrough pd for 12 days attendance. John Nance witness for Yarbrough pd for 8 days attendance.

Oct. 1747 court--Road to be cleared by Jo^S Yarbrough (surely Joshua)

Nov. Court 1747 Josh Yarbrough vs Thomas Yarbrough, Jnr--case continued.

19 May 1747/1748 Jos Yarbrough vs Thos Yarbrough cont'd

April court 1748 Geo. Currie vs Thomas Yarbrough, Sr. def. Judgment for 10 1b 2 S 7½ p to be discharged on payment of E3.2.8 3/4 with interest accordance to specified by Jo.

Aug. 1748 Yarbro vs Yarbro continued

Jan 7, 1748 Joshua Yarbrough vs Tho^S Yarbrough cont'd

Apr. 4, 1749

Inventory and appraisal of Estate of Wm Yarbrough dec'd amounting to E118.36.10 was this day recorded.

April 1749

On the petition of Samuel Yarbrough administration granted him on the estate of William Yarbrough dec'd bond given, Math Cabonis, security bond.

Benj Bullongton, Natt Roberson, John Smith, and John Smith, Jr. or any three being sworn to appraise the Estate of Wm Yarbrough, dec'd.

July 1749

Inv. of Wm Yarbrough Estate returned by Samuel Yarbrough £ 20.13 and recorded.

Sept Court 1749 Arch Wauk vs Thomas Yarbrough cond

Oct. Court 1749 Josh Yarbrough deed to Rich'd Stone. Sarah his wife relinquished dower and is recorded.

Oct. 1749 Gem vs Cha^S Yarbro cont'd

1749 Tithe Irby and Watson lists Henry Yarbrough 1 Elener Yarbrough 5 Richard Yarbrough 6 Tho Yarbrough, Jr. 18 Sam'l Yarbrough 6

Oct. 1750 Yarbro vs Dyurnet con't as stand

Nov. 1750 Robt. Hobs vs Rich'd Yarbro Jn hbt?? Jan. 1749 Wm Brown vs Yarbrough plt cont'd

Feb. 1749 Thomas Yarbrough, Jr. El .18.7 ordered to be certified Rich'd Yarbro vs Dan¹ Degarnett, con't July 1851 John Yarbrough named as surveyor of several roads

Order Book No. 2 1746-1751

p. 49 Aug. 1747

William Yarbrough, plaintiff vs Andrew Presfer, Def.

This day came the parties by their attorneys and thereupon came also a jury to wit: Charles Burke, Jno Booker, John Eckhols, John Nance, John LeNance, James Scott, Benj Hendrick, James Bentley, Thomas Bevill, Thos Petty, Edmund Walker and Edward Theseal?? being sworn the truth to speak on jfes?? joyned on thar both So say the plantiff hath testa damages to the value of 10 lb. seven shilling and six pence. It is considered that the Defend do pay him the sum afore by the jurors afores opened? with costs.

Wm Heston being summoned as a witness for William Yarbrough against Presler ordered the said Yarbrough to pay him for eight days attendance.

Coispan Shelton to be paid for fourteen days as witness for Yarbrough Samuel Yarbrough to be paid for 12 days attendance John Nance to be paid 200 lbs. of tobacco for eight days attendance.

page 361 Aug. 1751 Richard Yarbrough, plt vs Daniel Dajainett Deft

The plantiff not prosecuting it is ordered that the suit be dismissed.

E.137 21 april 1749 On the motion of Samuel Egachrough who and the third for attaining letters of the made back him for attaining letters of administration is granted philliam Marbraugh, dead giving the retale ghilliam together with Matthew security, whereupon & together with Matthew acknowledget this hand you his due administration I send decedentic entitle Erdered Stat Benjamin Bullington, Maihenel Redention, John Sigt sworn before a justice 3 years Redention heing first swoon before a justice of perce for then heing first swoon before a justice of perce for the County do appravie in current money lite the County do appravie in current money lite planes, if any, and percend estate of theeliam planes, if any, and percend the appraisement to pt. yardrough Deck & return the appraisement to the court

the second second

Book 3 1751-1755 Amelia Co. Court Orders

Microfilm Roll 40

p. 53 June Court 1752

Samuel and Hezekiah Yarbrough presented and acknowledged their deed with Livery and Seizen endorsed to John Folks. The wife of s Samuel being privately examined and voluntarily assenting therein relinquished her right of Dower in the land conveyed by the said which is ordered to be recorded.

p. 94 Thos Yarbrough, Jr. on the jury.

P. 141 Oct. 1753

Yarbrough's Negro Judged--Deriah belonging to Henry Yarbrough adjudged to be 13 years old.

April 1754 Yarbrough to Wallis Deed Page 161

A deed of land from Thomas Yarbrough to Jeffery Wallace is further proved by the oaths of Will Proctor and Wm Fitzearld and ordered to be recorded.

p. 176 May Court 1754

A deed was produced and acknowledged from Moses Yarbrough to Gabriel Folks and ordered to be recorded.

P. 179 Yarbrough will proved.

The last will and testament of Hezekiah Yarbrough, dec'd was presented in court by Moses Yarbrough, the executor therein named, who made oath thereto according to law and the same being proved by the oath of Richard Holt and Henry Yarbrough two of the witnesses thereto who swore they believed the dec'd at the time of making his will was in perfect sence and memory. On the motion of the said Moses Yarbrough certificate is granted him for obtaining a probate in due form. No bond or security being required of him by the court.

Thomas Yarbrough, Edward Robertson, Robert Rowland and Nathaniel Robinson or any three of them being first sworn to appraise the slaves of the said Hezekiah Yarborough, dec'd and return the same to the court.

Page 201 Nov. 1754 William Tarborn, plt vs

John Yarborough, deft

The deft failing to appear and Thomas Yarbrough having been duly summoned as garanfsce and failing to appear and plaintiff having made oath to the amount of 3 lb. one shilling and six pence judgment for the same and costagainst the said garnefsee

p. 214 Feb. 1755 William Torborn, plt

Moses Yarbrough, Ex of Hezekiah Yarbrough dec'd

The deft says nothing to bar or predision of plt action whereby the petition remains thereof against him undefended Therefore it is ordered judgment be entered for petitioner against the Deft for what damages it shall appear the petitioner hath sustained to be asertained upon enquiry thereof by the jury.

p. 235 June 1755 Yarbrough to May

A deed with Livery, Seizen and receipt from John Yarborough to James May was proved by witnesses and on the motion of May was ordered recorded.

214 Page 241 June 1755 William Tarborn, plt

VS

Moses Yarbrough, Ex of Hezekiah Yarbrough dec'd deft.

This day came parties by their attorneys and thereupon came also a jury . . . said that the Hezekiah Yarbrough in his lifetime did y y y in manner and form against plt both allowed and do assess the damages by reason of breach of the assumption as aforesaid to five pounds five shillings besides his costs in this behalf expended. Therefore it is considered by the court that the plt recover same against Moses Yarbrough ex' of Hezekiah Yarbrough together with three hundred and twenty four pounds of tobacco for his costs to be levied of the goods and chattels of said Hezekiah Yarbrough in the hands of the said Moses Yarbrough which assets shall come to his hands as administrator.

Book 4 1755-1757 Amelia County Court Orders

page 15 On the petition of Henry Farley against Moses Yarbrough for 31 Shillings and 3 3/4 pence due by acct. It is considered by the court that judgment be entered for the said Farley for the same together with the costs in this behalf expended.

Same page

Upon the petition of Henry Farley against Moses Yarbrough, Ex of Henry Yarbrough, Dec'd for 52 Shillings and 3 half pence due by account for his lifetime the plt making oath to the amount of his account from the said Yarbrough It is considered by the court that judgment be entered against the said Moses Yarbrough for the sum and costs to be paid out of good and chattels of the said Hezekiah in the hands of said Moses Yarbrough to be administered and if the said Moses hath no assets of said Hezekiah in hand then that he pay cost out his own assets.

Page 11. On the petition of Johhn Hunter against Moses Yarbrough for 3 1b. 12 S & 6 P. due to the plt by the note of hand the deft failing to appear considered by the court that judgment be entered for the plt for the debt aforesaid together with costs on this behalf expended.

April 1756

Last will and Testament of Moses Yarbrough deceased approved by oaths of Henry Yarbrough and Richard Stone thereto sworn to by Priscilla Yarboro the ex therein named and is ordered to be recorded and on motion of the said ex who with Rich'd Stone and Henry Yarbrough her securities entered into and acknowledged bond as the law directs certificate is granted her for obtaining probate thereof in due form.

p. 53 April 22, 1756

A deed from Sanuel Yarbrough and Sarah his wife to Moses Yarbrough was proved and recorded

p. 145

John Nicholas, plt

VS

in debt

Thomas Yarbrough, def This day came the parties by their attornies and the defendant saving to himself all advantage of exception as well to the plantiff Writ as to his Declaration prays and has leave to impare till the next court and then to plead.

5

Book 4a Amelia Co., VA Court Order Books 1754-1758 Reel 40 (Unpaged)

27 Oct. 1757 Yarbrough vs Jordon, dismissed at defendants cost

28 April 1757 Nichules vs Yarbrough--not guilty

Oct. 28, 1756 Hampton Wade ys Tho Yaebrough

Petition S35.11.7 by their attorneys appeared and the court having heard the arguments on both sides judgment granted £1.5.3¹/₂

April 22, 1756 Deed from Sam'l Yarbrough and Sarah his wife to Moses Yarbrough approved by witnesses and recorded

The last Will and Testament of Moses Yarbrough was presented in county court by Prisilla Yarbrough, ex who made oath thereto and the same being proved by the oaths of Henry Yarborough, Richard Stone and the witnesses thereto whereupon she together with Rich Stone and Henry Yarbrough her securities acknowledge the bond.

Book 5 Amelia County Court Orders 1757-1760 Reel 40

Thomas Yarbrough, plt.

In trespass assault and Battery

vs William Jordon, def

By agreement of the parties it is ordered that this suit be dismissed and that the defendant pay unto the plantiff his costs.

Amelia Co Order Bock No 6 1760-1763 Reel 41

Yarbrough VS Jackson p. 6 May 22, 1760

On the petition of Thomas Yarbrough against Isaac Jackson for E2.10 with interest as by note of hand and on the defts acknowledging the same to be just it is considered that the petitioner recover against said deft the said two pounds ten shillings with lawful interest thereon from the 8th day of April 1758 to the time of payment and his cost by him in this behalf expended.

The petitioner acknowledgeth that he hath received in part satisfaction of the judgment one pound eleven shillings and nine pence.

Page 27 24 July 1760 (not in index)

Thomas Yarbrough having summoned certain witnesses to this court in order to prove a verbal gift of slaves from Samuel Jordon to the said Thomas and Hannah his wife and having proved that the said Samuel hath had ten days notice thereof On the motion of the said Thomas the court proceeded to examine and take the depositions of the said witnesses which were as follows.

George Currie of lawful age being first sworn deposeth and saith that in August or September one thousand seven hundred and forty-five there was a suit depending in the General court between the parties aforesaid which suit was accommodated and upon the agreement the deft delivered up to the plts a wench and three children in consteration of the suit being dismissed, but the defendent did not understand that the future claim of the plt to any other slaves for which the said suit was commenced should be thereby bound.

Thomas Anderson of lawful age first sworn deposeth and saith that about 20 years ago at different times he heard Samuel Jordon say he had given a Negro Wench Pat and her children to Hannah the now wife of Thomas Yarbro.

Which Depositions and the proof of the notice aforesaid are ordered to be recorded.

Page 40 (not in index) Aug. 28, 1760

Thomas Yarbrough having summoned certain witnesses to this court in order to prove a verbal gift of slaves from Samuel Jordon to the said Thomas and Hannah his wife and having proved that the said Samuel hath had ten days notice thereof on the motion of the said Thomas the court proceeded to examine and take the depositions of the said witnesses which are as follows.

Charles Irby of lawful age being first sworn deposeth and saith that some time between the year 1740 and 1750 what particular time he cannot remember there was a suit depending in the general court between the present parties in which suit the plt had a commission to examine his father Thomas Yarbrough and after the Deft hearing the said deposition he asked this deponent to come to his House and bring with him Mr. George Currie. This deponent accordingly went to the said Jordons where was Mr. Abraham Cocke and the now plts, that the deft said that if the plt would drop the suit he would give him up part of the Negroes immediately for which

the said suit in the general court was commenced and directly the said deft called in four Negros and delivered them up to the plt Thomas and said he had given said Thomas another which the said said Thomas had then in his possession said plt did not seem satisfied saying that the deft had kept back the best of the Negroes and desired the Deponent to speak to him for another and accordinly this deponent did the said deft answered that if he did let him have another at this time he would have no one to bring him a Tugg or a mugg of water. This deponent understood that one of the Negros aforesaid was named Pat and that the others were the increase of her. This deponent is of the opinion from the conversation of all parties that the deft was willing to keep some of his other Negros longer which was the reason of his giving up those before named and that the plts did not release any Right or Title to any of the Defts other Negros Charles Irby.

p. 41 William Jordon is of lawful age being first sworn deposeth and saith that he knows that the Negros Patt above named was always called his Sisters the plantiff's now wife before she the said Patt had any children that she had afterwards five children: Phoebe, Robin, Toby, Winney and Moll and that the said Robin and Phoebe are now in the possession of the said Deft Samuel. (William Jordon)

William Cross of Lawful age being first sworn deposeth and saith that in a discourse which he had with the deft he heard the said Deft say that he had given the plantiff's now wife a Negro woman which she should keep if she should marry any person except William Batte. He thinks this discourse she should marry any person except was ago. his was about twenty-two or twenty-three years ago. his William X Cross mark

Which depositions and the proof of the notice aforesaid are ordered to be recorded.

P. 48 25 Sept 1760

An Indenture of Feefment between Henry Yarbrough and Martha his wife on the one part and William Jennings on the other part and a memorandum thereon endorsed were acknowledged by the said Henry Yarbrough and Martha his wife and ordered to be recorded the said Martha having been first privily examined as the law directs.

Page 48 25 Sept 1760

US

Thomas Yarbrough and Hannah his wife plts

In Detinue

Samuel Jordon, Deft

This day came the parties by their attornies and the Deft saving to himself all benefit of exception as well to the plts Writ as to their Declaration prays and has leave to impart till the next court and then to plead.

Page 81 Feb. 22 1761

Ordered that William Gordon, William Pool, Silvanus Walker, Robert Estis or any three of them being first sworn before a Justice of the Peace do appraise in current money the Slaves if any and personal Estate of Samuel Jordon dec'd in Lunenburg Co. and return the appraisement to the court.

page 84 Samuel Jordon, plt vs

In Trespass

William Jordon, deft

abates by plt's death

page 88 Feb. 1861 Thomas Yarbrough and Hannah his wife, plt.

In Detinue

vs Samuel Jordon

VS

abates by Deft's death

Page 244 Thomas Yarbrough and Hannah his wife, Plt

Lyddal Brown and Richard Clough ex rs of Samuel Jordon, dec'd

This day came the parties by their attornies and the deft defend? the force & Injury when and say that they do not detain the Negro Slaves the declaration named in manner and form as the plt against them have complained and of this they put themselves upon the county and the plt likewise and and the said Deft by leave of the court according to the Form of the Act of the Assembly in that case made and provided further that the plt ought not to have maintained their action against them because they say that The said plt cause of action, if any they have, did not accrue within five years next before exhibiting of the said Bill of the Blt and they are ready to verify whereupon they pray judgment is the plantiff ought to have or maintain their said action against them and the said Thomas and Hannah say that they by any thing by the said Executors above in pleading alledged ought not to be precluded from having their action aforesaid thereof against the said executors because they say that the Bill of them the said Thomas and Hannah was exhibited on day of March in the first year of the Reign of our sovereign Lorde George the Third now King of Great Britian and that their cause of action in manner and form as above against the said Executors they have complained did accrue to them within Five years next before the day of exhibiting their said Bill and This they pray may be inquired of by the county and the said executors Likewise and the trial of the issues is referred to the next court and on the motion of the plts by their attorneys a commission is awarded them to examine and take the deposition of Arthur Leight and Mary Wallace infirm witnesses this cause de bene epc giving the deft reasonable notice of the time and place of executing the same.

for Detinue

3

26 Mar. 1861

Thomas Yarbrough and Hannah his wife, Plt vs

Lyddal Bacon and Richard Clough ex rs of Samuel Jordon, Dec'd deft.

This day came the parties by their attornies and said deft saving themselves all advantages of exception as well to the plts Writ as to their Declaration, pray and have leave to impart till the next court and then to plead.

Thomas Yarbrough and Hannah his wife

Lyddal Bacon and Richard Clough, exrs of Samuel Jordon, Dec'd Deft

On the motion of the plaintiffs by their attorney a commission was awarded them to examine and take the Deposition of Thomas Yarbrough, Sr. an infirm witness in this cause and who is about to depart this colony de ban epse??? giving the defendants legal notice of the time and place of executing the same.

Page 181 25 Sept 1761

Thos Yarbrough and wife Hannah, deft

Lyddal Bacon and Richard Clough, ex^{rs} of Samuel Jordon, Dec'd, Deft. Continued to next court at deft. motion and costs.

page 62 27 May 1763

Thomas Yarbrough and Hannah his wife Plt

Lyddal Bacon and Richard Clough ex rs of Samuel Jordon dec'd

On the motion of the plantiffs by their attorneys a commission is awarded them to examine and take the depositions of John Peterson and Miles Thweatt aged and infirm witnesses in this cause giving the Defts reasonable notice of the time and place and executing the same.

Page 63 and 69: Thomas Yarbrough was on the jury.

Page 325

An indenture of Bargain and Sale between Samuel Yarbrough and Sarah his wife on the one part and Wm George of the other part was acknowledged by the said Samuel Yarbrough and Sarah his wife and is ordered to be recorded the said Sarah having been first privily examined as the law directs.

page 86

VS

Thomas Yarbrough and Hannah, his wife Plt

Lyddal Bacon and Richard Clough def

In Detinne

In detinue

In Detinue

This day came the parties and their attorneys and thereupon came also a jury. . . .who being elected, tried and sworn the truth to speak upon the issues joyned went out of court to consult of their verdict. Page 96 Thomas Yarbrough and Hannah, his wife, Plaintiffs

In Detinue

Lyddal Bacon and Richard Clough, defendants

VS

The jury sworn yesterday to try the issue in this cause returned into court and not having agreed on a verdict were again sent out of court to consult thereof and after some time returned and upon their oath do say that the defendants do detain the slaves in the declamation named in manner and form as the plaintiffs against them have complained. That cause of action did accrue to the said plaintiffs within five years next before the day of exhibiting their bill as they by replying have alledged and that the said slaves are of the prices following viz: Robin of the price of one hundred pounds, Phoebe 100 pounds, Beck 100 pounds, Toney 100 pounds, Isaac 100 pounds and they do assess the damages of the plantiffs by occasion of such detention to one shilling besides their cost Therefore it is considered by the court that the plaintiffs recover against said defendants the slaves aforesaid named if they may be had but if not then the price or prices of them as may not be had together with their damages aforesaid in form aforesaid assessed and their cost by them selves in the behalf expended which said damages and cost are to believed of the good and chattels of the said Testator in the hands of said defendants to be administered if so much thereof they have but if not then the costs are to be levied of the Defendants own personal goods and chattel and the said defendants in Mercy c

Memorandum That at the trial of this cause after the jury had heard the evidence the attorney for the defence moved that the court would direct the jury to find a special verdict which the court recommended to them but left altogether to their discretion to find either a general or special verdict. The attorney for the Defendants also moved that the following minute might be made Viz. That the jury being sworn in this cause the first day of the court did not agree on a verdict but in lieu of their verdict sealed a blank piece of paper and seperated at night which by direction of the court was accordingly entered.

From which judgment and proceedings the defendants prayed an appeal to the eighth day of the next general court and having given bond to prosecute the same according to law their appeal allowed.

Book 8 1764-1765 Reel 41

Page 5 Henry Yarbrough, plt

VS

in Trespass, Assault and Battery

George Cornelius, deft

Abates, the Sheriff having returned that the defendant is no inhabitant of this county.

Page 608 John Anderson, Plt vs

In debt

Henry Yarbrough, Deft

The deft being arrested and not appearing the solemnly called on the motion of plt. by Wm Watts his attorney It is ordered that unless said deft shall appear at the next court and answer the plts action, judgment shall then be given for the plt. against the said deft and John Hall, Jun^r who is retained Security for his appearance for the debt in the declaration and costs.

Page 474 1765

On the Petition of Thomas Yarboro^h and others for leave to have a road cleared from the church road in Nottoway to the old way into the court house road at Robertson's Quarter, men named to help survey it out and report.

Book 8a Amelia Co. Court Order Books 1766-1760 (unindexed)

June 1766

Claiborne vs Yarbrough, petition continued Burdott vs Yarboro Yar Deto?? Davis, Adm vs Yarboro, petition continued

page 173 Men chosen to view land whereon Tho's Yarboro and other petitioners to have a road established from the place where H. Robertson mill path crosses the church road and from there to a little below where Hampton Wade formerly lived.

The petition of Thomas Yarboro and others for a road from H. Robinson's mill pond to Ham Woods on hearing of the report is rejected.

Page 237 Yarbro April 27, 1769

An Inventory and Appraisment of Thomas Yarbro's Estate act is recorded.

p. 285 28 Sept 1769 Yarbrough Ex vs Jennings Pet Judgment for £3.1.1½ and cost

Page 287 1869 Yarboro Ex^r vs Gray, petition parties heard and judgment for 2:1.0

Page 287 28 Sept 1869 Jordon Yarbro witness for Yarbro ex^r vs Gray allowed 1 day attendance.

Edward Robertson Afsee of Samuel Yarbrough, plt

vs Wm George

in debt

Parties by attorneys and defentant saving himself of all advantage and benefits of exception as well to the plantiff Writ as to his declaration prays and has leave to impane til the next court and then to plead and the deft prays a hearing of the writing obligatory in the Decaration mentioned and to him it is read

Edward Robertson Afsee (probably assignee) of Samuel Yarbrough plt

In Debt

Wm George

VS

Defendant saith he oweth nothing of the debt in the declaration and trial is referred to the next court.

AMELIA COUNTY VIRGINIA COURT ORDERS Book 9 1765-1767

Page 34 28 Aug. 1765

John Anderson plt vs in debt Henry Yarboro deft

This day came the plt by his attorney and the defendant being again solemnly came not but made default. Therefore it is considered by the court that the plt recover against the said defendant and John Hall, Jun. who is returnd Security for his appearance to court eighteen pounds sixteen shillings current money the debt in the declaration mentioned and his costs by him about his suit in this behalf expended and the said defendant in Mercy ?? But this judgment is to be discharged by the payment of nine pounds current money with lawful interest thereon from the twenty-fifth day of December one thousand seven hundred and sixty four to the time of payment and the costs

Page 65--24 Oct. 1765

An Indenture of Feafment between John Hampton and Mary his wife of the one part and Henry Yarboro on the other part and a memorandum thereon enforsed were acknowledged by the said John and are ordered to be recorded.

P. 125 27 Nov. 1766

Indenture of bargain and sale between Alexander Erskine of the one part and Thomas Yarborough of the other part with a memorandum and receipt thereon endorsed and was acknowledged and ordered to be recorded.

Page 135 27 Mar. 1867

William Burlat plt against Thomas Yarborough Deft

Trespass, Assault & Battery

The Deft not appearing the suit is to be dismissed and the plaintiff's costs and to pay 5 pounds.

P. 147 27 Mar. 1867

VS

Leonarde Claiborne Plt

on petition

Thomas Yarborough Deft

This day came the parties by their attorneys and on fully hearing It is considered by the court that the plaintiff recover against the defendant the sum of one pound fifteen shillings together with costs by him in this behalf expended.

AMELIA COUNTY, VIRGINIA COURT ORDERS--Book 10 1767-1768

P. 42 7 Sept. 1767

William Slainback, adm of Mary Davis Plt

on petition

vs Tho Yarboro Plt

This day came the parties by their attorneys and being fully heard It is considered by the Court that the plaintiff recover against said defendant the sum of £1.19.4 together with his costs by him about his suit in this behalf expended.

p. 42 7 Sept. 1767

Ordered that Wm Sleinback, adm^r of Davis pay unto William Yarboro 154 pounds tobacco for one days attendance and the time travelling 43 miles as a witness for his suit against Tho. Yarboro.

P. 332 23 Mar 1768 James Smith Yarboro, Plt vs Geo. Bagley Deft Trespass, Assault & Battery

This suit is dismissed. Each party paying his own costs.

Order Book 11 1767-1769 Amelia County, Virginia

Page 89--23 Mar. 1769

The last will and testament of Tho Yarbro, deceased was proved by the witnesses thereto subscribed and ordered to be recorded and on the motion of the Ex^r who took the oath and entered into an acknowledged bond with Law Will and Tho. B. Munford his security Certificate granted him for obtaining probate of the same in dur form.

Same page and date:

Ordered that Jno Pan (probably Payne) Wm Pan, Wm Jennings and Thos Jones do appraise the Estate of Tho. Yarboro, deceased and report the same to the court.

P. 103 27 Apr. 1769

Inventory and appraisement of the estate of Tho Yarbro, Deceased was returned into court and ordered to be recorded.

P. 236 28 Sept. 1769

Robt. Munford Adm^r of Tho. Yarbro, dec'd plt against William Jennings, Deft

debt.

This day came as well the plaintiff by his attorney and the defendant in his proper person who acknowledged the plaintiff's action. Therefore it is considered by the court that the plaintiff recover against the said defendant the sum of three pounds, one shilling and one penny and a farthing together with his costs by him about his suit in this behalf expended and the defendant in mercy ?

Same page & date.

VS

William Yarboro plt

on an attachment

Joseph Hawkins deft

The sheriff having returned the attached executed /on a cow. This day came the plaintiff by his attorney and the defendant being solemnly called came not neither did he reply the said attached effect. Therefore it is considered by the court that the plaintiff recover against the defendant £ 2.19.10 together with his costs by him about his suit in the behalf expended and it is ordered that the said attached cow be condemned and that the sheriff make sale thereof and the money arising ?

Margan Co., DA

1821 Kand Lettery militia bis sand tets section county Shelliam Garbrough (Hhitakers) 69 11 Henry

Grantie! Margan Co., GA. Lewis Zjardrough (Harbers Melitie Div) Lot # 111 Section 4 Mation Leveniad " (Lownson's Div) 45- 10 - Early Georgen Lay

PAMUNKEY MECK CLAIMS (1)

1677-79

Tract of land, quantity not mentioned, leased by Richard Yarborow from Parunkey Indians

John Yarborow for himselfe and the children and devisees of Richard Yarborow

William Morris, 300 acres purchased of Richard Yarborow

John Oaks, 550 acres conveyed from Richard Yarborow

William Rawlins, 800 acres purchased of Richard Yarborow

Henry Dilling in behalf of George Douglas, orphan and heir of Robert Douglas, Deceased, 200 acres purchased of Richard Yarborow

Thomas Hendrick, 300 acres purchased of Richard Yarborow and John Ascough

James Edwards, Lewis Davis and Stephen Terry, 1300 acres conbeyed from Richard Yarborow.

Note: Richard Yarborow's tract quantity not rentioned, but according to above he conveyed or sold over 3,450 acres.

Some researchers think that the James Edwards, Lewis Davis and Stephen Terry who received 1300 acres might be the sonsin-law of Richard Yarborough.

 From English Duplicates of Lost Virginia Records, Louis des Cognets, Jr., 1958, Frinceton, New Jersey, pp 58-60



Amelia County, Virginia Land Records

From Executive Journals, Council of Colonia, Ma. Nov. 1, 1739-May & 7, 1754 Vol. 5

almester

3631 1701

Page 107

1

'To William Yarborough 2000 acres of land lying on both sides of Little Nottoway River in Amelia County. . .beginning at a branch a little below Peter Jones's line thence down on both sides the said river.

Page 418 Vol 4 Oct 25, 1721-Oct. 28, 1739

To Henry Robertson 1000 acres joining John Nance, Thomas Yarbrough and Seth Hardways. . .land on both sides of Little Nottoway River.

YAREROUGH

AMELIA COUNTY, VIRGINIA Formed 1732 from Brunswick and Prince George Counties

1736 15 Jun. Thomas Griggs Yarborough m. Marv Spurlock

1737* 10 Mar. Henry Robertson petitions for one acre of land on Little Nottoway beloncing to William Yarbro for the use of a mill. OB 1, p 43.

1739 Henry Robertson, son of Christopher Robertson, of Amelia Co., 970 acres both sides Nottoway River in Amelia Co, adj. Yarborough's line. PE 18, p 404.

1739 William Yarbro appointed surveyor of a road to be cleared from head of James Anderson's road to head of Gold Water Run upon ridge between Nottoway River and Lazaretta Creek. Also appointed were Henry Yarbrough & Christopher Robertson. Book ____, p ____

1739 5 May. Henry Robertson granted 1000 acres joining John Nance's, Thomas Yarbrough's and Stith Hardways lands on both sides of Little Nottoway River. VA Council Journals.

10 Jun. Henry Yarbrough and Thomas Yarbrough, 800 acres on South side of Little Nottaway River; description all in poles, no adj. property owners given. PB 19, p 657

1740*

1740*

10 Jun. William Yarbrough, 400 acres in Amelia Co., description all in poles - no adj. property owner's names given. PR 19, P 680

1742

William Yarbrough appointed to survey land up to ridge of Nottoway. Bk / , P //6

1744

(ca) Samuel Yarborough marries Sarah

1745* 20 Sep. Henry Yarbrough, 604 acres on both sides Little Nottaway, Amelia Co., beginning at his own old corner; his own old lines; Peasley's corner; William Yarbrough's line; being part of a patent for 800 acres formerly granted to the said Henry Yarbrough and Thomas Yarbrough 10 Jun 1740 & 204 acres the residue never before granted. PE 22, p 578

1745 William Yarbrouch permitted to clear a road from his house unto Capt. Irby's road to courthouse. OB 1, p

1745*

20 Sep. Thomas Yarbrough, 600 acres in Amelia Co on both sides of Peter's Creek; along Robertson's lines; Yarbrough's line; Hubbard's line; Ellis's line; Peter's Creek. PB 22, P548-9 1746* 5 Jun. Samuel, William, Hezekiah & Moses Yarbrough, 1,732 acres in Amelia Co; both sides of Little Nottoway River & Mallory's Creek, beginning in their father's line on South side of Mallory's Creek; along his line west 25 poles to his corner in a branch; south 117 poles to Henry Yarbrough's corner; Beasley's corner; Nalfor's (?) line; Edward Robinson's corner & line; Presley's line (very long description). FB 25, pp 54-56

1747* 12 Jan. Joshua Yarbrough, 400 acres on the head of Wetstone Creek on the fork of Nottaway; Robinson's Corner; Thomas Yarbrouch Sr.'s corner; Thomas Yarbrough Jr.'s corner; Robinson's line in Amelia Co. PB 28, pp 319-20

1748

Bridge ordered on Little Nottoway where Yarborough's crosses it. OB 1, P

1748*

19 Jul. William Yarbrough will; pro 16 Dec 1748. Wife Elliner; sons: Samuel, William, Hezekiah, Moses, Micajah; daus: Priscilla; Ann Higgons; Caryhapuch Anderson; Granddau: Priscilla Robertson; Exrs: Wife Elliner & sons William & Hezekiah. Wits: Charles Irby, Richard Yarbrough, Richard Yarbrough, Jr. Leaves Samuel, William, Hezekiah & Moses 400 acres of land on the south side of Little Nottoway River joining lines of Robert Bumpass, John Dyers & James Hudson. Leaves Micajah 400 acres & plantation "whereon I now live." WEL, p 50.

(Note: It would seem that Micajah was still living at home. This could indicate that he was the youngest son. Or, it could indicate he was the oldest son and as such the one that would inherit his father's property)

1749

Joshua Yarbrough sells land -- Pauline Grav has this record.

14: ---

In Trespass upon the case

25 -12

120

35.03

200

法士

- Cart

Sec. 5 '00'

To bern

AMELIA COUNTY, VIRGINIA

10.00

1751

1751

1751

1751

- : :1 dia.

3:5115

24-

2 ...

St. Aug Court. Richard Yarbrough, Plt Salar. Www V8!

Daniel Dajainett Deft A STATISTICS

The plaintiff not prosecuting it is ordered that the suit be dismissed. OB 2 (1746-51) p 361 The second at a 110.

1.2.2.4.

....¥.

*

2 # 2

HALF STAR 28 Nov. Thomas Yarbrough, Jun', Sam'l Wallace, Thomas Foster witnessed'a deed by which William Keys of Amelia Co. sold land to Richard Jones of St. Davids Parish of King William County. Deed Book 4 pages 235-237

21 Oct. Henry Yarbrough, Charles Irby and Alexander Erskine and Edward Walker witnesses deed whereby William Riddle sold land to William May; 6p lbs. for 228 acres on Little Nottoway River DB 4, pages 370 22 Nov. Indenture. Samuel Bumpass of Province of North Carolina 371 371 sells to David Zachary of the County of Orance (North Carolina) a tract of land in Amelia County, Mirginia; 400 acres on south side Little Nottaway River. Patent granted to Robert Bumpas, father of Samuel Bumpass on 15 Dec 1749. Wit: Samuel Yarbrough. Amelia Co Deed Book 4, P217-218

1. 194

the transferration where Note: Samuel, Robert and John Bumpass are all shown as heads of St Sent households on the 1755 Orange Co., NC Tax list.

1752 25 June. Samuel and Hezekiah Yarbrough of Amelia Co. and Nottoway "Parish, planters to Gabriel Fowlkes, Jun of St. Martins Parish, Hanover Co. for 105 lbs, 400 acres in Nottoway Parish. . .Watson's line. Witnesses: David Craford, James Wade and Thomas Taylor. Deed book 4 pages 385-387 Same -

29.

1752

Tays.

1818-5-5

Street 1

3

25 Jun. Samuel & Hezekiah Yarbrough of Amelia Co, Nottoway Parish, Planters, sell to Gabriel Towlkes of St. Martins Parish, Hanover County; 150 pounds; 400 acres on Little Nottoway River; land patented by Samuel, William, Hezekiah & Moses Yarbrough on 1 Jun 1746. Sarah, wife of Samuel, relinquishes right of dower. Wits: David Craford; James Wade, James Taylor. Bk 4, pp. 395-397 335

1752

3

· Cash.

ATTEN.

10. C. 1.

. 251

17.5 .

Same -

1.2

n 2

1. 2. 52 DEATOTO June Court. Samuel and Hezekiah Yarbrough presented and acknowledged their deed with livery and Seizen endorsed to John Folks, Sarah the wife of sd Samuel being privately examined and voluntarily 3,92 assenting therein relinquished her right of Dower in the land conveyed by the said which is ordered to be recorded. Court Order Contra - Ch Book 3, 1751-55, p. 53 and white the tak

235

NAME BOLL

12 tot as

(AMELIA COUNTY, VIRGINIA)

1749 21 Jul. Inventory of estate of William Yarbrough, Jr. Eenj. Bullington, John Smith & John Nance appraisers. Samuel Yarbrough, Administrator.

1749 20 Oct. Indenture between Joshua Yarbrouch of Amelia County & Richard Stoves of Amelia Co. Joshua received 20 pounds for 400 acres on Whetstone Creek on the Fork of Nottoway; Thos. Yarbrough's corner. Joshua's wife Sarah relinguishes right of dower. Deed Bk 3, p 295.

1750

30 Oct. Indenture - Thomas Yarbrough of Nottaway, Jeff Wallace of Same, 45 pounds; 200 acres, Peter's Creek. Said Thomas Y formerly lived on part of 100 acres granted to him by patent 27 Sep 1745; adj. John Yarbrough tract. Charles Irby one of witnesses. BK 5, p 141.

1751

22 Nov. Indenture. Samuel Bumpass of Province of North Carolina sells to David Zachary of the County of Orange (NC) a tract of land in Amelia Co, Va; 400 acres on south side Little Nottaway River. Patent granted to Robert Bumpas, father of Samuel Bumpass on 15 Dec 1749. Wit: Samuel Yarbrough. Amelia Co Deed Book ____, P

(Note: 1755 - Crange Co, NC Tax list - Samuel, Robert & John Eumpas shown as heads of households)

1752

25 Jun. Samuel & Hezekiah Yarbrough of Amelia Co, Nottoway Parish, planters, sell to Gabriel Fowlkes of St. Martins Parish, Hanover County, 105 pounds, 400 acres on Little Nottoway River; land patented by Samuel, William, Hezekiah & Moses Yarbrough on 1 June 1746. Sarah, wife of Samuel, relinguishes right of dower.

AMELIA COUNTY, VIRGINIA 25 June Samael & Negekich 2. g. appelia of Milloway Purel plantes In Haterel towher June g It martine faunt and Honor fo. In 105-lac 1.752. 1752(?) Thos Yarbrough, Jr. on the jury. OB 3, p. 94. a Tang. Deed from Phillip Pledger & amelia to Thickael 1752. Hallond & Goschland for 230 lb ; 865 acres in Jord & Molloway Renew on Saich alle of Hetele nelloway - lines y Thilling Crenchow, Pelo Benford, John nance, Thomas yashraugh to Samuel South DB 4 P. 437 1753 Hezekiah and Samuel Yarbrough to Gabriel Fowlkes, Jr. (Index) Spine Thomas Yarbrough to John Yarbrough. DB 4, p. 493 Slow for 200 anie coute side Petere Creek - Hullpark kine iles is line - juins nances corner . It herry fort & 600 acree manted to said Shames yorkerwyh low by palent 20 Left 1745 1753 Wilnesses: Richard time, Henry yardrough & Majer Thillis Reed Boah & Roya 486 - \$55 10.000 Thomas Yarbrough Sr., Parish of Nottoway, Amelia County, to in Atman Madauene Thomas Yarbrough, Jr. of same, 200 acres in Amelia Co. Wits:) (under Jan Richard Stone, Henry Yarbrough, Mai Wolling For Wits:) (under Jan to Thomas y. Jan? 1753 own line to Richard Stindaline ? Fed. Themas Yarbrough Nichard Elles, Somuel Jordon 1723 Cruspin Shelton & Cha Intry witnessed doid to boo awagnated to Jain militale to James Claibance 70 la 255 A. Cand Shomas y Seri wife and Daib Brek 4 P. 486 Oct. Yarbrough's Negro Judged -- Deriah belonging to Henry 1753 Yarbrough adjudged to be 13 years old. OB 3, p 141. 30 Oct Themes yarkingto to Jeff Wallace to law ; 200 A on hath 1753 sides feltie Creek keing the lands and plantation whereas the said Themes of famerly did line i pat ga liest g 600 and grenter him by pelent 20 Sont 1745 by westy by a new mached line g thomas of fr. - Euclishy ty a mached line of Janh 3 7. 45. by the lines mentioned 4 Mar. Hezekiah Yarbrough Will. Prov. 27 Jun 1754. Names sister in the

Priscilla Yarbrough; Leaves brother Moses Yarbrough tract "I live on" and his right to a tract of land lying on the fork of the Nottoway. Exr: Moses Yarbrough, brother. Wits: John Smith, Henry Yarbrough & Richard Holt. WB 1, p 107

Palant

recorded

urtnesse

Book 5 P. 141-14 3

Cha Suby

24 Jan 1754

1754*

Bank 4 P. 395-397 1752. 25 June same as hefere only & large. 150 la. 400 R Beginning as corner maple on the reve of F so up thede rever as it meanders & Bumpase Corner beach a G there W? 23 nº 204 Pales along Bumpasses line to a corner at It there to a white oak there to a afore corner as & thence East 23 no 92 piles to a corner red oak soplin at I there So 34 to Et 180 pales to a Corner white oak at V trance across to the shink white oak at E Strene & 1sh station It heing fart g troit 9 Lont patented containing 1372 aun palested ale I Sand Win Derehich & Mosio The acoung date I fust day dene 1744

Same Wilnews

Lami Bending Raragraph indusing Surahs reling her lower

Whit Bout 7 387 1752 - 25 June. Samuel & Hegekiah Zjackrough glemelia This Inlentare this the 25 th day gotene in the 200 Lord 1000 700 and 52 Between Samuel & Heyekish 24- gam. Co. in Collony v Va. & nottoway Pr., planters vone 6 I Gabriel Foulkes Jun' of the St Mortins Parish and Co. g planower and Collony aforesaid, planter grad. Thitnesseth Pary Samuel & Heg. y. fa I - al v - a one hundred and qui los current money & Dra. to us in hand pe & & Habriel Fawlhes for the Lealing and Delineny go preparts & recept where of we ? I same and H. M. dath hereby acknowledge Hith grin granied tragained sall and confirmed to by these a pully freely died absolutely que grant conney & Confirm ento o Sakiel . Foulkes his deis & asigns graver a Certain Tract or parcel of land lying + theiry in nollaway Parish & co. april containing by E simation Jour hindred acres - a less lying on & site of Futte Nelloway Kiner Beginning at a white lake on the line from there crossing I rever A . Conter gum as the letter I on the bank there from there as it meanders to

a corner Hickory at & Theme North 4 W to4 pole to thatsons line at the letter L'étre along his line cast 26 Si. 42 piles to his corner red oak at m there Et 64 poles to the corner at N thence N-29 East 22 Pilles to his corner at O thence back 29 poles to this corner white oak at P. ltone A 65 poles to his comer dechory at 2 East 12 no 60 Pales to his Corner in the line of R. there & 25 Least 252 Pales to agreed corner at & share to a new marked White Och theme stract array the Rener to the first station. Logether with all + kingular Woods & underwoods, Orchards, garden ways + prets + prisages waters and water courses with a put I an mines & minerale to the same helonging the a clear from no the said Samuel & Hen of our Hens Eyer or admin & unto the ed & Jacoby ches Heis & assigns yorener fue & Clear from all gifts grant hungains, dales, leaves migs Jointers dowers judgments excepting the majority Furtments and the restrictions therein mentioned in his majesties patent fullermore the so Samil & Hey of you to their theirs & As or admine doth comment promise & growt & I with the set bateriel families his heirs & arrives


P. 387 more on A. + 7 Deed - memoranhum that perceable & quiet Passession with Tynery + Seisen 3 the within mentioned land & premises was by the Rd Sama A H y. later & delinered to the within normed Gabriel Jawlhe. Jun. Contin according to the format effect of the withen dod this 25th day fine 1752 Samuel y. Ser David Crafed + 4. See former Wade James Jaifa June 25 th 1752 received of the within the mentioned Sabriel Jawlke - Juni one kunlied I fill pound current money of la the

Read by & yra. at a court held for andia to. The 25th day of June 1752 St 7 7. preventer a ock. el their deed with living seison & recapt & Salid Fulles & ordered to be recorded Sorah the waye g Samuel relinquished his right of bower in lite April Consigned by The said deed Jamuel Call C.

Consideration money within montoried

thative the ed Same & Henry the 27: have good right full power & lowful authority to sell Convey & Confirm therefore ad lond & premuses with then and energy of them appurtenence into the Subriel Fouches His Heirs & assigns forever according to los true Intent & meaning 9 these present + thay it shall a may be lawful For the said Galeriel Farvelhes his theirs + assigns to enter into presence and enjoy the A land & premies without any manner g houkle is molectation g us the id Somil + Hey & y. our Heirs, Ex 10 or asma " a any other person a paraons whatevener & the sol will warent & secure & defend from we are heir, Eles & alm no any other paron or persons whatever I will any other deed it beeds if Conveyance to make as his Countin Learned in the law shall reasonably denie advise or require In Wilnes takenog the parties to those presents have here winto set their hands + appiped liter seals the bay + exac about written & signed realed & delined Samuel yachrough tel David Croford Herekich Zpiling and James 24 ade Shomas Taylor

494 Back 4 P. 493 -This dond - - -8 lay June 1753 & Thomas yorkrough Sear g Prush of nettoway + 6 g am. g one Rt & John y. of same of riher Dt. 5 the current money of Da. . - one certain Tract on parcel & Land Containing two hundred aver in am. Co: m 2. sede y peters Crah. I kunsed tas followeth Beginning at a corner pruch white oak Shene S. E. faty-mile Palos to Hubard and dire direne along his line &. 17 Segue, n. one h. + 46 pales to Elles's line, thence along his fine n. 2434 poles to his corner 11. Cak on Peters Creek Strence up Peters Creek as it meanders to John Nances Corner Redou There my a dending kine to the beginning it here a git & 600 and granted & the set thomas Z. lenr. by Patent heaving Date the Iwentieth day y Sept me tented senen hundrend & forty quie Thomas Zarbrough feel Signed Scilich + Deleaved in Resents J Richardone no wife relengusting Domin Henry Garbrough Mapa much Theles 2 abbilions majer



Back 3 9.154 - 156

1754 23 may moses yorbrough & nottoway ametica Plainter Salerel touches sime + John + fulkes z It menting Paren of Danonec to: 210 las. all this Doct of land containing Tooocles in am co on nottoway Ri. weng Part of a palent ghanted Dam'l W.m. Henry. Imoses 5 June 1746 on hoth andis of Sutter new any River & malloup Creek & Bumpostis aner . Watson's fline Crispin Shilton Rechard Balenie (Bataber) Boaker Edward Thireatt

in white

recorded 3 may 1754

Bark 5 \$ 141-143

1753 20 oct Thomas yourseigh of Nelloway Parish an Co h Jeff wallace of lame for 45 las 200A heinig let in the Parish of nottoway + Co gamelia & on bolk sides of Peters Creek berconling 200 acres he the same more a law being the land + plantation whereon the ed thomas y. Formedy did line & pad 7 a tract of \$ 00. acres granted him by Palent 20 Sept 17 +5 & Kenned wedly by a new morbed Sine & Thomas yorkoough Jun & Easterty by a marked line of John zor north & south they

Thom " Zorbrough deal

uulneses : Cha Sabey William Prostor Thill m titzganiald

recorded 24 Jan 154

2 memos but no relengushment James Euring wit a deep on poge 144. Samuel Eury Bash 5 Hampton Halt P. 147 3 some I John Chieren 152


amelia Co.

Jew Inderf to Deeds Grantees S-3 1734_ Julmo. 01000 Reel 27


Brok Page all seeds Yarbrough, John from Shames Yarbrough 1753 4-493 4-517 1753 1. Thomas Jr. from Thomas 5-433 1756 Samuel Greebough eld " moses " Denry John Sampton 8-692 1765 " Thomas alextr Ershine 9-70 1268 12-128 " William . John Thinn 1773 14-30 " archited W. Watson ----

Grantas Deets

page Birk Jarboreugh Joshus to Richard Slones 1749 Garbrough Dezekich + Samuel to Dabriel Foulkes & 1752 295 3 4-385 11 11 h " (nop) 1752 4 395 Thomas to John yarbrough 4 493 1753 4 517 1753 These to Thomas yorkrough &. 5 141 Thom to Jeff thallace 1754 5 154 1754 Moses to Dahrel Fourthes stal 5 343 Botty & John to James May 1755 5 433 Samuel & Sarah to Messes Yarborgh 11 4 & Hugh Chambers 1756 6 275 1758 7 321 Henry & Mathe to William Jennings 1760



7-689 Samuel + Sarah to William George 1762 11-144 Henry & mayer Bramfield 1920 -. 11 - 268 Sarah & theleison to George Walton M71 aichde to 2 m Jenning 1223 12 -166 William to alegander Gray 1724 13 -75 Yarbrough etil arche to Joseph Motley 1775 13-121 Erchil + an to Marston Iron 1776 13-289 Arche to William Bell - 1728 14-289



AMELIA COUNTY, VIRGINIA

1754

24 Thomas Yarbrough to Jeff Wallace recorded 20. 50 143

1754

1754

April Court. Yarbrough to Wallis Deed. A deed of land from Thomas Yarbrough to Jeffery Wallace is further proved by the oaths of Will Proctor and Wm Fitzgerald and ordered to be recorded. OB 3, p. 161

22 May Richard Austron to James anderson 201 1/2 acres Lynning Jahrenbrocerner Schiteback hy a front in Zjackrough line -- Jahowish Jones line -- Ellis line -- Major Walties Corner to Cabinie is line to Zarassighs kine - Boah 5 . 288

1754


23 May. Indenture between Moses Yarbrough and Gabriel Fowlkes of Amelia County and John Fowlkes of Hanover Co; 210 pounds; 800 acres on Nottoway River being part of a patent granted to Samuel, William Hezekiah & Moses Yarbrough 5 Jun 1746. Wits: Crispin Shelton, Richard Holsher - Booker, Edmund Thwaitt (?). Book 5, p. 154

1754

May Court. A deed was produced and acknowledged from Moses Yarbrough to Gabriel Folks and ordered to be recorded. OB 3, p. 176.

1754

27 Jun. The last will and testament of Hezekiah Yarbrough, dec'd was presented in court by Moses Yarbrough, the executor therein named, who made oath thereto according to law and the same being proved by the oath of Richard Holt and Henry Yarbrough two of the witnesses thereto who swore they believed the dec'd at the time of making his will was in perfect sence and memory. On the motion of the said Moses Yarbrough certificate is granted him for obtaining a probate in due form. No bond or security being required of him by the court. Thomas Yarbrough, Edward Robertson, Robert Rowland and Nathaniel Robinson or any three of them being first sworn to appraise the slaves of the said Hezekiah Yarborough, dec'd and return the same to the court. OB 3, p. 179.



1754* 4 Mar. Hezekiah Yarbrough Will. Pro 27 Jun 1754. Names sister Priscilla Yarbrough; Leaves brother Moses Yarbrough tract "I live on" & his right to a tract of land lying on the fork of the Nottoway. Exr: Moses Yarbrough, brother. Wits: John Smith, Henry Yarbrough & Richard Holt. WBL, P 107

1754 23 May. Indenture between Modes Yarbrough and Gabriel Fowlkes of Amelia Co and John Fowlkes of Hanover Co; 210 pounds; 800 acres on Nottoway River being part of a patent granted to Samuel, William, Hezekiah & Moses Yarbrough 5 Jun 1746. Book 5, P 154

1755

28 Mar. Indenture between John and Betty Yarbrough of North Carolina and James May of Amelia Co, VA; 37 pounds; 200 acres Nottoway Parish, south side Peters Creek, lower part 600 acres granted to Thomas Yarbrough by Patent 20 Sep 1745 and conveyed by him to John Yarbrough; adj. John Nance, Michael Hollard (Hubbard?) & Jeff Wallace. Book _, P ____

1755*

10 Sep. William Yarbrough; 378 acres south side of south fork of Little Nottaway River; Dyer's-now Pains-Corner; James Hudson's corner; Thomas Ellis's line; Fumpas's corner. PB 31, p 660.

16 mit. James Huden to alere Bates the one in yadamp

-

1755

line is Themes Spectrup witnessed deed holes delien then the formul Jorder 3 Mar. Moses Yarborough will. Fro 22 Apr 1756. Leaves Sister Priscilla Yarbrough all his lands and estate. Sister


Priscilla is executrix. Wits: Thomas Yarbrough; Richard

Stones & Henry Yarbrough. WB1, p 119.

1756*

1756

22 Apr. Samuel Yarborough & wife, Sarah, 250 acres, Nottoway Parish, North side Little Nottoway River; upper part of 400 acres granted to William Yarborough, deceased, by patent 10 Jun 1740, selling to Moses Yarborough. DB5, p 23




Juger Brack 1 - 1735 - 1746 Sent 25 1739 checked Page Yashro and surveyor - 76 William Garbio appointed sproveyory & a road to be cleared from the fead of Junes anderers road to the head of Cald Water run upon the redge between nottoway and the Langereta' the persons to diction the some Henry yarais christs Robertion tr. Edors & Rabertion Pak Powlend and Richard your. J 49, 56 66, 82, 91, 107, (16) 137, 153 361 Riber Backs I.A uninder Port & not uchele 13 unnumber Duly Court 747 Thos yurkrough on Jury # ang court 1747 fury-Henry yarkrough the yarkrough Thm Yarkrough on the amether bage

42m

French

P. 155 Jahn michiles plt) unital rall Thomas zarbrough dept saith in monorith futures & cleft not quelly Come touch attornes / monner & fum as the plt ag to him hoth complained & of this he putteth himself you the country & the CX lihewise & the trial is referred to the next mut 161 John Richeles Thomas Zentrogh But he dismined & that by pay unto plt his costs etcept a lawyers fre

Samuel's Sauch to Hugh Chemaero 1758 Copula 1758. 20 km. Samuel & Sarah his wife P. g Holling + Co amelre & Hugh Chembers g P. g Raleigh J Same &. 60 hounds Ord Certain Land Cont. 1500000 more y ben bounds notway P. on n. site of Letter Way Rich lying in notway P. on n. site of Letter way Rich lying in notway P. on n. site of Letter way Rich thousaged as follows Beig. at Corner Sycamore + white Oak on rever kelow upper falls - Evenee north 25 deques West 300 pole to a Corner white oak ibere what to Cald Water Pun Chemi town Cold Water Run as it menness to the rever thore down the uner us it meanders to the Thim deginning it heiry part of 400 oeres granted to Them yarkrough decensed hip patent hearing date the Samuel Tystroigh Seal 10 bay & June 1740 27 april Prove in court. m witness 75 Stone



(AMELIA CO, VIRGINIA)

(Note: Check Deed Book 5, p 23. Moses Y's will is probated 22 Apr 1756, so Samuel & Sarah can't be selling him land.) Mote by P. & Sill and the deed later - my index her the year as 1756 but no day or month the page number is 433 instead of 23.

1756

18 May. Percilla Yarbrough marries James Jeter, John Jeter is bondsman

1758. Just touthe of amelia co to Sam'h thompson glantine to. x 00 acces

19 May. Matthew Wallace inventory. Thomas Yarbrough, Henry 1759 Yarbrough and James Jeter appraisers. WE 1, p 149-50.

1760 19 Sep. Benj. Kimball to Henry Yarbro of Virginia, 320 acres of land in Granville Co., NC. Deed Book D, p 178.

1760 25 Sep. Henry Yarborough & wife, Martha, Parish of Nottowav, Co of Amelia sell to William Jennings of Fanover Co., Va 604 acres, both sides of Little Nottway, to James Jeters' line, part of patent of 800 acres granted to Fenry Yarbrouch & Thomas Yarbrough 10 Jun 1740 and to Henry Yarbrouch by patent 20 Sep 1745. DE 7, p 321.

1760 2 Dec. Thomas Yarbrough & wife, Hannah, Amelia Co., Va sold to William Sammon. See Lunenburg Co Va deeds.

1760* 21 Dec. Samuel Jurden Will, Parrish of Nctoway, Amelia Co, "sick & weak. Pro 26 Feb 1761. Names sons: Samuel, William; dau: Hannah Yearbrough; grandson Edward-son of Samuel; grandson Samuel-son of William. WE 1, p 190

1763 May. Liddal Bacon & Richard Clough, executors Of Samuel Jordan, dec'd, deft v. Thomas Yarborrough & Hannah, his wife, Plts. OB __, P ____ 1765 on poch

1769

25 Feb. William Jennings of Amelia Co. to John Fowlkes 54 acres lying on north eide of Tittle Matteren nime -3' '-i-- mina

John Hampton & Mary his wife of amelia & to 1765,20 oct-Henry Zonbrough & some 100 orces lying on seeling of Sandy Cuck affairing lands of Sames Lea, Mm Farley, John Johnson, John Forley, John Borbard Thomas Sewell being all The remaining land belonging to John Hampton in afressid Co. John Wamplon decorded 24 let 1765 Book 8 P. 682

Ver Book 9 Page 70 Thomas Uf. from alley 18 Och 1766 alexander Enchine amelia Co. To Thomas 24. of some 60lte 400 acres in am. Co. on heady Abelitone Creek in Jak & Nottoway - Leginning ar Caldenys Callinese ' corned Juskey Oak ... -- to Thomas yarbrough Seniors Corner red Bak, Cherce west to Thomas y: Juniors corner colute oak. Chenel west to Thomas y: Juniors corner colute oak. Chenel along Caliners line S. J. Reginning which said 400 acres was granled to Joshua Zarkrough by Patent bearing date of 20 Jan. 1747 from him conveyed to Richard Stone coke Conveyed it to the adom normed alerander Erskine by deed hearing date 20 mm. 1758 & now conveyed by the alexander Ersine to aley & Exstend IS) aforesand thomas Zy.

In Preserve & us Joston Zarkragh Jumes Smith yerdrough Thomas Jones recorded 27 nov 1766



Ver Back 9 Page 70 Themas 24. from alley 180ch 1766 alexander Enchine amelia Co. To Thomas y. of some 60lts 400 acres in am. Co. on head g Abelstone Creek in Jak & Nottoway - Leginning as Calling Callinese ' corned Junkey Oak. -- to Thomes yarbiough Seriors Corner red Cak, Cherel Thomes yarbiough Juniors corner weeks west to Thomas y. Junios corner colute och. Cherd west to Thomas y. J. Keginning which said 400 acres was granled to Jashua Zaskweigh by Patent bearing date of 20 Jon. 1747 from him conveyed to Richard flone conveyed it to the adom normed alerander Erskine by deed hearing date 20 mm. 1758 & now conveyed by the alexander Ersine to aforesand thomas Zy. aley & Exshine IS)

In Preserve & lis Joston Zarkragh Jumes Smith yerdrough Thomas Jons recorded 27 nov 1766

John Alempton & Mary his wife of amelia & Zi 1765,20 oct Henry Eperstrough & some 100 orcas lying on salling I Sandy Cuck aljoining lands of James Lea, Am Farley, John Johnson, John Farley, John Barbard Thomas Sowell being all The remaining land belonging to John Hampton in agreed to. Jehn Wamplon decorded 24 Det 1765 Book 8 P. 682

and the second states and the second states and the

The set will be a set of the set of the set of the set of the set

the second states and the second states and the

(AMELIA CO, VIRGINIA)

(Note: Check Deed Book 5, p 23. Moses Y's will is probated 22 Apr 1756, so Samuel & Sarah can't be selling him land.) Mote by I. & Sill back the deed later - My index the the year as 1756 hat me day or month the page number is 433 instead of 23.

1756

18 May. Percilla Yarbrough marries James Jeter, John Jeter is bondsman

1758. Just touthe of amelia co to Sam'h thompson glantine Co. x 00 and= on shalk with nottoway Ri beginning it 2 Jackweigh Corner

1759 19 May. Matthew Wallace inventory. Thomas Yarbrough, Henry Yarbrough and James Jeter appraisers. WE 1, p 149-50.

1760

19 Sep. Benj. Kimball to Fenry Yarbro of Virginia, 320 acres of land in Granville Co., NC. Deed Book D, p 178.

1760

25 Sep. Henry Yarborough & wife, Martha, Parish of Nottoway, Co of Amelia sell to William Jennings of Fanover Co., Va 604 acres, both sides of Little Nottway, to James Jeters' line, part of patent of 800 acres granted to Henry Yarbrouch & Thomas Yarbrough 10 Jun 1740 and to Henry Yarbrouch by patent 20 Sep 1745. DE 7, p 321.

1760 2 Dec. Thomas Yarbrough & wife, Hannah, Amelia Co., Va sold to William Sammon. See Lunenburg Co Va deeds.

1760*

21 Dec. Samuel Jurden Will, Parrish of Nctoway, Amelia Co, "sick & weak. Pro 26 Feb 1761. Names sons: Samuel, William; dau: Hannah Yearbrough; grandson Edward-son of Samuel; grandson Samuel-son of William. WB 1, p 190

1763 May. Liddal Bacon & Richard Clough, executors Of Samuel Jordan, dec'd, deft v. Thomas Yarborrough & Hannah, his wife, Plts. OB ____, p ____
1765 m ford

1769

25 Feb. William Jennings of Amelia Co. to John Fowlkes 54 acres

Samuel & Sauch to Hugh Chemaero 1758 Cepier 1758. 20 km. Samuel & Sarah his wife P. g Holling + Co. amelra & Hugh Chambers 3 P. J. Raleigh J. Same G. 60 pounds Ordertain land Cont. 1500ws more y less lying in nouway P. on n. sile of Sytelle Nottoway Rive I hoursel as follows Beg. at Corner Sycemore & uchile Oak on rever delow upper falls - Evence north 25 degrees West 300 pole to a corner white oak itere what to Cald Water Pun Chemer down Cold Water Run as it meanders to the rever lævee down eta uner sø it meanders ti eta Degenning it heizy pert og 1000 oores granted te Mm Yarkrough decensed hip patient hearing date a Samuel Tystroigh Seal 10 bay & June 1740 27 april proced in court. no witness 75 Stone

P. 155 John michiles plt) Enerthe Thomas youbrough dept saith guilty Come toch attornes manner & fum as the plt ag to him hath complained & of this he putteth himself you the country & the CX likewie & the triel is referred to the next mut 161 John Richeles Shomes Zinto ogh But he dismissed & that beft pay unto plt his costs etcept a lawyers fil

Quer Boak 1 - 1735 - 1746 Sent 25 1739 chectical Page Yashro and surveyor - 76 Welliam Garbio appointed sporveyory & a road to be cleared from the fead of Junes anderers road to the head of Cald Water run upon the redge between nottoway and the Langereta' the proops to the some Henry yarais christo: Robertion tr. Edno Robertion Pak Powlend and Richard Your 137,153 361 Riber Briks I.A. uninsufel forh & not uchele 13 /1746-1757 some party Ryes go funnumlieved I July Court 1747 Thas yurkrough on Jury Pr ang court 1747 Jury - Henry yarkrough The yarkrough Thm Zparlerough on the amether dage

Yen

P.

1754* 4 Mar. Hezekiah Yarbrough Will. Pro 27 Jun 1754. Names sister Priscilla Yarbrough; Leaves brother Moses Yarbrough tract "I live on" & his right to a tract of land lying on the fork of the Nottoway. Exr: Moses Yarbrough, brother. Wits: John Smith, Henry Yarbrough & Richard Holt. WB1, P 107

1754 23 May. Indenture between Moses Yarbrough and Gabriel Fowlkes of Amelia Co and John Fowlkes of Hanover Co; 210 pounds; 800 acres on Nottoway River being part of a patent granted to Samuel, William, Hezekiah & Moses Yarbrough 5 Jun 1746. Book 5, P 154

1755

28 Mar. Indenture between John and Betty Yarbrough of North Carolina and James May of Amelia Co, VA; 37 pounds; 200 acres Nottoway Parish, south side Peters Creek, lower part 600 acres granted to Thomas Yarbrough by Patent 20 Sep 1745 and conveyed by him to John Yarbrough; adj. John Nance, Michael Hollard (Hubbard?) & Jeff Wallace. Book , P

1755*

10 Sep. William Yarbrough; 378 acres south side of south fork of Little Nottaway River; Dyer's-now Pains-Corner; James Hudson's corner; Thomas Ellis's line; Fumpas's corner. PB 31, p 660. PB 31, p 660.

7755 1756* line nov themas spacescyle witnessed dead hotever deling them &

Jamuel Jordon J Mar. Moses Yarborough will. Fro 22 Apr 1756. Leaves Sister Priscilla Yarbrough all his lands and estate. Sister Priscilla is executrix. Wits: Thomas Yarbrough; Richard Stones & Henry Yarbrough. WB1, p 119.

1756

22 Apr. Samuel Yarborough & wife, Sarah, 250 acres, Nottoway Parish, North side Little Nottoway River; upper part of 400 acres granted to William Yarborough, deceased, by patent 10 Jun 1740, selling to Moses Yarborough. DB5, p 23

AMELIA COUNTY, VIRGINIA

1754

24/10

Thomas Yarbrough to Jeff Wallace received D. 50 143

1754

1754

April Court. Yarbrough to Wallis Deed. A deed of land from Thomas Yarbrough to Jeffery Wallace is further proved by the oaths of Will Proctor and Wm Fitzgerald and ordered to be recorded. OB 3, p. 161

22 May Richard Ausson to James anderson 201 's acres hymning Jahren Corner Ahiteback hy a fond in Gardrough line -- Jahoworislag Janes line -- Ellis line -- Major Halters Corner to Caberris is line to Zarassinghes line - Boah 5 288

1754

23 May. Indenture between Moses Yarbrough and Gabriel Fowlkes of Amelia County and John Fowlkes of Hanover Co; 210 pounds; 800 acres on Nottoway River being part of a patent granted to Samuel, William Hezekiah & Moses Yarbrough 5 Jun 1746. Wits: Crispin Shelton, Richard Holsher - Booker, Edmund Thwaitt (?). Book 5, p. 154

1754

May Court. A deed was produced and acknowledged from Moses Yarbrough to Gabriel Folks and ordered to be recorded. OB 3, p. 176.

1754

27 Jun. The last will and testament of Hezekiah Yarbrough, dec'd was presented in court by Moses Yarbrough, the executor therein named, who made oath thereto according to law and the same being proved by the oath of Richard Holt and Henry Yarbrough two of the witnesses thereto who swore they believed the dec'd at the time of making his will was in perfect sence and memory. On the motion of the said Moses Yarbrough certificate is granted him for obtaining a probate in due form. No bond or security being required of him by the court. Thomas Yarbrough, Edward Robertson, Robert Rowland and Nathaniel Robinson or any three of them being first sworn to appraise the slaves of the said Hezekiah Yarborough, dec'd and return the same to the court. OB 3, p. 179.

7-689 Samuel + Sarah to Thilliam George 1762 11-144 Henry & mayor Brumfield 1720 Sarah & William to Deage Walton MI . 11 - 268 aichde to the finning 1223 12 -166 William to alexander Fray 1724 13 -75-Yarbrough etil arche to Joseph Thotley 1775 13-121 arched to Marston Fron 1776 13-289 Arched to William Bell - 1778 14-289

amelia Co.

Yew Inderf to Deeds Grantees S-3 1734_ 71 m. 01000 Red 27

Book Payl all Aleds 1753 4-493 Yarbrough, John from Shomes Yarbrough 4-517 1753 Thomas & from Thomas " " Moses Samuel Greekoogh eld " Henry John Hampton " Thomas aletr Ershine 1756 5-433 8-692 1765 9-70 1268 " William John Thinn " Architised W. Watson 12-128 1773 14-30 ----.

Grantar Deets

Book Page . Garbrough Joshua to Richard Slones 1749 Garbrough Dezekich + Samuel to Gabriel Foulkes Jr. 1752 295 3 4-385 11 11 1 1 (nop) 1752 4 395 Thomas to John Yackrough 1753 4 493 1753 4 517 These to Thomas yourrough &. Thom to Jeff Thallace 5 141 1754 5 154 moses to Dahiel Fourthes stal 1754 5 343 Betty & John to James May 1755 5 433 Samuel & Sarah to Moses Yarbroyh U 4 & Hugh Chambers 1756 1758 6 275 7 321 Henry & Mathe to William Jennings 1760

Barl 5 \$ 141-143

1753 20 oct Thomas yourseigh of holloway Parch am -Co h Jeff Wallace of enne for 45 las 2007 being let in the Paush of nottoway + Co glamela + on with sides of Peters Creek herecontaing 200 acres by the same more a lax being the land + planteton whereon the 2d Thomas y. Formedy did line & pad of a track of 600. acres granted him by Palent 20 Sept 17 45 & Kennice wedly by a new morbed Sine & Thomas youldowyh Jun & Easterly Ay a marked line of John 2pr North & Routh Thy the fines mentioned in the palent

Thom " yorkrough deal

uulnesses : Cha Isby William Piotor Will m fitzganald

recorded 24 Jan noy

2 memos tuit no relinguishment

James Ewing Lames Ewing wit a deep on poge 144 Bash 5. Hampton Male P. 147 Joome I John Chilim 152

Back 5 9 154 - 156

1754 23 may moses yorbrough of nottoway ametica Planter Salerel touches sime + John 7 fulkes z It menting Paren og Hanoner Ed: 2/0 las. all that Don't g land containing Tooocles in am co on nottoway Ri. heng Part of a palent ghanted Dam'l Wim. Hen Amores 5 June 1746 on hoth andi, of Suite nettering River & mallings Creek & Bumposto June . Watson's fline Crispin Shilion Rechard Blenie (Balater) Boaker Edward Thireatt recorded 3 may 1754

ique

Book 4 P. 493 -494 g frush of nettoway + & g am. g the Rt. & John 4. of same of the Rt. 5 the current money of Da. .- one certain Tract & parel & Land Containing two hundred aver in am. Co: m. d. sedly places Crak. I hearded the followeth Beginning at a corner souch while oak Shene &. E. forty-mill Pales to Hukard line there along his line &. 17 Legue, M. on h. + 46 pales to Elles's line, Thence along his sine 11. 2434 poles to his corner il' can on Peters creek strence up Peters Creek as it meanders to John Mancele Corner Redoll These shy a develop fine to she beging it here a get & 600 and granted & the set thomas Zy. Senr. by Patent hearing Date the huntieth day y Sept one theretich senen hundrend & forty quie Thomas yarbrough heal Signed Scilich + Delines in Resents J. Richasettone Henry yardragh no wefe relengusking Down Mapa much Theles 2 additions majer

thative the ed Same & Heng the Zo: have good right full power & lowful authority to sell Convey & confirm therefore ad land & presures with then and energy of their appurtenences into the Sahriel Fouches this Heirs & assigns forever according to the true Intent & meaning g these present + they it shall a may be lawful for the said Galeriel Faralhes his theirs + assigns to enter into possession and enjoy the I hand & premies without any manner g houkle or molestation of us the to Somil + Hey h y. our Heirs, Ex 10 or asma " a any other person a persons whatevener & the sol will warent & secure & defend from the own heir, Eles & alm no any other prom or persons whatevere I will any other died is deeds y connegance to make as his Countin Learned in the law shall reasonably device advise or regime In Witnes takenog the parties to those presents have here winto set their hands & appike liter seals the kay & exai above written & signed realed & delineed Samuel yachrough Leal Hengekich Zarting and David Craford James 24 ade Shomas Taylor

P. 387 more on S. + 74 Leed . memorandum that percente & quiet Passession with General + Seeson 3 the within mentioned land & premises was by the ed Same + H y. later & delinered & the within normed Gabriel Jawlhe, Jun. Conten acartery to the format. Effect of the withen ded This 25th kay fine 175 2 Samuel y. Sent david Crafed 71 24- Sand James Wade James Jayon

June 25 th 1752 received of the within the mentioned Sabriel Jawlker tune one kunked I fill pound curient money of la the Consideration money within mentioned Reed by & ya

at a court held for andia to. The 25th day of June 1752 St 7 7. preventer a ack. el their deed with living & secon & recapt & Lawid Failher & ordered to be recorded Sorah the wye g Samuel relinquisted his right of bower in lite Fard Consigert by The sail deed James Call C.

a corner Hickory at & Thence Morth 4. We Tot poles to thatsons line at the letter L'étre along his line East 2 & Lo. 42 piles to his corner red oak at m there Et 64 poles to the camer at N thence N-29 East 22 Pills to his corner at O thence bach 29 poles to his corner white oak at P. ltone A 65 poles to his comer dechory at 2 East 12 no 60 Pales to his Corner in the line of R. there & 25 Geast 252 Pares to agreed corner at I shore to a new marked White Och theme stract array the Rener to the first station. Logether with all + kingular Woods & underwoods, Orchards, garden ways + Bults + prisages waters and water courses with a pert I an mines & minerale to the same helonging fue a clear from no the said Samuel & Key. Sf car Herr Exa radmen winto the ed & Fach this Heis & asagns yorener ful & clear from all "Jets grants transpiris dales, leaves migs Junters dowers pudgments exclutions and Incombrances whatsoever excepting the mysites Justments and the restrictions therein mentioned in his majesties potent fullermore the so Sam it & Hey in you is their theirs 44 as or admine doth convenent promise is growt to a with the set bateriel taulles, his heirs & arrises

2 307-301 What Brought 1752 - 25 June Samuel & Hegekiah Zjarkrough glemelia Co. This Inlenture this the 25 th day gotene in the 200 Lord 1000 700 and 52 Between Samuel & Heyekish 24- gam. Co. in Collony v Va. & nottoway Pr., planters vone & Jabriel Fewlkes Jun' of the St Mortins Parish and Co. g planoner and Collony aforesaid planter grove (Witnesseth P 2 1 y Samuel & Heg. 24. for I - M J no one hundred and que las current money & DVa. to us in hand pe & & Gabriel Fawlhes for the Lealing and Delineny go preparts & recept where of some and H. M. dath hereby acknowledge Hith given granied tragained sall and confirmed to by these a sully fully died absolutely gue grant convey & Confirm ento & Sakriel Foulkes his deis & asigns grever a Certain Track or parcel of land lying + theiry in nollaway Vansh & co. april containing they 6 simation Jour hindred acres - a less lying on & sile of Fitte Nelloway Kiner Beginning at a white lake on Theline from there crossing I rever A . Consir gum as the letter I on the book There from Thence as it meinders to

NEWTON COUNTY, GEORGIA

2

Book A 1822-35

William Yarbrough to Nancy Morris 28 Dec. 1830 p. 157

Marriages

OGLETHORPE COUNTY, GEORGIA

from Georgia Genealogist

John Yarborough to Nancy Raven 2-14-1807 Saley Yarbrough to Jesse Bowden 10-30-1808

1821 Frank Sattery & &A Ogletherpe Co., &A. 1821 Frank Sattery & A Ogletherpe Co., &A. Inhor Zparkrough (Lonens) Into the stanty John Zparkrough (Lonens) 190 6 stanton Theory " (Consumeries) 146 10 Dooly 1805 Deorgia Land Lattery aglettorpe Co. Let # Ping a Bunk county ambusse quebsangh 109 B aglethorpe Betsy & Sally (arphone) 91 James Garbrough 79 3 1820 Desigia Land Lattery by Lucas Joshua Zarbrough - Myricks milita Div . Landfort 52 Section 6 County & Irwin. Grantie: Ogletharpe Co.

PALUSKI CO, GA MARRIAGES

Pickney Yarbrough to Elvey Small July 29, 1824 Lewis Yarbrough to Martha Mills Dec. 10, 1818

-- from Jenkins

1820 Deargia Land Lettery by Succe. Guestie: Jewis Zjärkrough (eyden) Jahnstons militia Division Faluski a. Jarn, fat # 178 Section 17 County-Early Jurn, fat # 178 Section 17 County-Early Hilliam Zjärkrough - Jahnstons militia - Jot # 283 Jatin 1. County-Early 182. Rand Lattery of DA 14 Henry C me Lectur Randal Zjarbrough (Zjurkroughz) Lewis " French Paluski Co. 101 188 10 Lewis " Houston 13 Pinckrey " (D. metto) 93

PUTNAM COUNTY, GA.

from Georgia Genealogist

James Yarbrough to Mary B. Dixon 2-7-1814 solomized 2-8-14 by John J. Smith I. I. C.

Marriage Book A. p. 73

Sloppy Benjamin Yarborough to Magadaline Slppy 4-9-1815 by Richard Holmes M.G. Nabun Co.

.

1831 Fand Settery maitadie Sant tet # Siten cranty Edward Zpardrough (million) 39 13 Monne "" " " " 54 7 "

LAID OUT AS RANDOLPH IN 1807 AND CHANGED TO JASPER COUNTY IN 1812 Marriage Book A.

James Borough to Delilah Yarbrough 11-13-1817 by Clifford Woodroof, J. P.

p. 204 Joshua Yarborough to Susanna Yarborough by Clifford Woodroof, J. P 9-10-1820

Randalph Co Da Hall Brach B. (Inday) from Ba Den Meg. 1971 Harriel Yarbrough p104-105-Jane Yarbrough P. 79 Harrie & my arbrough 262 Miss Fannie 7 Zjurkrough 326 370-37/ CC Harbrough.

Geljan Co. 2A.

1821 Kattery JDA militie Lord. Shilliam Yarkrough (Edwards) 50 County Henry hard bet Section 7

RICHMOND CO. GA.

Hist Collection of Da Chapter Nat Soc. DAR. Anne Yarbrough to David Clarke 11-22-1832 Littleton Yarbrough to Elizabeth Beal 4-29-1788

from Georgia Gen. Magazine

Littleton b. 1765 married 20 Jan. 1790 to Martha Zachery in Richmond, Ga.

Thomas Yarbrough b. about 1760 married 19 Dec. 1785 to Temperance Walton. She was born 5 Mar. 1769. They were married Augusta, Richmond Co. Ga. Thomas was born in Prince Edward Co. Va.

Richmond County, Da. Early Marriage Records.

yarborengh, Levy Hamidton to Elizabeth Beid Dec 23, 1849. ", fyttleton to Elizabeth Beal-april 29, 1788

Hell of James Zackey - to wefe, Mary, daughter Bity, an M. m. dawy mary Juniley . apter decease y wyle, her life estate to go to Heleisin and James Zarbreugh, my grandsons, lowful some of Litcleton gardreugh. _ all children ! John, Hindpied Blacketone, James Zackry, and Mrm. Zachry, Mary Jinsley, Pelithel alame, Betty Zackry, and Martha Yaibrough. - Hist. Collection & Da. Chapt. Nat. Soc. & A.R. Valt

Hammond, Leray & wife Mary ann g&C Due 23, 1785th Gideon Bosher 3 Richmondlo. Ha 400 acres 9 Fittle Kichie Creek Anown as "Devils Bolling Green" alj. Micajah Zjarbrough, Um. Jarvin, Littleherry and John Yarbrough . from that Callicton (and

Screnen County

1807 Land Latien & Deorgia by Lucas. Scriver Manny Zjurkros Lat. 363, Dest 7 County 2.

Warren Co. Georgia

From Ga Gen Mag. p. 1745

Warren Co. Deed Book B page 56

Parks King and wife, Mary to John F. Flournay all of Warren County, Ga. 40 acres adjoining <u>Samuel Yarbrough</u> and Matthew Hubert. Dec. 11, 1799 Witnesses: Francis Flournay and Archibald Lacy.

1967 Ga Gen. Mag. P. 1616

Warren Co. Deed Book A p. 203

James Yarbrough of Wilkes Co. to James Golightly of same. Deed dated Nov. 22, 1792 for 185 acres in said county on Ogeecheee River adj. John Zackry, James Thueatt and Thomas Jones. Granted grantor in 1785. Wit. Formy Mitchell and H. Mitchell.

Deed Book A. P. 523 Warren Co.

Lewis Wright, Sheriff of Warren Co. to Samuel Yarbrough. Sheriff's deed dated May 17, 1799. . 300 acres on Ogeechee River adjoining John Cox and Stephen Bishop. Granted 1797 to W. M. Lucas, now dec'd and sold his property to satisfy judgment in favor of said Yarbrough. Witnesses: T. Persons, Sam'l Alexander, J. P.

Georgia Gen. Mag. 1967 Page 1505

Warren Co. Deed Book A. p. 11

Barbara Lucas and James Caldwell, Administrator of estate of William Lucas, dec'd administrator's bond dated May 13,=1796. Sureties: Samuel Yarbrough, Joseph Peavy.

Ga. Gen. Mag. 1969 p. 2235--Thomas Yarbrough

Warren Co. Deed Book B. Page 127

Stephen Mitchell of Liberty Co. to Ambrose Holliday of Warren County. Deed dated Oct. 15, 1801, conveying 750 acres in Warren County whereon the grantor formerly lived and whereon the grantee now lives and composed of the following tracts (1). . . . (2). . . . (3). . . . (4) 100 acres granted Thomas Yarbrough. Surveyed 27 Oct. 1783

P 2243 of Ga Gen. Mag. 1969

Samuel Yarbrough witnessed deed between Joshua Rae and wife, Sarah and William Heath & Thomas Dales all of Warren Co. Dated 31 Dec. 1801

Ga. Gen. Mag. 1968 P. 1833 Warren Co. Will Book B 1811-1825 P. 37

William Lowe of Halifax Co., N. C. Last will and testament dated Sept. 12, 1814. Probated in Warren Co. Ga May 6, 1816. Gives Nancy Yarborough (relationship, if any, not shown) the plantation whereon he then lived, with all his livestock, etc., also \$400 of his money in the hands of Kinchen Wheeless. Witnesses: William Anderson, Sarah Anderson, Mary Anderson.

1784 Hastungton Co., SA, Land Grants

Littleton & James Zarheagh.

1820 Thushington Co. &A Censue

Benjamin Harberough P. 77

1805 Georgia Fand Rattery Let # amprase Thanklough 109

Duzi a blick. country B. Washington BB 4

From Georgia 1790 Census Substitute

Joseph

Washington Co., Lang Grants

In	1784			
	Little	eton	Yarborough	2041
	James Yarborough		1238	
	James	Yarborough		2077

Baptist Daven Baptist Church Records from Washington and Hancock Counties Vol. I 1794-1841

110

Amanda Yarborough

Vol. II 1841-1856 Amandy Yarborough "ded"

WILKERSON COUNTY GA.

Marriage Book 0 1822-1828

P. 8 Joseph Yarbrough and Lucinda Ham issued 22 Dec. 1823 married 22 Dec. 1823 by John Hardy J.I.C. (only Yarbrough in the book and the only pre Civil War marriage book in the cold the cold of the book and the only pre Civil War marriage book in the cold of the cold of the book and the only pre Civil War marriage book in the cold of the cold of the book and the only pre Civil War marriage book in the cold of the cold of the cold of the book and the only pre Civil War marriage book in the cold of the co

1807 Georgia Kand Katting by Jucas Whethere Co. Jacoph Zy endrough Lat 244 hird 17 Co. 2.

1821 Fard Kattery of GA. Whitterson & reduce Couring Jacph Zyardreigh (Kettled 9 8 Henry nuille

List og perple in Wilkinson Co., Ga. 1825 from Sheythereliter Vel 67 James Yarborough Joseph Yarborough Thomas yerty :



Yarb(o)rough - Wilkes County, Georgia

Deed Book BB 1787-1789 (Index out of order)

On 27 May 1788 William Cunningham deeded to James Craig a tract granted to said Cunningham in 1787 adjoining William Phillips, General Pickens and JAMES YARBOROUGH

Deed Book DD, 1788-1799, pg. 33

21 Sep 1787 Charles Heard and wife Margit Heard conveyed to ARCHIBALD YARBROUGH 400 acres on Fishing Creek, the original grant issued 1784 to Charles Heard

Deed Book DD 1788-1789, pg. 14

30 Jan 1788 ARCHIBALD YARBROUGH and wife ANN YARBROUGH by deed to Sanders Walker 50 acres on Fishing Creek. Witnesses were: Jency Yarbrough & Archibald Yarbrough, Jr., and Jacob McClendon, all of Wilkes County, Ga.

*******************(1)

Thomas Yarbrough, Burke County, Ga

On Friday, July 30, 1784 the Governor signed the following grants:

Thos, Yarbrough - 100 acres in Burke County

Thomas Yarbrough - 100 acres in Burke County

On Tuesday, Sep 3, 1782 in Burke County, the petition of Thos. Yarbrough was read and considered; referred to the Hon. House of Assembly about the merchants of Savannah. Citizens asked that Thomas Yarborough be exempted from duty. The court agreed and asked that Yarborough find someone to serve in his stead.

 Revolutionary Records of Georgia Vol II 1778-1785 by Candler. 1908. pp. 685,686

Note that General Pickens adjoined James Yarbrough's land. Perhaps this is where we get the name "Pickens Yarbrough" who was named in honor of this neighbor.

WILKES COUNTY, GA.

The Wilkes County Papers 1773-1833

1790 Reuben De Jernett--note of debt to Reuben DeJernett and Buckner Harris signed by Archibald Yarborough and Richard Basley before Spencer Barkham 9 Jan. 1790

Grand Jury--1789 Archibald Yarbrough

James Williams, Plf

WILKES COUNTY EARLY RECORDS OF GEORGIA

Deed Book HH Wilkes County

John Templeton of Wilkes Co. to Edward Yarborough of Roan Co. N. C., 1590 acres on waters of Deep Creek. Feb. 15, 1789. Isham Mackey, Richard Moore, Test. Book HH page 102

Jeremiah Cloud to Archibald Yarborough 250 acres agreeable to a deed from Ezekiel Cloud to said Jeremiah Cloud Oct. 16, 1789. Oct. 24, 1789. Wilie Pope, Robt. Singleton, test. B. HH Page 92

Archibald Yarbrough to Nathaniel Durkie, bill of sale for slave, Philis, about 29 yrs. old with female child at breast. D. Hillhouse and Daniel Wagnon, test. Book HH Page 510

WILKES COUNTY, GA.

from Cronicles of Wilkes Co.

J. W. Yarbrough--Methodist preacher G. W. Yarbrough--elder after 1860 Smyrna Church of Wilkes Co. Walter Yarbrough, pastor of Smyrna Methodist Church 1877

WILKES COUNTY, GEORGIA

From Georgia 1790 Census Substitute

- 1785 Wilkes County, Georgia Tax List: James Yarbrough James Yarbrough
- 1783 Sept. 11 Inventory of Hugh Hammock, dec'd--Robert Killgore, Jas. Yerberry and P. Cunningham, appraisers. Sale Oct. 11, 1883

Deed Book CC 1787

- p. 33 Charles Heard and wife Marget to Archibald Yarbrough, 400 acres on Fishing Creek, Sept. 21, 1787. Original grant to Chas. 1784
- p. 14 Yarbrough, Archibald and wife Ann to Sanders Walker, 50 acres on Fishing Creek, Jan. 30, 1788. Jencey and Arch'd Yarbrough, Jr., Jacob McClendon, Test.

Wilkes Co., GA Estates

10/7/87 Judith Cook, Dec'd, Joseph Cook, administrator, A. Yarbrough, sec. \$300 bond.

Deed Book G G

- p. 303 Yarbrough, Archibald, boll of sale to Chas. Herd for slaves Aggy and Rhody, April 15, 1788
- p. 510 Yarbrough, Archibald, bill of sale to Nathaniel Durkie for slave Philis about 29 yrs. old with female child at breast.
- p. 92 Jeremiah Cloud to Archibald Yarborough 250 acres agreeable to a deed from Ezekiel Cloud to said Jeremiah Cloud, Oct. 16, 1789. Oct. 24, 1789
- p. 102 John Templeton of Wilkes To. to Edward Yarorough of Rowan Co., N. C. 1590 acres on waters of Deek (deer?) Creek Feb. 15, 1789.
- Hugh Hammock, dec'd, Inventory Sept 11, 1783. Robert Killgore, Jas Yerberry and P. Cunningham, appraisers. Sale Oct. 11, 1783

Remnant Tax Digest about 1790 Capt. Bishop's District Jas. Yarbrough 1 poll, 200 acres, Wilkes Co.

Capt. Autrey's Dist Jas Yarborough 1 poll, 200 acres, Wilkes Co.

From Georgia Gen. Mag. 1967, Vol. 7, p. 1616
Deed Book A, p. 203 Wilkes Co.
James Yarbrough, Wilkes Co. to James Galighrty, Nov. 22, 1792, 185
acres of said county on Ogeeshee River.

1794 Wilkes Co. Tax List Samuel Yarborough Williamson County, Ga.

Eliz Ann Yarbrough to Aaron Corheim 6 Mar. 1812 George Yarbroug to Willoughby S. West 15 Oct. 1822 Richard Yarbrough to Lavinia H. Pinkston 19 Mar. 1835 George Yarbrough b. 1792 married 2 June 1817 to Mary Boyce Morris

WILKES COUNTY

issued against said Offenders and cause them to be Brought before fetant of Genl Sessions to be dealt with according to Law. Stephen Heard, Foreman,

Erned indences in Behalf of the State. Lits McKinney, Thos Johnston, Joseph Scot Riden, Wm. Herd, George

tal, Bryan Ward, James McLean, Absalom Ford, Thomas Owins, Saran Wight (at Heard's Fort) Francis Giddings, and wife, Thomas Connels, Winon Palmer, Robert Hammet, John Pendal, Joseph Nail, John Bur-(1), Suml Payne, John Crutchfield, & James White.

Ordered by the Court

The the Grand & Pettit Jurors be discharged which was done accordnds.

Ordered by the Court

as all the Prisoners under Guard that is found Guilty Be Brought to & Bar. The Prisoners, found Guilty being brought to the Bar, when they and The following Sentence of Death by his Honor the Judge of the wart, To Wit,

has Bennefield to be taken from the Bar to the Guard from whence to same & on Friday, the Third day of September, betwixt the hours of to & Twelve Oclock is to be hanged by the Neck till Dead .--

Junes Mobley, Dread Wilder, Joshua Rials, Clement Yarbrough, Edmond Issary, John Watkins, William Crutchfield & John Young, To be taken the Bar to the Guard from whence they came, and on Monday the and day of September next betwixt the hours of Ten and Twelve Oclock me are to be hanged by the Neck till their bodies are Dead.

Ordered by the Court

that the Clerck Do transcribe and Amend this Docket as far as he sees www.away, and that he do Enter the same on a Book Provided for that Awyom.

Ordered

Thus The Court be Adjourned Till Court in Course at The Court House te mu County aforesd.

William Downs, Asst. J. Benj. Catchings, Asst. J. Absalom Bedell, Asst. J.

Ave

& Wanadue C. C.

Memorandum of Beef killed for the Public

Man ## 5 tus. of Corn to Alex. McDogal for use of Capt. Little's Station. 14 bas. Corn to John Laramore. 21/2 bus. to Mrs. Paxton, 11/2 bus. is Is:h. Lamar, 11/2 bus. to Stephen Heard.

EARLY RECORDS OF GEORGIA

strictest Scruting are of Opinion that the Said Dooly & Pickers as with an intent of serving their Country & therefore their conduct to hugh ly approved by us. Signed

By Stephen Heard, Foreman,

The Pettet Jury came into Court & Brought in their Verdict advised James Mobley for being Guilty of Treason against the State & a ing say all .-

Ordered by the Court

That Clement Yarbrough, John Watkins, William Crutchfield, John 1 wing and Edmond Downey, Prisoners be Brought to the Barr, Which was an cordingly done.

The said Prisoners was brought to the Bar & all Arraigned and thursday of the crimes set forth in the Bill of Indictment prefer'd against them They All Pleaded (The General Issue) Not Guilty- & put then a God & Their Country for Tryall. The pettet Jury was ordered to be to the which was Done accordingly for the Tryal of the Prisoners at the bas

George Dooly & John Leget was Sworn to give Evidence in Behall 4 State Against the Prisoners at the Barr.

The Witnesses being Sworn, Examined and Heard in the Presence of the Court & Jury, the Jury Retired. The Pettet Jury came into Court and Brought in their Verdict Against the Prisoners at the Bar, To Wa, De Jury is of the opinion that Clement Yarbrough, John Watkins, William Crutchfield, John Young & Edmond Downey is Guilty of Treason Va Re State, But Recommend Them to Mercy-and so they say all.

Order'd by the Court

That the Prisoners at the Bar be taken Back to the guard from stone they came, which was done accordingly.

Matthew Moor was caled into Court who entered into Recognization # One Thousand Pounds for his appearance at the next Court of Good & Terminer or Genl Sessions to be Holden in the County aforeaul is gow Evidence in Behalf of the State Vs. Absalom Thurman

The Grand Jury came into Court & Brought in the following Frommer ments, which was ordered to be entered as followeth :---

We the Grand Jury do Present as a greavance the Running at a pre-Thomas Waters, Henry Williams, John Oneal, Nicholas Smitt. deum Brooks, Senr on Savannah River, Samuel Caudle, Overton Perkina, Sime Shannon Sr. Thos. Stewart, Isaac Justice, Drury Manning, Joslas In George Nichols, William Nichols, Jesse Webb, Mark Whitaker, William Smith, Abraham Nordick, John Lang, Finnis Mendinghall, Mcan Inter Solomon Nusum Junr, Mark Williams, John Roberts, James Stever of William Delaney-whom we have cause to believe has acted in conjutation with and has aided abetted & assisted the British Troops & the Amount Enemies of the United States of America.

la tom We therefore Recommend to the Honble Atty Genl To

10

200

GFURGIA'S ROSIFR OF THE REVOLUTION

Certificates of service in the American Revolution on file at the Secretary of State's office in the capitol:

James Yarborough - Certificate of Elijah Clarke, Col., February 2, 1784. Petitioner prays 2872 acres in Washington County. Second certificate of Elijah Clarke, Col., September 8, 1784. Petitioner prays 2872 acres in Washington County. (2)

James Yarborough - Certificate of Samuel Jack, Col., Apr 24, 1784. Warrant 808. Second certificate of Elijah Clarke, Col., Sept. 8, 1784. Petitioner prays 2872 acres in Washington County. (3)

Littleton Yarborough - Certificate as a refugee soldier, James Jackson, Lt. Col., March 22, 1784. Petitioner prays bounty in Washington County. (4)

Thomas Yarborough - Certificate as a refugee soldier, Asa Emanuel, Col., April 7, 1784. Petitioner prays bounty in Washington County. (5)

William Yarborough - Certificate of E. Clarke, Col., June 24, 1784. Petitioner prays bounty in Franklin County. Second certificate as a refugee soldier, Flijah Clarke, Col., November 16, 1784. Warrant 1500. (6)

William Yarborough - Certificate of Elijah Clarke, Col., September 8, 1784. Petitioner prays bounty in Franklin County. (7)

William Yarborough - Certificate of Elijah Clarke, Col., January 1785. (8)

Bounty Surveys: LeConte List compiled 1911, William L. LeConte

James Yarborough 287; acres in Washington County bounded N. & W. vacant, F. by Shiffell, S. by Rutherford, lot 801. Warrant 1238, June 16, 1784 (9)

James Yarborough 2872 acres in Franklin County bounded 7. by Henry Nails, other sides vacant, cut by Broad River and Paynes Creek. Lot 802. Warrant 797, Sept 17, 1784. (10)

Thomas Yarbrough - 287; acres in Washington County bounded N. & W. vacant, E. by William Few, S. by Buffalo Creek. Survey 960, June 25, 1784. (11)

Soldiers, Widows of Revolutionary War in Cherokee Land Lottery: Rachael Yarbrough, District 5, Section 3, Moffett's District, in Muscogee County. (12)

Revolutionary Soldiers from 1827 Lottery lists: Lewis Yarbrough, 1827 lottery, Morgan County William Yarbrough, 1827 lottery, Morgan County (13)

WILL of WILLIAM YARBROUGH

In the name of God Amen I William Yarbrough of the County If Logan and State of Kentucky, being of perfect mind and memory, and knowing that it is appointed for all men once to die, no make and ordain this my last will and testament. And as touching such worldly estates wherewith it has pleased god to bless me in this life, I give, demise, and dispose of the same in the following manner and form.

First my will and desire is that all my just debts and fumeral expences [sio] be paid.

Secondly I leave to my brother Jeremiah Yarbrough the labour of my negro man Ben dureing $[si\sigma]$ of his life, and at his death, I give and bequeathe $[si\sigma]$ the said negro Ben to all my brother Jeremiah Yarbroughs children that may then be a live $[si\sigma]$ to them and there $[si\sigma]$ heirs for ever.

Thirdly I give and bequeathe [sic] to my nephew Benjamin "irbrough my shot gun, and my saddle and bridle to him and his heirs for ever.

Fourthly and lastly, I give and bequeathe [sic] to my Brother Jeremiah Yarbrough, whom I constitute, make and ordain, the sole Executor of this my last will and testament all the rest and ressidue [sic] of my estate both real and personal by him freely to be posses'd and enjoy'd. And I do hereby disallow revoke and disannul all and every other former Testaments. Wills, Legacies, bequests and Executons [sic] by me in any wise before named, Will'd and bequeathed, ratifying and confirting this and no other, to be my last will and testament, in witness whereof I have hereunto set my hand and seal, this tenth tay of July in the year of our Lord one thousand eight hundred and Eleven.

Logan Co., Kentucky WII: Book A, p.183.

Signed, Sealed published, pronounced, and declared by the Said William Yarbrough as his last will and testament in the

/s/ James Vance /s/ Henry Roberts /s/ Levi Roberts

/s/ William Yarbbrough (seal)

Logan County Ct

At a County Court held for Logan County on monday the 19th day of August 1811 the last will & Testament of W^M Yarbrough dec^d was produced in court by Jeremiah Yarbrough the executor therein named & proven by the oaths of Henry Roberts & Levi Roberts two subscribing witnesses thereto and ordered to be

> Teste Armistead Morehead, ck,c,c

> > 117)

SMITH COUNTY, TEXAS HISTORICAL NOTES

The First Court House of Smith County

"Volume A [Smith Co., Texas Deed Book], Pages 178, etc., dated July 7, 1851, states that a contract was entered into between Littleton Yarbrough and Justice Kolman, which provided that the said Yarbrough was to furnish materials for and build a brick courthouse in middle of the square and that the building should be so advanced on the first Monday in April A.D. 1852 as to enable the Supreme and District Courts to be held within said building during the Spring term of said Courts for the year 1852, for which the said Yarbrough was to receive the sum of nine thousand dollars for building this brick court-

"The cornerstone of this two-story, brick courthouse which formerly stood in the center of public square in Tyler was evidently laid on December 31, 1851."2

Albert Woldert, A History of Tyler and Smith County, Texas (San Antonio, The Naylor Company, 1948), pp. 16 & 17.

4 × + - +

Land Records

Military Warrants

In 1777 the western portion of Fincastle County, Virgir-a was set aside by the General Assembly of Virginia as Kentucka County. Later, in 1780, this territory was divided into three parts; Jefferson, Lincoln, and Fayette Counties, entered upcr. surveyed, and granted under the Virginia land laws of 1779. These laws provided that every soldier, sailor or marine at the end of the war was entitled to a grant of unappropriated lart. Of these grants, the following was one:²

Military Warrant No. 1730:

14

ue

d

14

đ

of

Warrantee: Charles Yarbrough, 8 September 1783 fcthree years as Lieutenant in the Virgitia Line.
Area: 2,666-2/3 acres.

Grants

Following statehood in 1792, acting under its own sover on authority, Kentucky began the allocation of its lands in 1793. The grants given up to 1856 were recorded in one group of resord books which have come to be known as the Old Kentucky Grants, an example of which follows:³

Old Kentucky Grant Book 10, p. 259: Warrantee: Jno. Yarbrough Location: Military Warrant, Survey of 25 December 1785. Watercourse: None. Area: 666-1/2 acres.

The most extensive group of Kentucky land records has become known as the County Court Orders. Under an act of the Kentucky General Assembly of 28 February 1835 each Kentucky County was given all the vacant and unappropriated land with

county was given all the vacant and unappropriated land with π . its boundary lying east and north of the Tennessee River. S.:-

sequently the counties granted this land. Such a grant fol-

E

0,

) 1

County Court Order Book 7, p. 124: Grantee: Henry Yarbrough, 25 August 1840. Location: Barren County. Watercourse: Barren Fork. Area: 80 acres.

Deeds

Many Kentucky deeds were also made during its early history. Dated from 1783 to 1907, these are found in the records of the Court of Appeals at Frankfort, the capital. They include the following:5

Court of Appeals Deed Book W. p. 361:

Grantor: Jno. Yarbrough of Nicholas County, 14 Sep-Watercourse: Tradewater. Area: 666-2/3 acres.

Of course, most deeds are found in the records of each county. One follows:6

Mason County, Kentucky Deed Book E, p. 199: Grantor: Joseph B. Ingram and wife Betsey and John Ingram and wife Susannah of Lunenburg County, Virginia, 18 October 1798. Grantee: Stokes Anderson of Mason County, Kentucky. Location: Speed's Entry of Thomas Collier Patent. Witnesses: Joseph Yarbrough, John Billup, Woodson [:ontinued on p.40]

GRANTOR INDEX TO DELEDS, ANSON CO., N. C.

4	GRANTOR	GRANTEE	DATE	Kind of Inst.	Book	page	Located
7	<pre>↓ Humphrey ↓ William</pre>	Joel Yarbrough Samuel Davis Shadrack Jacobs Daniel Young Richard Meanly Darling Allen Sr. Joshua Williams Archibald Ezell John Broadaway	Jan. 25, 175 Jan 22, 1759 June 5, 1761 Dec. 7, 1782 Mar. 28, 1786 Nov. 27, 1793 Nov. 1, 1800 Nov. 30, 1801 Nov. 1, 1800	7 deed "" "" ""	1 5 6 4 H C#2 A#2 A#2 A#2 A#2	278 49 205 158 45 312 55 342 504	Little River Pee Dee River Little River Lanes Creek Lanes Creek Lanes Creek Rocky River Adjoining Daniel Young Richardson Creek
	by Shrff. 4 "Humphrey,Sr 4 "James 4 "Asa 4 "Humphrey,Sr 4 "Lil 4 "Lil 4 "Lil 4 "Lee 4 "Lee	Thos. & Silas Mask William Hubbard John Freeman George Karaker George Caraker George Sigley George Carker	June 17, 1802 Feb. 27, 1802 Mar. 21, 1807 July 9, 1807 Nov. 20 Dec. 2, 1815 Dec. 7, 1815 April 25, 1808 Oct. 16, 1804	н н н н н	N&) P&Q P&Q R	83 269 403 404 120 121 157 349	Lick Branch granted 1791 Lanes Creek Cedar Branch Thompson Creek Sliding Branch Tocky River Lanes Creek Rocky River
	Wh. & wife Amon Wh. & wife Amon William William	George Carker Robt. N. Allen Robert Pistol Chas. Griffin Asa Trawick """" Ephraim Newson Frederick Staton """""	Jan. 15, 1823 Mar. 1, 1826 Aug. 26, 1826 Jan. 26, 1833 Jan. 29, 1833 Jan. 29, 1833 Jan. 23, 1333 Jan 1833 Nov. 30, 1838 Oct. 6, 1837	"""""	V X Y Y Z Z 11 11 4 11 4 11 4	22 341 143 390 5 36 45 45 40 65 71 71	Adjacent William Roul Cribs Creek Cribbs Creek Cribbs Creek Adj. Newson Lanes Creek
	K" Edmund A. Ku & wife E.A. & wife et al	Thos. J. Watkins . E. F. Avitt	Mar. 4, 1878 June 12, 1878	p. atty deed	20 4	03	Lanes Creek Adj. S. W. Cole

460

GRANIEE INDEX TO DEEDS OF ANSON CO., N. C.

	GRANT	EE .	GRANIOR	DATE	Kind Inst.	BOOK	PAGE	Located
Yar	brough,	Jas.	Jos Bowman Jo Jno Beverly	Oct. 2, 1		DSE F&G	262 1	Lanes Creek
+++++++++++++++++++++++++++++++++++++++	11 11 11 11 11 11 11 11 11	Wh. Humphrey,Sr. Davis Jas Wm Jas " Davis " Wm.	Benj. Smith State of N. C. Joshua Williams Zacheus Collins Wm Morris Stephen Trull State of N. C.	Jan. 15, April 19, Dec. 13, Nov. 11, Oct. 21, Oct. 10, Feb. 13, Jan. 21, Feb. 28, Mar. 22, Nov. 1, 1 Jan. 12,	1796 " 1798 " 1799 " 1799 " 1800 " 1801 Grant 1801 " 1801 " 1801 " 1801 " 1798 " 799 "	F&G F&G F&G F&G H&G	2 71 175 216 217 92 448 449 " 489 "	Lanes Creek Adj. Hezkiah Rorie Richardson Creek Cribbs Creek Lanes Creek Lanes Creek Jacks Creek Lanes Creek Lanes Creek Adj. Jas. Yarbrough Cribbs Creek Lightwood Branch
4 4	11 11	Asa Ambrose	Shrff. Henry Hill Humphrey Yarbrough Sr.	Dec. 8, 1	504 "	I GM ''	517 121 233	Thompson Creek Thompson Creek Lanes Creek
7++ 1 × × × 7	и п п п п п п п	Joel Richard " Alice? Elice Jonathan Humphrey Davis	Richard Yarbrough Jno. Sleveright "Jesse Bounds Jonathan Helms Shadrack Jacobs State of N. C. "Wh. Morris State of N.C.	Oct. 28, 1 Mar. 10, 1 Aug. 5 17 Aug. 6, 1 Oct. 14, 0 Oct. 24, 1 July 20, 1	1756 " : " 1761 " 61 " 761 " 1783 Grant 1786 " H 1785 deed	3#2 C#2	278 285 286 14 203 218 246 30 74	Little River Little River Little River Pee Dee River Pee Dee River Little River Lanes Creek Lanes Creek Cribbs Creek
** ** **	н н п п	Wm. Jas. Humphrey '' Jas	Jno Stanfill Wm Morris State of N.C. Mary Pool Thos Davis et al	Jan. 18, 1 April 17,	1797 " 797 Grant " 795 deed	B#2 D&E	436 455 93 127 128 235 255	Cribbs Creek Lick Branch Lanes Creek Adj Daniel Young Dutchmans Branch Rocky River Lanes Creek

. .

GRANIFE INDEX TO DEEDS OF ANSON CO., N. C.

		GRANTEE	GRANIOR		DATE:	KIND OF INST.	BOOK	PAGE	LOCATED
- Ya	arbr	ough, Amon	George Sigley	July	9, 1810	Deed	R	158	Rocky River
4	"	Amon & wife Wh et al	Darling Allen Est. by Comr			deed	U	307	Adj. High
+	11	Amon	Jos Medley (Shrff)	June	28. 1826	11	W	292	Cribs Creek
+	11	п	Ephram Newsom		1833	**	Y	277	Adj. Yarbrough
+	11		Jas Allen		20, 1826	11	Y	299	Cribbs Creek
+	**	11	Willis Wiggins	Nov	25, 1823		Y	385	Cribbs Creek
++		Wm. L Mary F. et al	Phillip Sellers Pleasant Ratliff E	Jan.	29, 1883	QCD	22	570	Adj. Pleasant Ratlif
			by comr.	Jan.	2, 1890	Deed	29	343	Island Creek
+	**	Gertrude & J. W.	Connie J. Secrest et al	July	6, 1934		77	256	Lanesboro Tp

de la

Land Records -- Anson County, N. C. Abstracts of Early Records

- Page 95 Reuben Philips and wife to Henry Hargett witnessed by Joshua Yarbrough--Oct. 11, 1774
- Office age 27 Page 278 Jan. 1757 Richard Yar brough to Joel Yarbrough for 30 E 100 acres.
 - Page 28 Page 286 29 Oct. 1756 John Severight to Richard Yarbrough both of Anson County for 3 E 100 acres east of Little River of Peedee

Page 36 Page 113-6 Aug. 1761 Shadrack Jacobs to Eliee Yarbrough both of Anson County for £ 320, 100 A in Anson Co. west of Little River of Peedee

> p. 203 5 Aug. 1761 Jonathan Helms to Ailee Yarbrough both of Anson County, 50 acres w st side of Little River.

Page 37 Page 205 5 June 1761 Richard Yarbrough to Shadrack Jacobs 100 A west of Little River.

P. 118 Humphrey Yarbrough witnessed a deed.

- P. 62 Wm and Frankey Yarbrough witnessed a deed. 1782
- P. 115 May Yarbrough, dau of Robert Lee Mentioned and wife, Sarah, mentioned in Lee's will of Anson County
- P. 120 Mollie and Sally Yarbrough mention in father William Morriss will.

From Carobinas Hen. Soc. Yearboak. Anson Co. missellanerus Bart Um. mins vs. Rich'd Yarbrough 1787

WILLS OF NORTH CAROLINA

Anson County

Book page 2 p. 197



Jonathan Yarbrough 1812 2 p. 197 mentions wife Milly and son William and other children (No names given) Richard Yarbrough witnessed will for Join Ashley of Anson Co.

+ Robert Lee mentions daughter Mary Yarbrough--Book 1 p. 12

+ William Morris, Book 2 p. 106 mentions Holly and Sally Yarbrough + Miram Yarbrough witnessed will for "monas White Book 1 Page 278 463

GRANIOR	GRANIEE	DATE	KIND OF INST	BOOK	PACE	LOCATED
Yarbrough, W. L. by Sheriff	C. B. Dry	July 2, 1889	Deed	27	210	Hailey Ferry Rd.
Yarbrough, W. L and wife	H. T. Brantley et al	June 1859	ÿ	37	47	Island Creek
Yarbrough, W. L and wife et al	Stanly Edwards	Dec. 20, 1899	"	59	589	Adj. Stanly Edwards
Yarbrough, Walter						
and Gertrude	Trustee Deep Spring Baptist Church	Aug. 8, 1944		96	432	Lanesboro Tp
Yarbrough, J. W.	N. C. Telephone Co.	Jan. 14, 1954	REAV	124	539	

.....

GRANTOR INDEX TO DEEDS OF ANSON CO., NORTH CAROLINA

instruce 2. Butte Co humans Harren Co. MC Land Records. Recorded - when was called Bute Co. M.C. Deed Book I (7 mm 1766 to 1767) 24 Rg 112 Henry yarbough to Thos. Spungfield Pg 231 Jashua Yarbrough to Eley Eley Deed Book 2 (1768 - 1770) Pg 202 March Zjackrough to John Zjackrough Joshua Yarkraugh to Green Hell John Yarkraugh from Manoah Yarkorough pg. 23 5-Fg 202 Leed Book 5 (1774 to 1776) Fg 77 Senny yarkrough & Thomas Ownhey Pg 192 menoak yachrough to Helliam Vinson Fg 219 Jack yardrough to James Barrow Pg 234 John 2 putrough to Hillion Duneon Deed Book 6 (1776 to 1778) Fg 84 Ino yarbrough to Thos. Telms Henry Zarkrough Sr. to Henry Zarbrough, In Fig 297

OLD BUTE COUNTY, RECORDS

Warren Co. N. C. DB-1, p. 231

A. 5
 7 19 Nov. 1766--Joshua Yarbrough to Eley (Eli) Eley, both of Bute Co. 20 pds./ 17/6
 Va. money for 280 A in Bute Co. on the Millstone Run, part of a Granville grant
 5 Dec. 1761. Wit: Green Hill, Melonah and James Yarbrough. Acknowledged
 by Joshua Yarbrough, Bute Co. Jan. Ct. 1767.

Ibid, DB-2, p. 235.

PIDU

+ 3 Aug. 1767. Joshua Yarbrough, Sr. to Green Hill, both of Bute Co., 15 pds/10 Va. money for 120 A where I now live, adjacent to Eley Eley, to a branch of the Sliding Rock, part of early Granville grant 5 Dec. 1761. wit: Eley Eley and Micajah Yarbrough.

Ibid, DB-2, p. 316. 20 May 1768. Joshua Nelms of Halifax Co. to William Gant of Bute 254 A on B X millstone Run, part of a grant to[†]Joshua Yarbrough 5 Dec. 1761. . . (See Granville Co. DB-F, p. 443)(to Andrew Gant)

Ibid DB-3, p. 44. 29 Nov. 1769. William Gant sells this same land in Bute co. on B S Millstone Run-part of grant to Joshua Yarbrough 5 Dec. 1761.

TIbid DB-3, p. 168. 12 SEpt L2 Sept. 1770. Joshua Yarbrough witnesses deed (land in Bute Co. at mouth of a branch fun on mill stone swamp)

Ibid DB-3 p. 322. 18 Dec. 1770. 2 Green Hill to Eley Eley, both of Bute Co. . . .120 A on the Sliding Rock branch adj. Micajah Yarbrough and said Eley. Where Joshua Yarbrough now lives. Wit: Wm. Gant, same Eley. (See Granville Co. DB 3 p. 292)

Ibid DB-3 p. 292. 17 Dec. 1770. James Yarbrough witnesses deed from Eley Eley . . . land on Mill Stone Creek, Sliding Rock Branch.

Ibid DB-6, p. 374. 2 Mar. 1776. Andrew Gant to Wm. Boon. . 250 A in Bute Co. on BX the Millstone. . .part of grant to Joshua Yarbrough 5 Dec. 1761 (See DB-3 p. 44 above)

_ Ibid DB-2 p. 202. 6 Feb. 1767. Manoah Yarbrough, planter, to John Yarbrough, both of Bute Co. . .250 Acres in Bute Co on N S Sicamore Cr. Bishop's Branch.

T Ibid DB-5 p. 193. 19 Jan. 1774. 7Manoah Yarbrough of Georgia Province to Isham Gant. . .200 A in Bute on Sigemore Cr., part of a tract where John Yarbrough now lives. . .

Ibid DB-5 p. 219. 16 Feb. 1775. Zachariah Yarbrough to James Barrow (sic) both of Bute Co. 50 A in Bute Co. on Sycamore Cr... Reg. 15 April 1775 as deed from Zachariah Yarbrough to James Yarbrow.

Ibid. DB-5, p. 234. 18 Nov. 1774. † John Yarbrough to Wm Denson, both of Bute Co. . . mortgage on 3 negroes, livestock, household goods, crop, etc. (to secure debt) . . .200A on S S Segemore Creek to Bishop's Branch (See DB-2, p. 202 above) ?

476

Research on Joshua Yarbrough continued:

GRANVILLE COUNTY, NORTH CAROLINA

Tax List 1755 Granville County, North Carolina Vol. 5-7 p. 585

John Yarbrough	1 - () - 1	page 6	of	tax book
Joshua Yarbrough					tax book

LAND GRANTS OF GRANVILLE COUNTY, N. C.

y JOSHUA YARBROUGH Book 14, page 109, file 1084, 700 acres, July 29, 1761 on the south side of Shacco Creek

ABSTRACTS OF EARLY DEEDS OF GRANVILLE CO 1746- 1765 by Zae Hargett Gwynn

Book C page 213 July 5, 1756 John Sullivant of Duplin Co., N. C. to Manoah Yarbrough of same province for 40 pds, 249 acres on both sides of Sycamore Creek on John Yarbrough's line. Witnesses: Dan'l Sullivan, Mary Davis, and John Bishop.

Book C page 214 Jan. 12, 1757 Thomas Vinson, Jr. (thought to be sonin-law of Joshua) of Northwest Parish of Northampton Co. N. C. to Wm. Richardson 65 acres in Granville Co.

Book C. page 221 Feb. 25, 1757

John Yarbrough to Manoah Yarbrough for 16 pds. 150 acres in Granville Co. on west side of Sycamore Creek being land John Yarbrough bought of Linton Hales. Witnesses: Thos. Yarbro, Mary Yarbro, Rich'd Critchfield

Book G. p. 238, 239 Jan. 23, 1764

+ Joshua Yarbrough, Sr. to Micajah Yarbrough for 10 pds, 150 acres at Jones corner on Sliding Rock Branch on John Yarbrough's line, Woolbank's line which was granted to Joshua Yarbrough Dec. 5, 1761. Witnesses: Dan'l Wilson, Wn Gant, Wn Hanley and Joshua Yarbrough, Jr. (This Joshua, Jr. is probably the one who was later in Mecklenburg Co. N. C.)

Book D page 379 Sept. 5, 1761

Joshua Yarbrough to Thomas Davis of Halifax Co. N. C. for 13 pounds, land at Wood's line on Shacco Creek, Thomas Davis line. Witnesses: Robert Powers, Phillip Gee, and Samuel Miller

Book F pages 443, 444 Mar. 28, 1763

Joshua Yarbrough to Joshua Nelms of Northumberland Co., Va. for 20 pounds, 250 acres on Millstone River, granted 1761 to Yarbrough at Farr's line. Witnesses: Letty Meglamore, John Meglamore.

Book E, page 65 Henry Yarbro to Sugar Johnson for 150 pounds (Jan. 2, 1762) 370 acres on north side of Great Fishing Creek at Will Kimbals old line to Little Creek to Miry Branch at William Dukes line which was deeded to Yarbro by Ben Kimball Sept. 19, 1760. Martha Yarbro signed the deed also with Henry. Joshua Yarbrough Research continued:

GRANVILLE COUNTY, N. C. LAND RECORDS (continued)

Book D page 178 Sept. 19, 1760

- Benj. Kimball to Henry Yarbro of Va. for 130 pounds 320 acres in Granville Co., N. C. which was granted Oct. 26, 1753 to Kimball and 50 acres also deeded to Kimball by Wm. Johnson which was granted to Johnson April 27, 1754 Witnesses: Will Johnson and Peter Kimball.
- Hook F page 109 Jan. 1, 1763 Robert Allen to Henry Yarbrough, Jr. for 20 pounds, 350 acres in Granville Co. on north side of Cedar Creek granted to Allen Feb. 6, 1762 Witnesses: John Hudson and Robt. Allen, Jr.

Book F page 119 July 29, 1762

John Pope to Henry Yarbrough for 150 pounds, 3 tracts of land in Granville Co. 220 acres granted to Osborn Jeffreys May 2, 1752 and conveyed to John Pope Apr. 27 2nd tract 420 acres adjoining Jeffreys and 3rd tract of 350 acres being part of 700 acres granted to Robert Allen July 15, 1762 and in all 3 tracts 990 acres.

Book B pages 417-419 Feb. 28, 1755

- Linton Hayles of Northampton Co., N. C. to John Yarbrough of Granville C o. for 16 pounds 150 acres on north side of Earr River being part of land bought of John Bishop in Granville Co. Witnesses: John Bishop, John Simons and Richard Critchfield.
- Book B page 411 John Yarbrough witnessed deed of John and Mary Parnall and William Person Jan. 8, 1755
- + Book B. page 421 Feb. 20, 1755 John Yarbrough witnessed deed for John Bishop and wife Christiana to Hezekiah Massey.
- + Book E page 255 Henry Yarbrough and Richard White witnessed deed for John Hudson and Robert Allen Feb. 16, 1762
- Book F, page 93 Feb. 1, 1763 Henry Yarbrough and John Hudson witnessed deed of Robert Allen (minor) to Robert Allen.
- Book F, page 359 Feb. 26, 1763 Joshua Yarbrough, Joshua Yarbrough, Jr., and James Yarbrough witnessed deed for Samuel Choat and Wm. Gant

Book F, 502 Richard Yarbrough, Edward Cooley and Wm Ellis witnessed deed for Daniel Potter and Joseph Horton of Nansemond Co., Va. Nov. 24, 1763.

Granville County, N. C. Marriages

Clara Yarborough to Robert Long, Dec. 26, 1867 Candis Lawrence to Green Yarbrough, June 19, 1867 Carolyn M. Jones to DeWitt C. Yarborough, July 2, 1856 Viney Edwards to Dred Yarborough, Oct. 5, 1855 Annie Clement to Win Yarborough, June 6, 1808 North Carolina

475

GRANVILLE COUNTY LAND RECORDS

	antor Index				
1/:	56-1760				1
+	Jno Yarborough to Manoah Yarborough	Book	C	Page 220	
176	50-1762				
۲	Joshua Yarbrough to Thos. Davis		D	3 79	2
176	52-1763				
4	Joshua Yarbrough to Joshua Nelms		F	443	/
176	53-1765				
	Yarbrough to Micajah Yarborough		G	238 -	-
	ntee Index				
1/5	51-1756				4
Ť	John Yarbrough from Senton Halers	i.,	B	417	
175	6-1760				
+	Manoah Yarbrough from Jno Sullivan		С	212	-
7	Manoah Yarbrough from Jno Yarbrough		С	221 -	-
176	0-1762				
+	Henry Yarbrough from Benj. Kimball		D	178 -	
176	2-1763				
~	Henry Yarbrough from Robt. Allen		F	108 -	-
÷	Henry Yarbrough from Jno Pope		F	119 -	
176	3-1765				
	Micajah Yarbrough from Yarbrough		G	238 -	
175	5-1779				
	Chas. Yarbrough from The Sheriff		м	179	

UGLY BRANCH & UP SAID BRANCH TO JOSHUA YARBROUGH'S LINE. THENCE TO THE HEAD OF TH BEAVER DAM BRANCH & DOWN THE SIDE BRANCH TO THE ROAD INCLUDING THE PLANTATION WHEREON I NOW LIVE. LIEM - I GIVE TO MY DAUGHTER <u>FETSY</u> AND <u>SALLY</u> EIGHTY ACRES OF LAND AJOINING THE LAND OF MASON RICHARDSON & WILLIAM FISHER TO BE EQUALLY DIVIDED BETWEEN THEM BY MY EXECUTORS: & FURTHER MY DESIRE IS THAT THE WHOLE OF THE RESID OF MY LAND BE HELD BY MY EXECUTORS IN ORDER TO DISCHARGE MY JUST DEBTS & LASTLY I DO BY THESE PRESENTS APPOINT MY TRUSTY FRIENDS THOMAS VINSON & MY SON EDWARD RICHARDSON MY TRUE AND LAWFUL EXECUTORS OF THIS MY LAST WILL AND TESTAMENT IN WHEREOF I HAVE HEREUNTO SET MY HAND AND SEAL THE DAY AND YEAR ABOVE WRITTEN. SIGNED AND ACKNOWLEDGED TO BE THE LAST WILL AND TFSTAMENT OF EDWARD RICHARDSON BEFORE JOHN FISHER)

THE ABOVE WILL IS RECORDED IN MECKLENBURG COUNTY, NORTH CARCLIN

INDEX TO SOUTH CAROLINA LAND GRANTS 1784-1800

						3	year		
+ Yarborough,	Ambrose	Estate	Page	232	Vol 0	7 LG	1786	(LG-Land	Grant)
17 1	Ambrose	(class (02)	474	2	5 LG	1789		
+	Asy	н		299	69	9 LG	1795		
+	Lewis	"		188	0:	2 LG	1785		
+	Owen	11		454	4	5 LG	1799		
. 4	Richard	"		047	2	7 LG	1790		
+ Yarbrough,	Ambrose	11		171	42	LG LG	1797		
+	Richard			056	12	LG	1786		
4	Richard	class (02	544	13	3 LG	1786		

From youthough

LAND GRANTS AFTER THE REVOLUTION

(No headright in effect then.)

Yarbrough Data compiled from S. C. Archives by Leonardo and Olive Andra for George W. Yarbrough and Mrs. Lord Horne of Ala. p1 Yarbrough, Ambrose 500 acres Bason Creek, Orangeburg Co., 2 Jan. 1797 Author 65 acres on Wateree Creek in Fairfield Co. 4 May 1818 Author 500 acres in Georgetown District, 7 Dec. 1795 also an Asa I Hiram I Lewis 219 acres on Enoree River, Spartanburg Co., 3 Dec. 1845 200 acres in 96th Dist., 21 Jan. 1865 T Humphrey 51 acres on Tiger River in Union Co. 3 Feb. 1817 * Owen Yarbrough 108 acres Fairfield Co. Camden Dist., 5 July 1799 + Richard 131 acres Camden Dist., Fairfield Co. 4 Jan. 1790 + Richard 127 acres on Wateree Creek in Camden District 4 Sept. 1786 richard 448 acres on Calhoun Ri., Abbeville Co. 96 Dist. 4 Mar. 1805 + William 15 acres on Little River of Fairfield Co., 7 Dec. 1818 + William 200 acres in 96 Dist., Abbeville Co., 21 Jan 1785

From same source:

ROYAL LAND GRANTS FROM CROWN (granted by headright) (100 acres for each head of house; 50 additional for 2ife and each child age 2-10 ² Yarbrough, Moses 200 acres on Rocky Branch in Granville Dist. 19 Sept. 1770 ⁴ Moses 100 acres on Turkey Creek in Granville Dist. 16 May 1772 ⁴ Moses 500 acres in Craven Co. on Little River 26 Aug. 1774 ⁴ Moses 250 acres on Little River in Berkley Co. 15 July 1758

Notes: No index for plats before Revolution.

In 1790 Ambrose was in Sheraw Dist; not land grant in Orangeburg.

Moses Y. in colonial land grants obtained additional land above headrights for increase in family and also services as a surveyor.

11100, - 11110

Fr 1 2 ardinos of OLD 96 & AnBaVILLI DIST 10T Vol. 1 by Pauline Young, Liberty, S.C.

pageu7-68

STATE UN JUHN F. TA Brude P. UN 3362

BILL OF PS TITIO, GLE & OF CORTE DATAF, ABAVILLE, F.C. The State of South Caroline (Abbeville district) In Foulty to the Honorable Henry W. Desassure and dilliam Harper chancellors of said state.

Hubly complaining sheweth unto your Honors, your orator John W. Yarbrough of the district and state aforesaid. That John F. a brough late of the state and district aforesaid.departed this life of the 15th day of Dec. 1822, seized and possessed at the time of his death of a considerable real estate, situate lying and being in the district of Abbeville and State aforesaid containing in what is here called the "Home Tract" 401 acres more or less and composed of several contiguous and adjoining tracts, and bounded by lands of D. Fressly, John Laird Alexander Martin and Jesse Raigins and all comprehended in 2 plats of resurvey made by John Cochran Deputy Surveyor dated 19th August 1817 & 8th March 1817, which plats plainly describe the tracts boundings and buttings of the said tract of 401 acres as aforesaid, and containing what is here called "The Mountain Tract" 400 acres more or less, which tract was purchased at shertfis sale in the lifetime of the intestate, and titles executed to him by Alexander Hamilton then Sheriff of abbeville District in which titles the said tract of land is represented to be bounded by lands of John Prownlee, Robert O. Margy and others, and which two tracts make in the whold 801 acres of which the intestate was seized and rossessed, at the time of his death. That the said John ". Yarbrough as his only heirs and Distributees the following persons, namely Sarah Varbrough, his widow, John . larbrough, your orator, harriet C. Yarbrough, low Harriet C. Burley wife of John Fred.k Burley, Hichard S. Yarbrough, James M. (arbrough and Marcella E. Yarbrough, his children, three of whom are minors without guardians viz / ichard S. Varbrough James M. Varbrough are minors under the age of 14 years and Marcella F Yarbrough is a minor under the age of 12 years. That the aforesaid real estate is not subject to division and partition between Sarah (arbrough, the widow aforesaid, and John W. Yarbrough, your orator, harriet J. "arbrough, now the wife of John F. Burley, Michard S. (arbrough, James M. Yarbrough and Marcella Yarbrough, children aforesaid who are all entitled to their distributive share of the real estate aforesaid agreeably to the act of assembly of the state passed abolishing the rights of premogeniture and giving an equal distribution of the real estate of intestates. Your orator further shews unto your honors that he is desirous that partition should be allotted to him and his heirs forever in Severalty as in justice and equity it ought to be done.

And your orator shall ever pray Sc Filed April 7th 1830,,

Thos. P. Spierin Compts. Solr.



Cross Index to Deeds, Etc.-Chester County, S. C.

ured by

Refer to SUB-IN	DEX in front portion of Book	tos Alphabett at	1	Reference to Names in this Index.		1	and the second second second second	Evana & Cocawell Co.	and a second sec	
FANILY NAMES	GRANTEES	KLMND UTVEN I	AMES	GRANTORS	Book	Page	DATE OF RECORD	XIND OF INSTRUMENT	DESCRIPTION	OF PROP
				Wm. L. Wallaco	Y	360	Sept :	Deed	67 A.	-
"	Green	Urtab		Hugh Wallace	Y_	398	1831 Nov.	_Deed _	. 67 A.	_
		•								-
	-	Hutar	d	Thomas Holsey	C	272	1793 June	Deed	410 A.	
arborough "				Peter Sandifur	I	272	April	Deed	50 A.	
	Joł	Riohar	d	R. Seymour	N	32	July	Deed	75 A.	
				Peter Sandifer	N	349	April	Deed	50 A.	
	Jol		-	John Owen	0	547	1811 Feb. 1820	Deed	390 A.	
H		dium .		Richard Yarborough, et	al, T	179	1820 April	Quit-Clai	m	
	Elisha	P.	31	John Downey	υ	323	1823 Mch.	Deed	100 A.	
	Henry I.	W11110		Mary Ware	υ	328	1823 Mch. 1825	Deed	44 A.	
		Urlan 1		Joshua Yarborough	W	24	Nov.	Deed	40 A.	
				Pressly T. Clack	I	82	1828 June	Deed	19 A.	
n	G. B.	Urlah	н.	William L. Wallace, Adm	r. cc	204		Satisfact	-	
н		Thudon	ce E. et	t al, Rebecca Robinson	FF	13	1845 Aug.	Deed		
m		VINOSU		Thomas W. Love	FF	109	1846 Jan	Deed	125 A.	
**	·····	Win, st		John C. Seegors	LM	235	1866	L Deed		
n		WILL . st	al	John C. Seegers	MM	233	1866 Apri	1 Deed		
"		Will -		B. H. Corder	101	336	1866			
				James R. Yarborough	PP	33		_Mortgage _Deed	125 A.	
	Mar	y K Www.st	al	John C. Sergars	PP	439	1869	Satisfact		
-"		, WIII + +	- 1			and a fair and	- mand t			-

Croci Suder to Seedy Ste Chester County, S.C. 1793-1869

Direct Index to Deeds, Etc.-Chester County, S. C.

		GRANTO	ORS				1			
	FAMILY NAMES	GIVEN NAMES ABCDEFGH	GIVEN NAMES	GIVEN NAMES PORSTUVWXYZ	GRANTEES	Book	Page	DATE OF BECORD	KIND OF INSTRUMENT	DESCRIPTION OF PROPERTY
	Yarborough		Join Sr.		Littleton Isboll	В	168	1768 Apr.	Dued	50 Acres
_	TF		Join Sr.		Littleton Isbell	в	167	1768	Decá	50 Acres
	n			Hichard	Vm. Contin See	G	217	1800 Mar. 1801	Dued	270 Acros
	n			Richard	Clas. Arterbury	11	499	1801 Nov.	Decu	143 Acres
-	19			Wha. Sinthy	Abruham Ferguson	N	119	1808 1812	Deed	75 Acres
_	n		Joshua		Thos. Presler	P	154		Deed	83 Acres
-	m		John		Jas. Morrison	S	114	Feb. 1817 Jan.	Deed	99 Acres
-	н		Joshua		Wm. Lea	S	264	1817 Nov.	Deed	.52 Acres
				Richard et	al Elisha Yarborough	T	179	1820	Quit Claim	/
			Joshua		John Lea Sr.	V	182	Apr 1824 Dec.	Deed	170.Acres
-	n		Joshua		Uriah H. Yarborough	W	84	1825 Nov.	Deed	40 Acres
			Joshua		Lewis Sanders	W	470	1827 Dec.	Deed .	13 Acres
	n	Green B.			Col. Gr. enberry Colvin	x	375	1829 Sept.	Deed	20 Acres
	11			Uriah H.	Hugh Wallace	Y	452	1852 Mch.	Mortgare .	
-	n			Vincent	Auos W. Osborn	Z	298	1834 183	Deed	97 Acres
-	H		Mary	Peter L.	Thomas Stroud	-	483	1831 Sept. 1837	Deed	11 Acres
-	n		Mary	Petor 5.	Wi liau Wall	Ba	137	184.	Deed	76 incres
	n			Vincont	Thomas M. Love	FF	84	184. Dec. 1845	beed	125 Acres
	19	Greenberry			Sample Alexandor	GG	91	Jan.	Deed	67 Acres
				Wm.	John C. Seegars	IM	215	- 1860 Jan.	Mortgage	
	19		J. R.		Shith & "elton	00'	22.	1868 May 1868	Mortgage	
	11		J. R.		Smith & Melton	00	504	Juis	Mortgaro	
	n		J. R.		Smith & Lelton	00	482	1868	Agreement	
_	n		Janus H.		Mary & Yarborouch	PP	33	1808 Nov.	Deuc	125 Acres

. . 1

]

+

" Garboragh" Cise Inder to Bedy Ct. Clerter County, S.C.

ARILT NAMES ABCDEFGH UKLMNO PORSTUVN Mary Yarborough J. R. 7 Y. J.		CREWERES			DATE OF	KIND OF			
FAMILY NAMES			GIVEN NAMES PORSTUVWXYZ	GRANTEES	Book	Page	BECORD	INSTRUMENT	DESCRIPTION OF PROPERTY
Yarborou	gh			Wm. McCollum	PP	38	1868 Nov.	Deed	600 mores
17			Y. J. M	John C. Dickey	RR	.572	1870 June	Agreement	
			Y. J. M.	Wilson & Cousar	UU	329	1872 Apr 1875	Agreement	
			Y. J. M.	Geo. W. Melton Agt.	Zú	86	1875 Jan 1875	Agreement	
n			Y. J. M.	Stono Phosphate Co.	YY	375	Mar.	Agreement	
			Saviller	William McCollum	PP	32	1868 Nov.	Deed	

Direct Index to Deeds, Etc.-Chester County, S. C.

Direct Suder to Directed & yardorough 13

Land Records for Chester County of State of S. C.

Book 0 page 547 Joshua Yarbrough from John Owens 390 acres Feb. 1811 State of South Carolina, Chester District On the waters of Seely's Creek, known by the name of Miles' Old Place, containing three hundred and ninety acres, (with an exception of eighteen acres adjoining John Dougharty.)

Witnesses Jesse T. Wallis John Harris

Book P page 154 Joshua Yarbrough to Thomas Preslor 83 acres Feb. 1812

Situated on Sealy's Creek. (Part of a Tract containing 390 acres) bounded by lands of Henry Y. Turner, John Dougherty and Joshua Yarbrough.

Witnesses

Jesse T. Wallis William Murphy

Dower: Elizabeth Yarborough Signed by her mark name spelled Yarberry

Book S Page 264 Joshua Yarbrough to William Lea, Sr. 52 acres Nov. 1817

Situated on the waters of Sealy's Creek branch of Sandy River in the District of Chester. Being part of tract of land conveyed from John Owens to the said Joshua Yarborough.

Witnesses:

James Harbison J. Rasborough

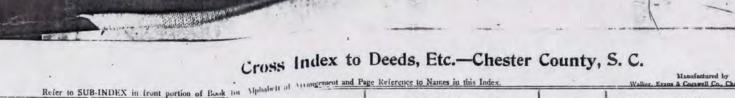
Book V Page 182 Joshua Yarbrough to John Lea, Sr. 170 acres Dec. 1824

Situated on Sealy's Creek, waters of Sandy River--part of a tract of land which John Owen conveyed to Joshua Yarbrough called Miles' Old Place--Bonnded by lands of Abraham Brown, Henry Y. Turner, Thomas Presley, Lewis Sanders, Jesse Brown, James Vance, William Lea, Uriah Yarborough.

Witnesses: (John) J. Rorborough James Wright.

Book W. Page 470 Joshua Yarbrough to Lewis Sanders 13 acres Dec. 1827 All that tract of land lying on the east side of the plantation whereon I live (being part of the same) containing 13 acres. Also one other tract situated on the west side of the plantation whereon I now live (being part of the same) containing 13 acres. Also one other Tract situated on the west side of the plantation whereon I now live being also part of the same. Near Sealy's Branch.

Witnesses: Uriah H. Yarborough and James G. Sanders.



				GRANTORS		-	DATE OF	EIND OF	
FANILY NAMES	G R A N T	GIVEN NAME	HOHA TUYWXYZ	GRANTORS	Book	Page	RECORD	INSTRUMENT	DESCRI
			1	Wm. L. Wallace	Y	360	Sept.	Deed	67 A.
Marberry	Green	£ .	Urtali	Hugh Wallace	Y	398	1831 Nov.	Deed	67. A.
Yarborough		-	Illohard	Thomas Holsey	C	272	1793 June 1803	Deed	410 A.
n		John		Peter Sandifur	I	272	April 1807	Deed	_50 A.
		- JOIN	Illohard	R. Seymour	N	32		Deed	75 A.
				Peter Sandifer	N	349	April	Deed	50 A.
		John	-	John Owen	0	547	Feb.	Deed	390 A.
		Joshua	1	Richard Yarborough, et	al, T	179	1820 April	Quit-Clai	m
	Elisha		6	John Downey	υ	323	1823 Mch.	Deed	100 A.
**	Henry I.		William	Mary Ware	υ	328	1823 Mch.	Deed	44 A.
- #			Urlah H.	Joshua Yarborough	W	24	1825	Deed	40 A.
**			ULAU	Pressly T. Clack	I	82	1828 June 1840	Deed	19 A.
ň	G. B.		Urlah H.	William L. Wallace, Adm	r. cc	204	1840 Mch. 1845	Satisfact	-
**			Tundonce E.,	et al, Rebecca Robinson	FF	13	1845 Aug. 1846	Deed	
			Vincent .	Thomas W. Love	FF	109	Jan.	Deed	125 A.
**			Wime st al	John C. Seegors	MM	235		Deed	
			Win., at al	John C. Seegers	MM	233	1866 April	Deed	
			Win-	B. H. Corder	1.0.1	336		Mortgage	
		-	, mare	James R. Yarborough	PP	33	1868	Deed	125 A.
<u> </u>		Mary "	Wun., st al	John C. Sergars	FP	439	1869	Jatisfact	

FULLY WE GOIDS OF OLD 96 & ARBAVILLE DIST INT VOL. 1 by Pauline Young, Liberty, S.C.

Dage07-68

+STATE OF JUHN F. YA HE JUGI. P UN 3362

11144

11/1/ -

BILL OF PA TITION GLE & OF CONTE DATOF, AN VILLA, S.G. The State of South Caroline (Abbeville district) In Foulty to the Honorable Henry ". Desassure and villiam Harper chancellors of said state.

Hubly complaining sheweth unto your Honors, your orator John W. Yarbrough of the district and state aforesaid. That John F. a brough late of the state and district aforesaid.departed this life of the 15th day of Dec. 1822, seized and possessed at the time of his death of a considerable real estate, situate lying and being in the District of Abbeville and State aforesaid containing in what is here called the "Home Tract" 401 acres more or less and composed of several contiguous and adjoining tracts, and bounded by lands of D. Pressly, John Laird Alexander Martin and Jesse Raigins and all comprehended in 2 plats of resurvey made by John Cochran Deputy Surveyor dated 19th August 1817 & 8th March 1817, which plats plainly describe the tracts boundings and buttings of the said tract of 401 acres as aforesaid, and containing what is here called "The Mountain Fract" 400 acres more or less, which tract was purchased at sheriff's sale in the lifetime of the intestate, and titles executed to him by Alexander Hamilton then Sheriff of Abbeville District in which titles the said tract of land is represented to be bounded by lands of John Prownlee, Robert O. Margy and others, and which two tracts make in the whold 801 acres of which the intestate was seized and rossessed. at the time of his death. That the said John F. Yarbrough as his only heirs and Distributees the following persons, namely Sarah Varbrough, his widow, John 1. Yarbrough, your orator, harriet C. Yarbrough, low Harriet C. Burley wife of John Fred.k Burley, Hichard S. Tarbrough, James M. Marbrough and Marcella E. Yarbrough, his children, three of whom are minors without guardians viz ichard S. Varbrough James M Varbrough are minors under the age of 14 years and Marcella E Tarbrough is a minor under the age of 12 years. That the aforesaid real estate is not subject to division and partition between Sarah Yarbrough, the widow aforesaid, and John W. Yarbrough, your orator, harriet . Varbrough, now the wife of John F. Burley, Michard S. Varbrough, James M. Yarbrough and Marcella Yarbrough, children aforesaid who are all entitled to their distributive share of the real estate aforesaid agreeably to the act of assembly of the state passed abolishing the rights of premogeniture and giving an equal distribution of the real estate of intestates. Your orator further shews unto your honors that he is desirous that partition should be allotted to him and his heirs forever in Severalty as in justice and equity it ought to be done.

And your orator shall ever pray Sc

Filed April 7th 1830,,

Thos. P. Spierin Compts. Solr. Chester Co. S. C. --- From Georgia Genealogical Magazine 1947-59

6 Apr. 1788 John Yarbrough, Sr. to Littleton Randolph Isbell. . . 50 acres. . .Rocky Creek. Wit. Wm Yarbrough.

From Ga. Gen. Mag. 1970 p. 186

B. (J.)? Yarbrough witnessed will of John Barber of Chester Dist. S. C. Dated 21 Dec. 1833. Found in Chester Co. S.C. wills

" CHESTER, S. C. October 17 1979

Mrs. Pauline Gray Box 428 Kingston, OK 73439

TO COUNTY OF CHESTER, DR.

JUDGE OF PROBATE

Mrs. Gray: We only had two Yarbroughs listed in our index prior to 1900: Vincent Yarbrough (File 96, Pkg. 1600) J. L. Brandt, Adm. (No will) --- Probated Jan. 1849 --- Our fee for copying the complete file is \$6.50. J. G. Yarbrough (spelled Yarborough on the estate papers) (File 103, Pkg. 4) --- Joe Leonard, Adm. (No will) --- Probated April 24, 1859 --- Our fee for copying the complete file is \$3.50. We have some Yarboroughs listed in our index book starting in 1918. If we can be of any further help to you, please let us know. E. K. Hardin Judge of Probate

WILL OF MOSES YARBOROUGH1

TESTAMENTUM NUNCUPATUM 2 Moses Yarborough late of St. Marks Parish in Craven County³ South Carolina being weak in Body but of sound and perfect memory and mind blessed be God for it do desire that I now say may be my you who are present remembered so that my Real and personal Estate be divided and disposed of in manner and form following first I do Give and Bequeath unto my Well beloved Wife Frances Yarborough during the time she shall be a Widow or until my oldest Child Elizabeth Yarborough shall come of age all my Estate Rail and personal and further that she may have the bringing up of my three Children by my former Wife until they may come of age or are married but should Frances my Wife be married again then she shall have a Childs part and my Estate both Real and Personal shall be equally divided betwix my said Wife and Jilson my youngest Son born of her Body and Eliza-beth Yarborough Ann Yarborough And William Yarborough three Children I had by another wife and further at the time of his death my Estate both Real and personal save what I shall hereafter mentioned shall be equally be divided betwixt my four Children above of them that my at that time be mentioned or to alive next I Bequeath to William Moore and George Moore two Sons of my Wife Francis by another Husband all that Plantation or Tract of Five Hundred Acres of Land lying and being on Little River a Branch of Saludy and Bounded by Land laid out to John Box Quita Hall John Manly and James Harvey to be by them and their Heirs holden and possesst forever and that further I desire Mr. Benjamin Waring and Richard Waring on a Division of our Lands Run that my part may be sold and the money arising therefrom shall to purchase negros for to help to raise my small family and then all to be divided with their future Increase amongst my four Children as is above named this with Subscribers declare to be the Intent and meaning of the Testator who departed this Life only a few hours after he had thus declared himself being the Second day of October at or near thereof the Clock in the morning and by us the third day of the same Month committed to writing as is here set forth.

Signed by us the 3rd day of October 1772

his David X Cradocks mark her Frances X Harvey mark

/s/ Samuel Wharton

Proved by Virtue of a Dedimus directed by His Excy. The Govr. to Jas. Mayson Esgr. 26th November 1772

MISSING PARTS OF THIS WILL DESTROYED IN ORIGINAL WILL BOOK

ICraven Co., South Carolina 1771-74 Will Book, p. 280. 20ral will dictated during last sickness before sufficient number of witnesses and later reduced to writing. 3Craven was one of the original colonial counties of South Carolina, and later became Charleston Co.

-35-

WILL OF THOMAS GRIGGS YARBBOROUGH 1

SOUTH CAROLINA

IN THE NAME OF GOD AMEN,

I Thomas Griggs Yarborough of Fairfield County and State aforesaid, being of sound and perfect mind & memory & understanding, Do, make publish pronounce and declare this to be and contain my last will and Testament, hereby revoking dissallowing and annulling all last Wills and Testaments by me made at any time heretofore, and declaring this to be and contain my last Will and Testament Imprimis, I recommend my soul to God, who gave it to me, and my Body to the Earth to be decently buried, at the direction of my Executors hereafter mentioned, and my worldly Effects after payment and satisffaction of all my just Debts and funeral expenses I give and bequeath as follows, that is to say I give and bequeath to my beloved wife Rachel Yarborough all my Estate consisting of negroes Horses Cattle and hogs with all my plantation tools and house hold furniture, for her own proper use and Behoof four with all their future Increase--and lastly, I constitute and appoint John Turner and Jesse Kirkland to be my lawful Executors to this my last will and Testament to which I have hereunto Set my hand and Seal this fifteenth day of November in the year of our Lord one thousand seven hundred and ninety nine-----

/s/ Thos Griggs Yarborough

Witness present

/s/ Martha Turner)
/s/ Elizabeth Turner)

Proven 9th day of Oct. 1800 /s/ J.W. Yongue J C P Recorded 9th Oct. 1800

lFairfield Co., South Carolina Will Book 3, p. 23. -27-

ELBERT S. YARBROUGH

"Elbert S. Yarbrough is another of the old settlers of Marion Township, having been a resident of this county since 1849. He was born May 30, 1830, in Henry County, Tenn., a son of William and Lydia (Morris) Yarbrough, natives of North Carolina. William S. Yarbrough was born in September, 1797, in Montgomery County, N.C., a son of James Yarbrough, of Irish descent. He was a fifer in the Revolutionary War. William S. Yarbrough was reared on a farm in North Carolina, and followed farming all his life. In 1820 he emigrated from Montgomery County, N.C., to Tennessee with his family and household goods in a one-horse wagon, and settled first in Montgomery County. Tenn., where he remained for about one year, then went to Henry County, Tenn., where he remained until 1849, at which time he again emigrated west, coming to this State [Arkansas] and locating in Ocuahita County, where he bought a claim of eighty acres of land, about sixty acres of which were cleared. He afterward entered 400 acres, on which he resided until his death in 1863. He and wife were both members of the Primitive Baptist Church. He was a Democrat in his political views. He was married to Miss Lydia Morris, who was born in 1798, a daughter of Jeptha Morris. Mr. Morris was a native of Scotland; his parents died while he was still guite young, and while yet a boy he was brought to this country by a colony of his countrymen and grew up in North Carolina, and served in the Revolutionary War. His wife died in 1865. She was the mother of nine children, four of whom are still living, viz: Martha (unmarried and living in Columbia County), Elbert S. (the subject of this sketch). Nathan (a minister of the Primitive Baptist Church), and Ann (who married Mr. Thomas W.A. Yarbrough, a third cousin, and now lives in Columbia County). Mr. Yarbrough came to this county when he was nineteen years of age, and has always taken an active interest in the settlement of this county. He commenced working for himself in 1852 at farm labor. In 1854 he was elected bailiff of Marion Township,

and served in that capacity for four years, until 1858, when he was appointed deputy sheriff and moved to Camden, and filled that office until 1863. He then moved back on the old homestead, where he remained until the death of his mother. On account of ill health Mr. Yarbrough did not take part in the late war. In 1865 he purchased a farm of 610 acres, which he occupied until 1887, when he sold off part of that place and purchased his present farm on which he now lives. He now owns 530 acres of land, of which 100 are under cultivation, and devotes his attention chiefly to the raising of cotton. He was married, October 27, 1859, to Prudence W. Ross, a native of this county, born in 1841, a daughter of Israel Ross, of this township, and by her was the father of five children. three of whom are still living, viz: Annie E., Ida V. and Asa E., all living at home. Both Mr. and Mrs. Yarbrough are members of the Primitive Baptist Church. Mr. Yarbrough is actively interested in politics and affiliates with the Democratic party, and takes a deep interest in all work for the good of the county."2

69

WILL OF AMBROSE YARBOROUGH

So. Carolina

In the name of God Amen I Ambrose Yarborough of Union County and State aforesaid being of Sound and Disposing Mind Memory and Understanding Do make and Publish this my last Will and Testament of and concerning my Wordly Estate of which God hath been Pleased to bless me with in manner and form following Viz. My Will is that my Executors hereafter mentioned shall make Conveyances to John Bailie Thomas Scales and Jonathan Pinnell for the Several Parcels of Land agreeable to

Biographical and Historical Memoirs of Southern Arkansas (Chicago, The Goodspeed Publishing Company, 1890), p.703. 70

my Bonds to each of them Severally for the Same and take up the Said Bonds It is also my Will that my Said Executors Sell and Dispose of any Part of my Estate whether real or Personal as they may Judge Proper for discharging my just Debts or the Support of my Family [word crossed out] Item after all my just Debts and Funeral charges are fully Satisfied and paid I give and bequeath unto my beloved Wife Mary all my Estate whether in this State or elsewhere both real and Personal for the Support of herself and the children during her natural Life and after her Decease I giveeand bequeath the whole that may then remain of my Estate both real and personal to my beloved children Ann Pinnell Jeremiah Yarborough Humphry Yarborough John Yarborough and Mary Yarborough to them their Heirs and assigns forever the Estate to be divided in five equal Parts each One fifth which after my Said Estate is divided in five equal Parts my aforesaid children shall draw Lots each for the choice of their Said fifth Part. And lastly I nominate and appoint Stephen Layton and Peter Pinnell Executors of this my last Will and Testament and declare all other Wills by me at any time heretofore made to be Void and this to be my last and only Will Dated in Union County and State aforesaid August 27th

/s/ Ambrose Yarbrough (LS)

0. 6

1200 ...

11

Signed Sealed Published and Declared by the Above Ambrose Yarborough to be his last Will and Testament in the Presence of us who at his request did in His Presence and the Presence of each other Subscribe our names as Witnesses

/s/ William Kelley

Eliza X Alverson /s/ Thos Tod mark

¹Union Co., South Carolina Record Book 1 & 2, p.46.

1943

IN MEMORY OF WILL YARBOROUGH2

"No severer or more sudden shock ever gripped our town than that which came upon it early Friday morning, August 20, when the wires carried the tidings that William H. Yarborough, leading citizen, outstanding lawyer, a man ever of commanding presence and personality, had suddenly collapsed and gone into the beyond. This writer's acquaintance with him whom he always knew as Will, and will ever remember in the same way, covered his entire life from his first day to his last. That acquaintance became closer and more intimate when Yarborough, a mere lad, entered the school where the writer was teaching in the old Academy, a matter of 60 years ago. He came into the school from the feet of the best teacher a boy or girl ever had -- a mother of rare intellectual gifts and attainments, deeply interested in the rearing and training of her five sons and three daughters, every one of whom partook of her own intellectual brightness and strength. Yarborough showed then in grappling with those textbooks a characteristic that went with him through life--bringing to bear upon the matter in hand the best that was in him and not desisting until he had gotten the mastery as far as was possible with what he then had. Throughout his school days it landed him at the top, or he crowded the one that was there. Generally he was there alone with no crowding. He did this without show or ostentation but quietly. You scarcely noted the process until the goal was reached. This same method and purpose were his in all his after life and in all that he undertook. His activities and interests were not confined to his profession, the law, wherein, as all knew, he excelled -- more than that he towered. His reputation as a learned counselor and an able advocate was not limited by

¹Historical Sketches of Franklin County (Raleigh, North Carolina, Edwards and Broughton Company, 1948), pp. 275-77. 71

VIRGINIA TAX PAYERS

1782-87

Other Than Those Published by the United States Census

Bureau

By AUGUSTA B. FOTHERGILL and JOHN MARK NAUGLE à

1940

852

VIRGINIANS IN THE REVOLUTION

Yager, Henry, Inf., nbll.

Yancey, ____, Captain Culpeper Mil. in 1779-80, E. Yancey, Absalom, 10 CL, 14 CL, 1 and

10 CL.

- Yancey, Aug't, E. Yancey, Charles, Louisa Mil., rec. as Captain Nov. 12, 1781; oath Feb. + 11, 1782.
- Yancey, Charles, Commissary Louisa Mil., E.
- Yancey, James, Corp., WD. Yancey, John, Ensign and Regimental + Quartermaster 10 CL Jan. 8, 1777, + to Mch., 1778; Captain Va. Militia 1779-1780. Awarded 2,666 acres as a Quartermaster.
- Yancey, John. 10 CL, awarded 100 acres.
- Yancey, Leighton, Lieut, 1st Continental Dragoons in 1778; taken prisoner at Charleston May 12, 1780; prisoner on parole to close of war. Awarded

4,444 acres. Also spelled Layton. Yancey, Lewis, Captain, Culpeper Mil., E.

- Yancey, Lewis, Pvt., WD.
- Yancey, Lewis Davis, BW.

- Yancey, Ludwell, 6 CL, 10 CL. Yancey, Philemon, Ky. pens. Yancey, Richard, Captain; paid for his militia company Jan. 23, 1776.
- Yancey, Robert, Cornet 1st Continental Dragoons Mch. 20, 1777; Regimental Quartermaster Feb. 12, 1777; Lieut. in 1778; Captain June 13, 1779; tak-en prisoner at Charleston May 12, 1780; prisoner on parile to end of war. Awarded 4,666 acres.
- Yancie, W. Robert, apptd. Quartermas-ter Nov. 12, 1776.
- Yancy, --, Captain Culpeper Mil. in 1778, E.
- Yancy, Abram, E. Yancy, Absolom, E.
- Yancy, Ambrose, Tenn. pens. ... Yancy, Lewis, 8 CL.
- Yancy, Ludwill, E.
- Yancy, Robert, Cornet, E.
- Yant, George, IP.
- - Yarber, Athanasius, 11 CL. E. Varbington, Jacob, E.
- Yarboro, John, E.
- Yarborough, Charles, 2nd Lieut. 1 Va. State Reg. Mch., 1777; 1st Lieut.

Feb. 1, 1778; Lieur. 3rd Continental Dragoons Oct. 16, 1780; trans. to Baylor's Reg. Nov. 9, 1782; served to close of war. Man of same name had been commissioned Ensign of Minute Men from the Caroline District Sept. 12, 1776.

310-00 3141

- Yarborough, Joel (Yarbrough) 5 CL. Yarborough, Joel (Yarbrough) 5 CL. Yarborough, John, Corp., 2 CL. Yarborough, Joseph (Yarbrough) Sgt.,
- 6 CL. Commissary, James City pet. +Yarborough, Richard, Inf., nbll. +Yarbourgh, Joseph, E. -Yarbrough, Charles, Lieur., 1 Va. State

 - Reg., E.
 - Yarbrough, Joel, 5 CL. Caroline pens.

 - Yarbrough, John, Corp.; 2 CL. Yarbrough, Joseph, Sgt.; 6CL. Yarbrough, Richard, Commissioner, of Dinwiddie; paid for recruiting service.
- rardley, Benjamin, Pvr., Rockingham Mil
- Yardley, John, Invalid Pension List. Also spelled Yardly.
- Yarrington, John, 7 CL. Yarrington, Oliver, Matross, 1st Artillery.
- Yarrington, Phil, Va. Battalion,
- Yarrington, Philip, Inf., nbll. Of Mid-

- Yarrangton, Finite, and Angelet diesex, E. Yarrington, William, E. Yateman, Charles, 1 Va. State Reg. Yates, Anthony, awarded 100 acres. Yates, Bartholomew, Ensign 1 CL June 15, 1776; 2nd Lieut. Nov., 1776; died Jan. 9, 1777, of wounds received at Princeton Jan. 3, 1777. Awarded 2,666 acres. 2,666 acres.
- Yates, Bartholomew, awarded 100 acres. Yates, Edward, 4, 8 and 12 CL, 8 CL, 12 CL.
- Yates, George, Surgeon's Mate of a Va. Reg. 1779 to Jan. 1, 1783. Awarded 2,666 acres.

- Yates, George, awarded 100 acres. Yates, Isaac, Clark's Ill. Reg. Yates, John, Lieut. of a Va. State Reg 1780-81; was 1st Lieut, in Edmonds Command, Artillery, in 1780; retired Apr. 13, 1782; half-pay claim WD alleges he was from Halifax and died Jan. 14, 1847. Awarded 2,666 acres.
- Yates, Robert, Spotsylvania Mil., rec.
- dues)

explanation of allowestions

Reno. Pensión C L - continental line

noll - nome appeared on army register but that not received housty land mpl _nulitary pension list pet - petition greatented to legislature (preceded by nome g county) Book W Page 24 Uriah H. Yarbrough from Joshua Yarbrough 40 acres Nov. 1825

Situated on the head waters of Sealy's Creek--part of a tract called Miles' Old Place, which the said Joshua Yarborough purchased of John Owen. The balance of the tract which the said Joshua had not already conveyed to other persons.

Witnesses: J. Rasborough William Mitchell

· · · · · ·

I som Da Hen May 47-50 6 april 1788 John Yarkrough Sr. to Bettleton Randalph Ishell 58 acres RockepCrak Witness William Yarkrough

The other that " when

F'ILY ARGONDS of OLD 96 & ARBAVILLE DIST INT Vol. 1
by Pauline Young, Liberty, S.C.

Dage07-68

+STATE OF JUHN F. YA BE JUGI. P OF 3362

BILL OF P.S TITIO. CLE & OF CORTE DATOF, ABAVILD, S.C. The State of South Caroline (Abbeville district) In Fourty to the Honorable Henry ". Desassure and Hilliam Harper chancellors of said state.

Hubly complaining sheweth unto your Honors, your orator John W. Yarbrough of the district and state aforesaid. That John F. a brough late of the state and district aforesaid.departed this life of the 15th day of Dec. 1822, seized and possessed at the time of his death of a considerable real estate, situate lying and being in the "istrict of Abbeville and State aforesaid containing in what is here called the "Home Tract" 401 acres more or less and composed of several contiguous and adjoining tracts, and bounded by lands of D. iressly. John Laird Alexander Martin and Jesse Raigins and all comprehended in 2 plats of resurvey made by John Cochran Deputy Surveyor dated 19th August 1817 & 8th March 1817, which plats plainly describe the tracts boundings and buttings of the said tract of 401 acres as aforesaid, and containing what is here called "The Mountain Fract" 400 acres more or less, which tract was purchased at sheriff's sale in the lifetime of the intestate, and titles executed to him by Alexander Hamilton then Sheriff of Abbeville District in which titles the said tract of land is represented to be bounded by lands of John Brownlee, Robert O. Margy and others, and which two tracts make in the whold 801 acres of which the intestate was seized and rossessed, at the time of his death. That the said John ". "arbrough as his only heirs and Distributees the following persons, namely Sarah Yarbrough, his widow, John : . Yarbrough, vour orator, harriet C. Yarbrough, low Harriet C. Burley wife of John "red.k Burley, Hichard S. Yarbrough, James M. Varbrough and Marcella E. Yarbrough, his children, three of whom are minors without guardians viz ichard S. Yarbrough James Mi Varbrough are minors under the age of 14 years and Marcella E farbrough is a minor under the age of 12 years. That the aforesaid real estate is not subject to division and partition between Sarah Yarbrough, the widow aforesaid, and John W. Yarbrough, your orator, harriet ... Yarbrough, now the wife of John F. Burley, hichard S. Yarbrough, James M. Yarbrough and Marcella Yarbrough, children aforesaid who are all entitled to their distributive share of the real estate aforesaid agreeably to the act of assembly of the state passed abolishing the rights of premogeniture and giving an equal distribution of the real estate of intestates. Your orator further shews unto your honors that he is desirous that partition should be allotted to him and his heirs forever in Severalty as in justice and equity it ought to be done.

And your orator shall ever pray Sc

Filed April 7th 1830,,

Thos. P. Spierin Compts. Solr. Chester Co. S. C. --- From Georgia Genealogical Magazine 1947-54

6 Apr. 173? John Yarbrough, Sr. to Littleton Randolph Isbell. . . 50 acres. . .Rocky Creek. Wit. Vm Yarbrough.

From Ga. Gen. Mag. 1970 p. 186

B. (J.)? Yarbrough witnessed will of John Barber of Chester Dist.
 S. C. Dated 21 Dec. 1833. Found in Chester Co. S.C. wills

" CHESTER, S. C. _____October 17 _____ 1979

M rs. Pauline Gray Box 428 Kingston, OK 73439

TO COUNTY OF CHESTER, DR.

JUDGE OF PROBATE Mrs. Gray: We only had two Yarbroughs listed in our index prior to 1900: Vincent Yarbrough (File 96, Pkg. 1600) J. L. Brandt, Adm. (No will) --- Probated Jan. 1849 --- Our fee for copying the complete file is \$6.50. J. G. Yarbrough (spelled Yarborough on the estate papers) (File 103, Pkg. 4) --- Joe Leonard, Adm. (No will) --- Probated April 24, 1859 --- Our fee for copying the complete file is \$3.50. We have some Yarboroughs listed in our index book starting in 1918. If we can be of any further help to you, please let us know. E. K. Hardin Judge of Probate

WILL OF MOSES YARBOROUGH1

TESTAMENTUM NUNCUPATUM² Moses Yarborough late of St. Marks Parish in Craven County³ South Carolina being weak in Body but of sound and perfect memory and mind blessed be God for it do desire that I now say may be my you who are present remembered so that my Real and personal Estate be divided and disposed of in manner and form following first I do Give and Bequeath unto my Well beloved Wife Frances Yarborough during the time she shall be a Widow or until my oldest Child Elizabeth Yarborough shall come of age all my Estate Rail and personal and further that she may have the bringing up of my three Children by my former Wife until they may come of age or are married but should Frances my Wife be married again then she shall have a Childs part and my Estate both Real and Personal shall be equally divided betwix my said Wife and Jilson my youngest Son born of her Body and Eliza-beth Yarborough Ann Yarborough And William Yarborough three Children I had by another wife and further at the time of his death my Estate both Real and personal save what I shall hereafter mentioned shall be equally be divided betwixt my four Children above mentioned or to of them that my at that time be alive next I Bequeath to William Moore and George Moore two Sons of my Wife Francis by another Husband all that Plantation or Tract of Five Hundred Acres of Land lying and being on Little River a Branch of Saludy and Bounded by Land laid out to John Box Quita Hall John Manly and James Harvey to be by them and their Heirs holden and possesst forever and that further I desire Mr. Benjamin Waring and Richard Waring on a Division of our Lands Run that my part may be sold and the money arising therefrom shall to purchase negros for to help to raise my small family and then all to be divided with their future Increase amongst my four Children as is above named this with Subscribers declare to be the Intent and meaning of the Testator who departed this Life only a few hours after he had thus declared himself being the Second day of October at or near thereof the Clock in the morning and by us the third day of the same Month committed to writing as is here set forth.

Signed by us the 3rd day of October 1772

his David X Cradocks mark her Frances X Harvey mark

/s/ Samuel Wharton

Proved by Virtue of a Dedimus directed by His Excy. The Govr. to Jas. Mayson Esgr. 26th November 1772

MISSING PARTS OF THIS WILL DESTROYED IN ORIGINAL WILL BOOK

¹Craven Co., South Carolina 1771-74 Will Book, p. 280. ²Oral will dictated during last sickness before sufficient number of witnesses and later reduced to writing. ³Craven was one of the original colonial counties of South Carolina, and later became Charleston Co.

-35-

WILL OF THOMAS GRIGGS YARBBOROUGH 1

SOUTH CAROLINA

IN THE NAME OF GOD AMEN,

I Thomas Griggs Yarborough of Fairfield County and State aforesaid, being of sound and perfect mind & memory & understanding, Do, make publish pronounce and declare this to be and contain my last will and Testament, hereby revoking dissallowing and annulling all last Wills and Testaments by me made at any time heretofore, and declaring this to be and contain my last Will and Testament Imprimis, I recommend my soul to God, who gave it to me, and my Body to the Earth to be decently buried, at the direction of my Executors hereafter mentioned, and my worldly Effects after payment and satisffaction of all my just Debts and funeral expenses I give and bequeath as follows, that is to say I give and bequeath to my beloved wife Rachel Yarborough all my Estate consisting of negroes Horses Cattle and hogs with all my plantation tools and house hold furniture, for her own proper use and Behoof four with all their future Increase--and lastly, I constitute and appoint John Turner and Jesse Kirkland to be my lawful Executors to this my last will and Testament to which I have hereunto Set my hand and Seal this fifteenth day of November in the year of our Lord one thousand seven hundred and ninety nine-----

/s/ Thos Griggs Yarborough

Witness present

/s/ Martha Turner)
/s/ Elizabeth Turner)

Proven 9th day of Oct. 1800 /s/ J.W. Yongue J C P Recorded 9th Oct. 1800

lFairfield Co., South Carolina Will Book 3, p. 23. -27-

ELBERT S. YARBROUGH

"Elbert S. Yarbrough is another of the old settlers of Marion Township, having been a resident of this county since 1849. He was born May 30, 1830, in Henry County, Tenn., a son of William and Lydia (Morris) Yarbrough, natives of North Carolina. William S. Yarbrough was born in September, 1797, in Montgomery County, N.C., a son of James Yarbrough, of Irish descent. He was a fifer in the Revolutionary War. William S. Yarbrough was reared on a farm in North Carolina, and followed farming all his life. In 1820 he emigrated from Montgomery County, N.C., to Tennessee with his family and household goods in a one-horse wagon, and settled first in Montgomery County, Tenn., where he remained for about one year, then went to Henry County, Tenn., where he remained until 1849, at which time he again emigrated west, coming to this State [Arkansas] and locating in Ocuahita County, where he bought a claim of eighty acres of land, about sixty acres of which were cleared. He afterward entered 400 acres, on which he resided until his death in 1863. He and wife were both members of the Primitive Baptist Church. He was a Democrat in his political views. He was married to Miss Lydia Morris, who was born in 1798, a daughter of Jeptha Morris. Mr. Morris was a native of Scotland; his parents died while he was still quite young, and while yet a boy he was brought to this country by a colony of his countrymen and grew up in North Carolina, and served in the Revolutionary War. His wife died in 1865. She was the mother of nine children, four of whom are still living, viz: Martha (unmarried and living in Columbia County), Elbert S. (the subject of this sketch), Nathan (a minister of the Primitive Baptist Church), and Ann (who married Mr. Thomas W.A. Yarbrough, a third cousin, and now lives in Columbia County). Mr. Yarbrough came to this county when he was nineteen years of age, and has always taken an active interest in the settlement of this county. He commenced working for himself in 1852 at farm labor. In 1854 he was elected bailiff of Marion Township.

and served in that capacity for four years, until 1858, when he was appointed deputy sheriff and moved to Camden, and filled that office until 1863. He then moved back on the old homestead, where he remained until the death of his mother. On account of ill health Mr. Yarbrough did not take part in the late war. In 1865 he purchased a farm of 610 acres, which he occupied until 1887, when he sold off part of that place and purchased his present farm on which he now lives. He now owns 530 acres of land, of which 100 are under cultivation, and devotes his attention chiefly to the raising of cotton. He was married, October 27, 1859, to Prudence W. Ross, a native of this county, born in 1841, a daughter of Israel Ross, of this township, and by her was the father of five children. three of whom are still living, viz: Annie E., Ida V. and Asa E., all living at home. Both Mr. and Mrs. Yarbrough are members of the Primitive Baptist Church. Mr. Yarbrough is actively interested in politics and affiliates with the Democratic party, and takes a deep interest in all work for the good of the county."2

69

WILL OF AMBROSE YARBOROUGH

So. Carolina

In the name of God Amen I Ambrose Yarborough of Union County and State aforesaid being of Sound and Disposing Mind Memory and Understanding Do make and Publish this my last Will and Testament of and concerning my Wordly Estate of which God hath been Pleased to bless me with in manner and form following Viz. My Will is that my Executors hereafter mentioned shall make Conveyances to John Bailie Thomas Scales and Jonathan Pinnell for the Several Parcels of Land agreeable to

Biographical and Historical Memoirs of Southern Arkansas (Chicago, The Goodspeed Publishing Company, 1890), p.703. 70

my Bonds to each of them Severally for the Same and take up the Said Bonds It is also my Will that my Said Executors Sell and Dispose of any Part of my Estate whether real or Personal as they may Judge Proper for discharging my just Debts or the Support of my Family [word crossed out] Item after all my just Debts and Funeral charges are fully Satisfied and paid I give and bequeath unto my beloved Wife Mary all my Estate whether in this State or elsewhere both real and Personal for the Support of herself and the children during her natural Life and after her Decease I giveeand bequeath the whole that may then remain of my Estate both real and personal to my beloved children Ann Pinnell Jeremiah Yarborough Humphry Yarborough John Yarborough and Mary Yarborough to them their Heirs and assigns forever the Estate to be divided in five equal Parts each One fifth which after my Said Estate is divided in five equal Parts my aforesaid children shall draw Lots each for the choice of their Said fifth Part. And lastly I nominate and appoint Stephen Layton and Peter Pinnell Executors of this my last Will and Testament and declare all other Wills by me at any time heretofore made to be Void and this to be my last and only Will Dated in Union County and State aforesaid August 27th 1788

/s/ Ambrose Yarbrough (LS)

101

Signed Sealed Published and Declared by the Above Ambrose Yarborough to be his last Will and Testament in the Presence of us who at his request did in His Presence and the Presence of each other Subscribe our names as Witnesses

/s/ William Kelley

her Eliza X Alverson /s/ Tho^S Tod mark

Union Co., South Carolina Record Book 1 & 2, p.46.

1943

IN MEMORY OF WILL YARBOROUGH²

"No severer or more sudden shock ever gripped our town than that which came upon it early Friday morning. August 20. when the wires carried the tidings that William H. Yarborough, leading citizen, outstanding lawyer, a man ever of commanding presence and personality, had suddenly collapsed and gone into the beyond. This writer's acquaintance with him whom he always knew as Will, and will ever remember in the same way, covered his entire life from his first day to his last. That acquaintance became closer and more intimate when Yarborough, a mere lad, entered the school where the writer was teaching in the old Academy, a matter of 60 years ago. He came into the school from the feet of the best teacher a boy or girl ever had -- a mother of rare intellectual gifts and attainments, deeply interested in the rearing and training of her five sons and three daughters, every one of whom partook of her own intellectual brightness and strength. Yarborough showed then in grappling with those textbooks a characteristic that went with him through life--bringing to bear upon the matter in hand the best that was in him and not desisting until he had gotten the mastery as far as was possible with what he then had. Throughout his school days it landed him at the top, or he crowded the one that was there. Generally he was there alone with no crowding. He did this without show or ostentation but quietly. You scarcely noted the process until the goal was reached. This same method and purpose were his in all his after life and in all that he undertook. His activities and interests were not confined to his profession, the law, wherein, as all knew, he excelled -- more than that he towered. His reputation as a learned counselor and an able advocate was not limited by

Historical Sketches of Franklin County (Raleigh, North Carolina, Edwards and Broughton Company, 1948), pp. 275-77.

VIRGINIA TAX PAYERS

1782-87

Other Than Those Published by the United States Census

Bureau

By AUGUSTA B. FOTHERGILL and JOHN MARK NAUGLE 1 10

1940

.

852

VIRGINIANS IN THE REVOLUTION

and Reco

Yager, Henry, Inf., nbll. Yancey, ____, Captain Culpeper Mil. in 1779-80, E.

Yancey, Absalom, 10 CL, 14 CL, 1 and 10 CL.

- Yancey, Aug't, E. Yancey, Charles, Louisa Mil., rec. as Captain Nov. 12, 1781; oath Feb. Yarborough, Elisha, Hanover, 77, mpl.

- Captain Nov. 12, 1781; oath Feb. + Taroorough, Elisha, Hanover, 77, mpl. 11, 1782. Yancey, Charles, Commissary Louisa Mil., E. Yancey, James, Corp., WD. Yancey, John, Ensign and Regimental + Yarborough, Joseph (Yarbrough) Sgt., 6 CL. Commissary, James City pet. Yancey, John, Ensign and Regimental + Yarborough, Richard, Inf., nbll. Quartermaster 10 CL Jan., 8, 1777, + Yarbourgh, Joseph, E. to Mch., 1778; Captain Va, Militia : Yarbrough, Charles, Lieur., 1 Va. State 1779-1780. Quartermaster 10 CL Jan 8, 1777, to Mch., 1778; Captain Va, Militia 1779-1780. Awarded 2,666 acres as a Quartermaster.
- Yancey, John. 10 CL, awarded 100 acres.
- Yancey, Leighton, Lieut. 1st Continental Dragoons in 1778; taken prisoner at Charleston May 12, 1780; prisoner on parole to close of war. Awarded 4,444 acres. Also spelled Layton.

Yancey, Lewis, Captain, Culpeper Mil., E.

- Yancey, Lewis, Pvt., WD.
- Yancey, Lewis Davis, BW.
- Yancey, Ludwell, 6 CL, 10 CL.
- Yancey, Philemon, Ky. pens. Yancey, Richard, Captain; paid for his militia company Jan. 23, 1776.
- Yancey, Robert, Cornet 1st Continental Dragoons Mch. 20, 1777; Regimental Quartermaster Feb. 12, 1777; Lieut. in 1778; Captain June 13, 1779; tak-en prisoner at Charleston May 12, 1780; prisoner on parile to end of war. Awarded 4,666 acres. Yancie, W. Robert, apptd. Quartermas-
- ter Nov. 12, 1776.
- -, Captain Culpeper Mil. in
- Yancy, Abram, E.
- Yancy, Absolom, E. Yancy, Absolom, E. Yancy, Ambrose, Tenn. pens. Yancy, Lewis, 8 CL. Yancy, Ludwill, E. Yancy, Robert, Corner, F.

- Yancy, Robert, Cornet, E. Yant, George, IP.

Yarber, Athanasius, 11 CL, E.

Carbington, Jacob, E.

Yarboro, John, E.

Yarborough, Charles, 2nd Lieut. 1 Va. State Reg. Mch., 1777; 1st Lieut. Feb. 1. 1778; Lieut. 3rd Continental Dragoons Oct. 16, 1780; trans. to Baylor's Reg. Nov. 9, 1782; served to close of war. Man of same name had been commissioned Ensign of Minute Men from the Caroline Dis-

- - Reg., E.
 - Yarbrough, Joel, 5 CL. Caroline pens. Yarbrough, John, Corp., 2 CL.

 - Yarbrough, Joseph, Sgt., 6CL. Yarbrough, Richard, Commissioner, of Yarbrough. Dinwiddie; paid for recruiting service.
- rardley, Benjamin, Pvt., Rockingham Mil.

Yardley, John, Invalid Pension List. Also spelled Yardly.

- Yarrington, John, 7 CL. Yarrington, Oliver, Matross, 1st Artillery.
- Yarrington, Phil, Va. Battalion. Yarrington, Philip, Inf., nbll. Of Mid-
- dlesex, E.
- Yarrington, William, E. Yateman, Charles, 1 Va. State Reg.
- Yates, Anthony, awarded 100 acres. Yates, Bartholomew, Ensign 1 CL June 15, 1776; 2nd Lieut, Nov., 1776; died Jan. 9, 1777, of wounds received at Princeton Jan. 3, 1777. Awarded
- 2,666 acres.
- Yates, Bartholomew, awarded 100 acres. Yates, Edward, 4, 8 and 12 CL, 8 CL, 12 CL.
- Yates, George, Surgeon's Mate of a Va. Reg. 1779 to Jan. 1, 1783. Awarded 2,666 acres.
- Yates, George, awarded 100 acres.
- Yates, Isaac, Clark's Ill. Reg. Yates, John, Lieur, of a Va. State Reg. 1780-81; was 1st Lieut. in Edmonds Command, Artillery, in 1780; retired Apr. 13, 1782; half-pay claim WD alleges he was from Halifax and died Jan. 14, 1847. Awarded 2,666 acres.

Yates, Robert, Spotsylvania Mil., rec.

dues)

seplanation of allowations

Reno. Pensión C L - continental line

nbll-nome appeared on army register but hat not received hounty land mpl -nilitary pension list pet - petition presented to legislature (preceded by nome g county) From The Statutes at Large--collection of laws of Va. First session of Legislature 1619

(Act) Called 25 men for defense of Patomack River and 41 men out of lower part of New Kent County to be garrisoned at one place of defense between Yerburys house and Chickahominy Indian Towne Landing on Mattapony River.

From Joural of House of Burgesses of Va. Vol II

1684 Richard Yarbrough paid for services in discovering the Senerca Indians in James City.

Journal of House of Burgesses of Va. Vol II 1659-1693

Paper Pl

Feb 20, 1676 To Richard Yarberry 6000 1b of Tobacco

From Same source as above.

Atta Generall Assembly at James City 16 April 35 ye of my raigne and year of our Lord 1684 charges and levys made---New Kent Co. To Richard Yarbrough for his services several tymes in descovering the Senerca Indians and other services with Col Byrd. . 1620 lbs. tobacco

. . . Richard also paid as interpretor Xber 7, 1685

Page 281 9 Joanely 1654/60

From Calendar of State Papers Vol II--Page 270

July 30, 1781 Richard Yarbrough comr to Col Davis of Dinwiddie Co received instructions to collect and secure the estray horses and cattle left by the Enemy of the County. People learned of this and deny they have them (more about it)

Same as above P. 368 Aug. 29, 1781 Richard Yarborough informs Col. Davis he has collected 52 horses but remains about 12 more secreted. He asks for instructions (more)

Same P. 392 Sept. 5, 1781 Dinwiddie Co. about supplies and waggons.

Page 420--Sept 18, 1781 Mr. Richard Yarborough. . . has 14 mill stones constantly grinding wheat and corn and already sent 3 vessels loaded for French Troops (more.

Readned that several clairs for deepersement on the New Yorke grange Using die. To Richard Zarbarough as Interposter F20 A second e sego - Para second side i poste i sale a c d i metare o condición i meta la date interior a second of the state of the second The an ent of stand of the second the second the second the second · Jac - I de la and the second sec and the solution of the state of the solution 1 and the second sec A Set of the particular in the set of the set of the set set and another institute and and got in a mental of the The second second second second second and an and a second to the second sec and the second the second state of the second state and the second state of the s Le la construir de la construir And the second second second te stant with the second s and the second approximation of the second

LISTS OF TITHES

William Allan

147

Tithes

1

1	Tithes 3 2 2 2 1 6
	3
	~
	2
	-
	1
	6
	*
	·
	-
*******	1
	1
	2
	1
	2112122
	2
	1
******	-
	1
	1
	2
	*
	-
	<i>c</i> .
	Č.
	-
·	2
	1
	1
	2 6
	T
	1.1

A BLIGHT A BLIGHT	
Francis Wray	••••••••••••••••••••••••••••••••1
Prancis Wray	1
Peter Pettey pool Philleman Russel	
(at "Madam Elezabeth Brodnax's	quarter")
Brancis Bowers	
Edward Jackson	
Daniel Masson William Soffeld	1
William Saffold	***********************
William Salfold Joim Green	
William Green	2
Drurey Moor	
Drurey Moor Capt. Menerey Jones	***************************************
The second secon	
The reality exercises	
William Parker	***************************************

,	

For 1750

List taken by slive. Martin

Clement Read	Think
Tos. Stith	. :
Richd, Varbrough	. 1
Richd, Yarbrough	. 1
day Millions	. 1
the lookall 1 of	. 1
bury Isseball [2]	. :
-ugh Miller	. :

	T	T	1		-	-	-				14	1
				4	1				11	Stere	Ge.	
Dennis,	11		Spots.	Wright, Thomas,	1.		-		Pell	1		
Edward,	li		York	Wright, Thomas,			West.		1.	1	Din.	
Elizaboth,			Cul.	Wright, Thomas,			I a comp a	Wynne, William,	11	-1	Zont.	
Elizabeth,		15		Wright, Thomas,			1 - on p +	Wynne,Willium,	11	1 .	llenry	
Elisabeth,	11		Aug.	Wright, Thomas,	1		Ja.Cy		1	1	Mont.	
Francis,	11	11		Wright, Thomas,	1		Bed. Buck.	Wysong, Filst, Wythe, George,	11	S	,hot.	
Francis,	1	1	Jush.	Wright, William,	1		Aug.	ny the, beorge,	11	1:0	.11.Cy	
George,	11	1	Berk.	Wright, William,	11		Lin.	Yacoby, John,	11	1	Lou.	
George,	1		Berk.	Wright, William,	i	1	Fay.	Yager, Adam, Sr.,	li	6	Cul.	
Georgo,	11	1	Fuu.	Wright, William,	1	1	K.& Q.	Yager, Adum, Jr.,	1	5	Cul.	
George,			Brun.	Wright, William,	11	11	Fau.	Yager, Godfrey,	1 i	6	Cul.	
Jacob,	3	1	Acco.	Wright, William,	1	1	Acco.	Yager John.	1		1"u".	
Jacob,	1.	1	Wash.	Wright, William,	11	4	Cha, Cy		1	1	Cul.	÷ .
James,	11	11	Berk.	Wright, William,	11		Cul.	Yager, John, Jr.,		1	Cul.	
James,	11		Lun.	Wright, William,	4		Caro.	Yager Michael,	11	17	Cul.	
James,	11	11	So'n.	Wright, William.	11		Bed.	Yuger, Sumuel,	11	1	Sul.	
Janes,	11	1	Fay.	Wright, William,	11		Bed.	Yager, Susanna,		6	Cul.	
James,	11	1	Aug.	Wright, William, Jr.,	1		Bed.	Yugy, Martin,	1		Lou.	
James,	11	1	Bed.	Wright, Wm. Stanhope.	11		Brun.	Yance, Peter.	11		Lont.	
Capt.James,	11	7	Bed.	Wright, Wingfield,	1		Bed.	Yancey Ann.	1	6	Lout.	
lessce,	11		Lin.	Wrightmire, Benjumin,	11		Lou.	Yancey, Charles,	11		Leui.	
lab,	1	1	So'n.	Writ, William,	11	1	Fau.	Yancey Jeremiah,	1		Hen.	
lohn,	1		Berk.	Write, William.	1	6	K.& Q.	Yancey, Jeremiah,	11	11	Hen.	
Julm,	11		Berk.	Wroe, Grace,				Yancey, John,	11	4	Loui.	
lohnr	3		Spots.	Wroe, Original,	1			Yancey, John,	2	5	Cul.	
John,	2	15	Cul.	Wroe, Thomas,	1			Yuncey, John, Jr.,	2	9	Cul.	
ohu,	1	1	Cul.	Wroe, Hichard,	1	2	West.	Yancey, Lewis,	11	7	Cul.	
John,	11	1	Cul.	Kyutt, Edward,	1		Din.	Yancey, Luiwell,	1		Cul.	
John,	E	1	Cul.	Wyatt, Eenry,				Yancey, Mary,		10	Loui.	
atin,	11		Lun.	Wyatt, Isniy,		1	Acco.	Yuncey Mury,	1	4	Chiro.	
ohn,	11		Loui.	Wyatt, John,	2	10	K.& Q.	Yancey, Philemon,	11	2	Cul.	
lohn.	11		Lun.	Wyatt, Joseph,	1	11	K.& Q.	Yancey, Richard,	11		Cul.	
10	11		So'n.	Wyutt.Joshna,	2	7	Acco.	Yancey, Stephon,	12		Loui.	
0	11	1	Brun.	Wyatt, Katharine,		24	Pr.God	Yancey, Tyree,	111		1,011.	
olin,	1		Aug.	Wyatt, Littleton,	1	3	Acco.	Yancy, Charles,	11	14	ul.	
aling	11	1	Bud. !	Wyatt, Overstreet,	1	11	Lun.	Yancy, Lewis Davis,	11		Cul.	
dun,	11	1	Bed.	Wyatt, Michard,			K . Ke Q.	Yancy, Nathan,	1	18	1.11.Cy	
hn,	11	1	Bed.	Wyatt, Richard,		11	K.& Q.	Yarbrough, Charles,	11		ilrud.	
hn,	11	11	Bed.	Wyatt, Richard, Sr.,	3	21	Caro.	Yarbrou, h, Honry,	1	10	Caro. brun.	
٦n,	1		York	Wyatt, Richard, Jr.,	1	10	Curo.	Ynrbrough, Lewis,	1	****	Din.	
172.9	1		York	Wyatt, Suckey,		18	. & Q.	Yurbrough, Richard,	1	r.A.	Nock.	
n,	11		So'n.	Wyatt, Thomas,	1	11	F C.	Yard, Williom,	11		Din.	
39	1		Buck.	Wyatt, William,	1	7	K.le Q.	Yarmouth, Reuben,	-		Lou.	
2,	11		Buck.	Wyatt, 711111mm,	1	1 .	K.le Q.	Yntes, Alico,	11		berk.	
1.9	11		C.Mm.	Nyatt,Willing,	1			Yntes, Andrew, Yntes, helrew,	i		Lou.	
2			Phu.	Tyatt,William, Jr.,	1	1.000	Acco.	Yntam, Poujonin,	Î	1	Lou.	
uh,	11	2	Caro.	Eyett, William,	1	111	Lun.	Yntha, Charlan,	3		inote.	
n,	1	1	Cel.	Wyckoff, franc.		1 .	Lon.	Yatan, Charlent,	11		Cores.	
sla,	1		Brun.	Wyckoff, Michalau, Wyckoff, William,	1		Lou.	Yaton, Elizabeth,	1		Latte.	
Pap .	11		Bud.	Wycoff, Puter,	1	-	bork.	Intes, Elizabeth,	19	9	K.tinu.	
21,0	11		Hod.	Wycoff, Chemical,	-	1	Lou.	Yates, Garrie,	11		Laters les	
**	11	-	D1n.	Wyland, Pater,	1	1	bork.	Yatan, Jramin,	1 1	4	Corns.	
et,	-		Cul.	Wyld Willinn,	-	110	York	Yntus, John,	111		10	
	11		Buck.	Wyley, Lenjacito,	1	1000	Lin.	Yntars John,	1	3	Cul.	
tel,	11		Cul.	Wyley John	1	1	Lou.	Yntes, Jachun,	11	1	Loui.	
is is	1-	-	Lara.	Sylte, Alexander,	12	G	Hen.	Yates,Marshall,	11	4	Sec.	
12	1			Tyllu, Jambers,	ĩ		Mont.	Ynton, Michael,	1	11	ful.	
	1		Comp.	Wylic, Poter,	1		Mont.	Yataa, Michani,	1:	:51	It' in.	
	1		Camp.	Wylie, Thomas,	.1		lont.	Ynten, "Lehmel,	11	7	i centure	
	11		Brun.	Wynor, Frederick,	1		Fuy.	Ynten, Richard,	1 1	4	Cal.	
	11	1	Mont.	Tymor, John,	1		Fay.	Yates, hobert,	5	1.	E. Gro.	
	1		Cu1.	Wyne, Cherles,	1	3	Din.	Yatus, Thomas,	11		Cal.	
	11	10	Brun. 1	Wyno, John,	1		Fau.	Yatos, William,	11		bert.	
	11	1	Camp.	Wyne, Thomas,	2	18	York	Yutes, William,	11		I ud.	
			Lou.	Wyne, Thoras,	1	G	Din.	Yatos, William,	11	55	L'in.	
	1		Cero.	"ynkoop, Adrien,	1		Berk.	Yates, William,	11	1	Fou.	
	11		York	Wynkoop, Cornelius,	2		Berk.	Yeager, Absolan,	11		Lin.	
	11	2 N	Aug.	Wynn, Matthew,			Erun.	Yeeger, Andrew,	1		Aurt-	
	1	1	Euck.	Tynn, Peter,	1	14	Brun.	Yesto, Elisha,	1	1	Cul.	
	1.		Brun.	Tynne, John,			York	Yenryhin, William,	11		Eld.Cv	
	1		Acco.	Wynne, Junes,	1	1 %	CLUP.	Yoursair Jones		-		

GENERAL INDEX TO MILL BOOKS — Amelia County, Va.

AT OFFICE County Indexes Since 1888

5

Made by The Cott index Company, Columbus. Ohio Sold by C. W. Warthen Co., Lynchburg, Virginia

	a second second	NAMES				
DATE OF RECORD	SURNAME	GIVEN NAMES GIVEN NAMES ABCDEFGH IJKLMNO	GIVEN NAMES PORSTUVWXYZ	VOL. PAGE	KIND OF INSTRUM	
R	2 Jarinough		+ William	1 50	shie 174	
	yurbrough		7 2 reliance	1 51	Inventory.	
	Carbrough		+ truitan	1 58	Investory 1749	
1	Vacherages	+ Heyekiah + i jased		1 107		
1	Heinange -	+ - fired		1 .112	chece. 175	
170! to : 77	Ender a gli		4. Chorese	2.2 271	there 17	
	Purchas upp		tistion and		of nicetary	
	"Else while might	+ sources		2-2 332	whice "	
	Garbrough	+ Jordin			+ made atories	
in to inco	A. p. war		- formille .	2 . 25	thing	
	. \ /		N./	- 1 /	interes .	
······································	Time and a	· if section.	· /	3 59	3/icc	
	$ \land $		A R		att bits in a se	
1716 0. 713	1 for a col	this father of	and Bearing	4 / 2	The states	
				1 4		
7:3 - 1724	Faces		Aucarnola :	5 331	appraisement :	
P					and the second	
1-79. 1803	l'ane af	the is Enging	raw Book	6.7+8	6	

"September 1785 To the Militia of the County of Bedford, 2-2 Provisions furnished by Sundry Inhabitants of the said Franty, viz. *** To Jeremiah Yarborough, ensign 4.6 s.0 d.) *** To Jeremiah Yarborough, for do. [provisions to I-dians] 4.1 s.10 d.0 *** *9

> WILLS and ADMINISTRATIONS¹⁰ [prior to 1776]

Y 1 RBOROUGH

Bedford Co.

Jeremiah -- 1759 will Jeremiah -- 1765 Inventory of estate

Y - RBROUGH Amelia Co.

> William--1748 will William, Jr.--1749 inventory of estate Hezekiah--1754 will Moses--1756 w111 Thomas -- 1769 will Jordan -1770 will Brunswich Co. Abraham--1754 inventory of estate Cumberland Co. Edward--1757 will Prince Edward Co.

William--1771 will

YERBY

Lancaster Co. Thomas -- 1716 will Ann--1720-21 will John--1737 nuncupative will Thomas--1756 will Hannah--1761 will George -- 1765 will Elizabeth--1772 will

Footnotes

George Cabell Greer, Early Virginia Immigrants, 1623 ---1666 (Baltimore, Genealogical Publishing Co., 1960), p.374. G.G. Dodds, "House of Burgesses," The World Book Encyclo-

pedia, 1966 ed., Vol.9, p.354. H.R. Mcllwaine, Journals of the House of Burgesses of Virginia 1659/60--1693 (Richmond, Virginia State Library,

(151:

(14 '

1914), p.81. Slbid., pp.253 & 256. H.R. Mclivaine, Legislative Journals of the Council of H.R. Mclivaine, Legislative Journals of the Council of Colonial Virginia (Richmond, Virginia State Library, 1918), Vol.1, p.90.

Mcliwalne, Journals..., op. cit., p.281. "H.R. Mcliwaine, Journals of the House of Burgesses of Virginia 1752--1755 1756--1758 (Richmond, Virginia State Library, 1909), p.376, and also William Waller Hening, Statutes at Large; Laws of Virginia (Richmond, Franklin Press, 1820).

Vol.VII, p.23. William Waller Hening, Statutes at Large; Laws of Virginia (New York, R. & W. & G. Bartow, 1823), Vol.11, pp.326-8.

10Hening, op. oit., pp.207 & 211. Clayton Torrence, Virginia Wills and Administrations 1632--1800 (Richmond, The William Byrd Press, Inc., 1931), p.474.

NATHAN EARL YARBROUGH FAMILY REUNION

On Sunday, September 4th, 1966, on the grounds of the Old Union Church in Limestone County, Texas, near Grosebeck, the descendants of Nathan Earl Yarbrough held their annual reunion. Your editors attended as guests of Virgil Yarbrough.

Following an outdoor buffet style lunch, Family Chairman B.L. Henderson called the business meeting to order. The first order of business was family reports. Each of these represented a branch of the family through a son or daughter of Nathan Earl Yarbrough (b.1873, d.1952). The first was given by Virgil Yarbrough (grandson) of LaVergne, Tenn., formerly of Mt. Calm, Tex., representing the Alva Elmer Yarbrough family. The second was given by Travis Thomason (grandson) of Ft. Worth, Tex., representing the Gertrude (Yarbrough) Thomason branch. Another was given by Cecil Yarbrough (son) of Thornton, Tex., representing his branch. Mrs. Vivian (Yar-

27

OLD BLANDFORD TOMBSTONES1

AN EXACT TRANSCRIPT OF THE EPITAPHS ON ALL THE TOMBSTONES NOW EXISTING WITHIN THE ORIGINAL ENCLOSURE OF OLD BLANDFORD CHURCH YARD, NEAR PETERSBURG, VA.

Collected by C.G. Chamberlayne (1896)

(RIC)HARD

(YA)RBROUGH*

1702

Aged 87

*RICHARD YARBROUGH.--In connection with this stone the following note, taken from Slaughter's Bristol Parrish (first edition, 1846), may prove of interest:

Richard Yarbrough 1702--aged 87

The above inscription is on a soft, free-stone slab. There is a trace above the cypher, making it read 1762. From my knowledge of this stone, and acquaintance with engraving, I think 1702 was the original inscription.

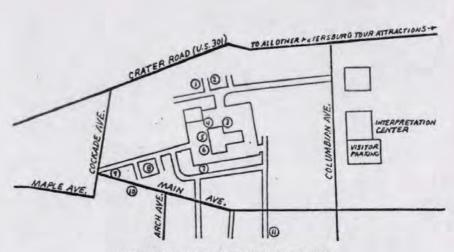
J. DAVIDSON, Keeper of Graveyard

RICHARD YARBROUGH'S TOMBSTONE TODAY



photograph supplied by Robert P. Yarbrough

¹C.G. Chamberlayne, "Old Blandford Tombstones," <u>William and</u> <u>Mary College Quarterly</u>, V (1897), pp. 230-40.



WALKING TOUR OF BLANDFORD CEMETERY

- (* Indicates graves of persons whose stories are told in the Blandford Interpretation Program.)
- * Grave of Miss Nora Fontaine Maury Davidson. Headmistress of the Confederate School, she led school children on June 9, 1865, in decorating graves of the old men and young boys who on the previous June 9th had given their lives defending Petersburg from Union invasion. From this local observance came the inspiration for national Memorial Day.
- 2. * <u>Lt. Wales Hurt</u>. Petersburg was able to muster only 129 defenders on June 9, 1864, when 1,300 Union cavalry backed by 3,000 infantry advanced on the city along the narrow Jerusalem Plank Road. Most of the defenders were civilians too young or too old for army service, patients from the hospital and inmates of the jail. Nearly half were captured, wounded or killed. But they stopped the Federal advance until Confederate reinforcements arrived to protect the city. Wales Hurt was among those killed. He was 17.
- 3 * Gravestone of Richard Scarbrough. This is the oldest gravestone in the cemetery, dating back to 1702. Scarbrough, an Englishmun, was one of the founders of Bristol Parish.
- 4. <u>Memorial to Sir William Skipwith, Baronet</u>. A descendant of the Skipwith family of Prestwould in Leicestershire, he was one of the few noblemen who left England to live in the Virginia Colony.

RECORDS ON RICHARD YARBOROUGH OF VIRIGNIA

EXCERPTS FROM Yarborough and Allied Families

Editor's note: The following excerpts from Nelle Morris Jenkin's publication, Yarborough and Allied Families, appeared in it as statements of fact, but without references. After studying the material as a whole, I concluded that this data was furnished to Mrs. Jenkins by Sen. George W. Yarbrough of Alabama, and that he had collected it in his twenty-five plus year study of the Yarbrough family. I am not re-publishing this data with the intention that it is to be used as proof of what is stated. I cannot verify its accuracy. I am, instead, giving it for use in researching the sources of the information given. Knowing Sen. Yarbrough personally, and knowing him to be very thorough and very reluctant to state facts which have not been proven, I personally feel that this is reliable data.

RICHARD YARBROUGH THE IMMIGRANT

Mr. Wagner, Herald of the College of Arms, London, England, verified in 1956, the fact that Richard Yarbrough married Frances Proctor in London in 1635, and made application for emi-

Richard Yarbrough was born ca 1615 and was married in London, England 1635, according to the College of Arms. Richard Jr., stated in court that he was born in Lincolnshire, England. He swore in court, New Kent County, Virginia, that he was 38 or thereabouts, and that Elizabeth, his wife, was 34. One cannot say for a certainty whether this was 1680 or 1690. As he said prior to that time that he was born in England, and we know that Richard and his family came to America in 1643, we will accept the date of his birth as 1642, so it must have been 1680 that he made that statement. There is evidence that Richard Jr. married Elizabeth Mason. We know that he was married to an Elizabeth--in 1680, but in 1704 his wife was Sarah. We know, too, that the women died young and that the men married right away as they had to have someone to care after the young children and be a help-

. . . Richard Yarbrough, the first immigrant, was first mentioned in court records across the Chesapeake Bay in what is called Eastern Shore, near what is now called Cape Charles . . .

. . you will see King and Queen County, and next to it King William County. It was in this section that Richard deeded

. . . In Amelia County, west and a little south of Richmond we find deeds from William, John, Richard, Jr. and Thomas, It was here that Richard Sr. gave his age as 87 in 1702. . . . 3

Richard Yarbrough, the immigrant, born 1615, died 1702, probably married several times--once to a Proctor (or maybe to two Proctors), once to a Miss Williams--and had at least the following children:4

died 1748, had wife, Ellinor before 1722 William Williams

Edmund

John

Henry

Richard Jr. one wife a Miss Whitehead one wife was Miss Mason

James Charles

Thomas

Three Girls

. . . the settlement of Richard Yarbrough, the immigrant, in 1643. He lived in or owned land in Northampton, King and Queen, King William and died in Prince George County, in 1702.

. . . We find Richard, Jr., also called Christian to distinguish him from his father, John, Thomas, William Williams, Peter and Moses in land deeds, estate settlements, Church Records and in Legal Duties in King and Queen, King William and James City Counties,5

THE IMMIGRANT

In 1654 Christian Yarblow immigrated to York Co., Virginia. Thomas Willis was the patentee or party bringing him over.6

EXTRACTS FROM KING WILLIAM COUNTY RECORDS.

1704. John Yarbrough planter, to William Aylett. Deed. Land sold and exchanged by the Chickahominy Indians with Arnold for other lands, and by said Arnold, of King and Queen, sold to John Hurt of King and Queen (St, Stephens Parish). Deed acknowledged in King and Queen Nov. 12, 1691, and by said Hurt sold to Richard Yarbrough, father of said John, as by deed acknowledged in King and Queen Feb. 12, 1695-6, and by virtue of deed for half interest conveyed from said John's brother Richard Yarbrough (P. 104-133-modern).

Nelle Morris Jenkins, Yarborough and Allied Families (Emelle, Ala.: by the author, 1961), Vol. 1, No. 1, p. 16. 2Same, Vol. 1, No. 2, p. 27.

³Same, Vol. 1, No. 1, p. 10.

⁴Same, Vol. 1, No. 2, p. 28.

Same, Vol. 1, No. 1, p. 10.

⁶George Cambell Greer, <u>Early Virginia</u> <u>Immigrants</u>, <u>1623</u>-1666 (Baltimore: Genealogical Publishing Co., 1960), p. 374, and YFM 1/24.

Virginia Magazine of History and Biography, Vol. XXIV, No. 4 (1916), p. 392.

CAVALIERS AND PIONEERS Vol. III by Nugent

Edward Yarbrough and William Yarbrough. . .400 acres (N.L.) King William Co. in St. John's Parish on west side of Long Branch on Robert Baber and Wm. Cocecham's line; 20 Feb. 1723 p. 330 Patent Book 9. 40 Shill.

Edward Yarbrough200 acres (N. L.) Caoline Co. in St. Margarets Parish between south and middle forks of Redy Swamp adjacent Wm. Cocherham; and Mongo Ingles land; Sept. 27, 1729 20 Shill. p. 400 Patent Book 13

John Sutton, Gent. 175 acres (0 & N.L.) Caroline Co. in St. Margarets Parish on south side of Mattapony River. adjacent. . .Nicholas Gilleton. . .2 Sept. 1728 p. 388. .55 acres part formerly granted said Sutton and Henry Yarbrough and 120 is the King's land adjoining. 15 shill. Pat. Book 13

Wm. Rawlins 933 acres K. William Co. St. John's Parish in Pamunkey Neck adj. Yarbrough line 28 Oct. 1702 p. 505 Pat. B. 9

Jacob Sellars 353 acres King William Co. in St. John's Parish in Pamunkey Neck adj. Yarbrough's line.

Wm Byrd 1200 acres K. William Co. between Herring Creeks beginning on north side of Ma-tapony River between Yarbrough ferry and Bird Quarlers,

John Wright of King and Queen Co. 400 acres (N.L.) King William Co. in St. Margarets Parish on branches of Polecat southwest adjacent William Yarbrough on west side of South River in Frances Durrat's line, James Taylor; Jury Smith; Timothy Chandler, and Charles Yarbrough 13 Oct. 1727, p. 288 40 Shill.

Charles Yarbrough 400 acres (N.L.) King Wm. Co. in St. Margarets Parish on south side. South River adjacent Richard Malden on west side of main road and on east side the run above the bridge. . . 17 Aug. 1725 p. 257 Patent Book 12. 40 Shill.

John Yarbrough 400 acres (N.L.) King William Co. in St. John's Parish; on north side of Reedy Swamp. . . adjacent John Sutton line and Capt. Christopher Smith. . . 17 Aug. 1725 p. 259 Patent Book 12.

Timothy Chandler 390 acres King William Co. St. Margaret's Parish between South River and Polecat beginning on Charles Yarbrough's line. CAVALIERS AND FIGHT 1 Vol. IIT by Bugent

Edward Jenings, Lacr. 570 acres King and Queen County on south side of Mattopony River on Peter White and Rich'd Yarborough by Ford's cornfield. . .29 Oct. 1695 p. 76 Patent Book 9 (surrendered 1696 and reissued 1699 June

Andrew MacCallister 86 acres King and Queen Co. in Pamunkey Neck beginning on Mattapony River. . .corner of old Richard Yarbrough's whole tract leased of Pamunkey Indians. . . .

Morris Floyd 100 acres Kirg and Queen Co. in Pamunkey Neck. 1 April 1702 p. 452. . . to Peter Whites corner and Rich'd Yarberough's new ground. . .

William Morris 366 acres King and Queen County in Pamunkey Neck on Mattapony River adjacent Hance Hendrick, his own and land of Richard Yarbrough, 1 April 1702 p. 441 (Patent Book 9

James Terry, 400 acres (N L) King William County. .a little below Falls on north side of Pamunkey River against lower end of an island. . .16 June 1714 p. 143. Imp. of 8 persons: Thos. Griggs, James Donellson, Nathaniel Colden, Eliza Woodborne, Eliza Aldredge, Thos. French, Kichard Yar brough. (Patent Book 10)

John Sulton, Richard Maulin and Thomas Terry, 600 acres (N L) King William Co. between Mattapony River and Reedy Swamp adjacent . . . Richard Yarbrough. Patent Book 10

William Yarbrough 400 acres (N.L.) King William Co. in St. John's Parish on branches of Reedy Swamp of Mattapony River and the North Anna River adjacent Robert Barber; his own; Edward and William Yarbrough; Thomas Evans and land of Mr. Inglish P Juniz 1724 p. 56 40 Chill. (Patent Book 12)

Margaret's Parish on north side of North Creek and on north side of South River in Richard Maulin's line 9 July 1724 p. 57 40 shill. (Patent Book 12

Richard Yarbrough 400 acres (N.L.) King William Co. in St. John's Parish on branches of Reedy Swamp of Mattapony River and branches of North Anna River adjacent Mr. Inglish, Edward Claybrook, Charles Evans and William and Edward Yarbrough's line 13 Oct. 1727 p. 283 40 Shill. (Patent Book 13)

Samuel Williams and William Lee 400 acres King William Co. on South side run of Herring Creek. . .a little below the mouth of a branch that heads at Edward Yarbrough's plantation. . . 2 May 1705 p. 649 Patent B. 9 THE VIRGINIA GAZETTE - Read from Microfilm at Norfolk Public Library, Norfolk, Virginia, 4 February 1986 by Karen Mazock

All extracts below are from The Virginia Gazette, Alex Purdie and John Dixon, Printers.

7 September 1769 - Page 3, Column 2:

Brunswick, August 28, 1769

I do forewarn all persons from entertaining Edward Yarbrough, my apprentice, as I am determined to prosecute those who do.

Silvanus Stokes

2 November 1769, Page 2, Column 1 (very pale and hard to read)

"Extract of a letter from Newbern in NC, Sept 14.

"Since mine to you by Captain Snow I have been a great (ful---?) by a violent nurricane which began here on Thursday the 7th instant about 6 o'clock in the evening, the wind at N.E. and to continue until 9 or 10 then shifted to S.E. and about two in the morning the tide was 10 or 11 fect above its usual heighth; about this time the wind shifted to S.W., which ocassioned the tide to fall, or it would have destroyed this town, which is already near effected. Sixty odd houses are totally destroyed, and a large number of others much damaged; eight large wharfs are tore to pieces, five white and two black people were drowned, and many others much bruised (?) in the ruins of fallen houses. The following vessels were drove from their anchors into the woods on high land, viz: Sloop Diamond, Rememberance Simmons belonging to Rhode Island; Sloop Sidney, John Oliver, and brig Sally and Betsey, Jonathan H(----) Newbern, Sloop Deborah, John Pindar, and Charming Sally, Obadiah Yarbrough, belonging to J. Smith at Newbern ...

Article goes on to described other ships damaged, damage to crops, etc. No other mention of Yarbrough in the article. From the article it appears that the Charming Sally belonged to J. Smith and the captain was Obadiah Yarbrough. THE VIRGINIA GAZETTE, 2 May 1771, Alex Purdie and John Dixon, Printers:

Page 3, Column 2:

All persons having any demands against the estate of William Yarbrough, deceased are desired to make them known to James Smith Yarbrough, in Prince Edward County, or to me in Blandford, before the 10th of September next, that provision may be made to satisfy the same; and those indebted to him are desired to make Payment soon.

Richard Yarbrough

Ibid, 1 Aug 1771, Page 1, Column 3:

NEW YORK July 15

On Monday last, in the Slopp Sukey, Captain Yarborough, in five days from worth Carolina, his Excellency William Tryon, Esquire, our newly appointed Governour, with his Lady and Daughter, arrived at the Narrows, about three o'clock in the morning, and between twelve and one came up to town; where, at his Landing, he was welcomed by a salute of fifteen guns from the Fort, to which he was conducted by the Gentlemen of the Council...

Article goes on to described the visit with no other mention of Captain Yarborough or his sloop.

4 February 1986

Pauline Gray P O Box 428 Kingston, OK 73439

Dear Pauline,

I went to the Norfolk Library today and read the microfilms with the Virginia Gazette. The earliest one they had was 1735 so I couldn't get the 1600 references.

Not all the papers are on this film. As nearly as I can figure out, there must have been some years when it was published by just Purdie or maybe Dixon was away. I did not find some of your references. I am going to copy down the list you sent me with comments. Please check it against your notes -- I am hoping that some that were not there might have been put down wrong on either my list or yours -- maybe a typo?

Capt Y, Capt of the Sukey, 1 Aug 1771, P 1 Col 3, P & D (attached)

- Mr. Yarbrough, slave of 31 May 1776, P 3 Col 3, Purdie (film had only 1 June 1776, Printer Purdie but no Mr. Yarbrough in entire paper - as it was a weekly paper, could it have been another date? I also checked 7 Jun just in case)
- Lt. Charles Y ad for deserters -Purdie, 27 Jun 1777-P3, Col 3 (27 Jun paper printed by Dixon & Hunter - No Lt. Y -- only had two columns per page. Could Purdie have been doing a separate paper at this time?)

Richard Y - accuses Joseph Jones of Toryism, Dixon, 21 Oct 1775, p3, Col 2 (No 21 Oct. Checked 27 Oct & 20 Oct. Purdie is printer at this time -- Dixon doing a separate paper?

Edward Y, apprentice, P & D, 7 Sep 1769, P 3 Col 2 (attached)

Charles of NC, Dixon, 19 Jun 1779, P3, Col 2 (Printers were Dixon & Nicolson - read entire paper. No Charles Y mentioned)

James Smith Y, P & D, 2 May 1771, P3, C 2 (attached)

Obadiah Y, Capt of Charming Sally, 2 Nov 1769, P2 Col 2 (attached)

John Nowlin, Rind, 21 Nov 1671, P 4, C 2 (too early for film)

Mr. Devens on committee to wait on Gen. Gage, P & D, 1 Dec 1774, P2 C 2 (1 Dec 1774 printer is Pinkney. Read entire paper -- no Mr. Devens and no Gen. Gage mentioned)

Wm Diven, Purdie, 4 Jul 1777, P4 Col 2. (4 Jul 1777 printer is Dixon & Hunter -- no Purdie. Read entire paper. Diven not mentioned.)

I am going to try to get to State Archives next week if weather stays clear. I'll check there for these papers. Our library doesn't know if they have them or not. There was nothing about the papers on the film in the way of explanation. I wondered if maybe there were two printed -one in Williamsburg and one maybe in James Town or some other city. Have you any idea?

As you can see, my typewriter either won't tab or it tabs all the way across the paper. It is doing the same thing with spaces.

Believe it or not -- I am stopping with two pages.

Love, Jaun

P.S. - articles are copied verbatim, spelling, punctuation, etc. I think I found a writing that puts in more commas than I do! I either put a question mark or --- when I couldn't make out the word.

ALBEMARLE COUNTY, VIRGINIA Formed 1744 from Goochland & Louisa

1748 4 July. Thomas G. Yarbourgh received 100 acres on north fork of branch of Cunningham. Patent 27, 1748-49, p. 25.

1756 16 Aug. Thomas G. Yarbrough received 400 Acres on both sides of north fork of Cunningham Creek.

-

Page 244 28 Sept. 1768

Robert Munford, Wx of Thomas Yarboro Dec'd plt.

Alex Gray Deft

Petition

3

This day came the parties by their attorneys and being fully heard It is considered by the court that the plt recover against the deft the sum of twenty-six shillings and six pence together with costs by him about his suit in this behalf expended and the deft. in mercy ?

Page 245

Ordered that Robert Munford Exr of Tho. Yarboro pay unto Jordon Yarboro 25 lb. tobacco for one days attendance as a witness for him against Gray.

> Order Book 11A 1769-1772 Amelia Co., VA Unindexed and unpaged

25 June 1770

Yarbrough's deed and memo to Major Bumfield proved by Pillars and to be recorded

27 Sept. 1770 Owen vs Yarbrough etal attachment

25 Oct. 1770

The last will and testament of Jordon Yarbrough, dec. was presented in court and sworn to by Archibald Yarbrough the Ex^r therein named proved by the oath of Hannah Yarbrough and Jno Philips two of the wittnesses thereto ordered to be recorded and on the motion of the Ex^r who entered into record with Jos Smith Yarbrough and Rich Bayley, Nat. Robertson, his securiety certificate for a probate granted.

On same page

Natt Robertson, Giles Nancy, John Payne and Wm Payne or any three to appraise the estate of Jordon Yarbrough, dec.

27 Dec. 1770

Archibald Yarborough, orphan of Tho. Yarborough, dec. made choice of Ro. Munford, Gt. for his guardian whereof he ent bond with securiety.

28 Feb. 1771 Yarbrough deed to Geo Watson with Memo and receipt proved and witnessed

28 Mar. 1771 Chambers Ex vs Yarbrough petition Judgment confessed for 23/6 and cost.

4 Apr. 1771 Owen vs Yarbrough Yarbrough & Harrison

23 May 1771 Yarbrough deed memo and receipt to George Walton fully proved by Walton and to be recorded.

23 Aug. 1771 Hatchett vs Yarbrough Ex^r Debt . Judgment confirmed and bond.

23 Apr. 1772

Hatchet Vs Yarbrough on Petition

William vs Yarbrough Ex^r Petition Parties heard and petition dismissed with cost. 25 June 1772 Wm Evans, Gent produced a commission from the Lordship the gov appointing him Capt. Sam'l Jordon, Lieut. and Achhibald Yarbrough Ensign in the militia of this County. Took oaths to his majesty person & repeated and subscribed Same date Ambrose Beasley, Richard Beasley, Sarah Beasley and Ann Yarbrough witnesses for Brooks vs Harper failing to appear (having been summoned) receives 350 lb net 27 Aug. 1772 Archibald Yarbrough comes into court and acknowledges that he has received his whole estate from Rob. Munford, Gent, his late guardian and this acquital to be recorded. Sept 1772 Ann Yarbrough witness for Brooks vs Harper attendance three days. Yarbrough Ex vs Forrest Petition Defendant not appearing, judgment for plaintiff Order Book 12 1769-1771 Amelia County, Virginia P. 55 On the petition of Jordon Yarbrough assignee William Quinn against Abraham Forrest for debt abates by the petitioners.

74 28 June 1770

An Indenture of Feafment between Henry Yarbrough of the one part and Major Brumfield of the other and a memorandum thereon endorsed were proved by the oath of William Pillow a witness thereto the same having been before proved by the oaths of two others of the witnesses and ordered to be recorded.

Oct. Court 1770 Page 140

The last will and testament of Jordon Yarboro, dec'd was proved by oaths of John Philips and Hannah Yarboro, two of witnesses thereto sworn to be Arch'd Yarboro the Executor therein named and it is ordered to be recorded and on the motion of sd, Executor who entered into and acknowledged bond with James Smith Yarboro, Rich Beasley and Nathe Robertson, his securities as the law directs certificate was granted him for obtaining a probate in due form of performanc of his will.

March Ct. 1770 Page 44 An Indenture of Feaffment between Henry Yarbrough of the one part and Major Brumfield of the other part and a memorandum thereon endorsed were proved by the affirmation of Gerald Johnson Quaker and Peter Farley two of the witnesses thereto.

Aug. Court 1770

VS

Thomas Owens plt.

Debt

James Smith Yarbrough etal Deft.

This suit abates as the

p. 146

Archibald Yarbrough, orphan of Thomas Yarbrough, dec'd and the appropriation of the court having made choice of Robert Munford, Gent for his guardian who with (not filled out) his security entered into and acknowledged their bond for securing the said orphan's estate and Indemnifying the court.

P. 204 May Court 1771

An Indenture of Feasmt between Wm Yarbrough and Sarah Yarbrough of one part and George Walton of the other part and memo and receipt thereon endorsed were fully proved by Simeon Walton the same having been before proved by oaths of Jennings Fowlks and John Robertson the other witnesses thereto and ordered to be recorded.

P. 222 June Court 1771

An Inventory and Appraisement of the estate of Jordan Yarbrough, dec'd was this day returned and ordered to be recorded.

P. 232 July Court 1771

Thomas Owen VS James Smith, Jordan Yarbrough, Sam'l Jordon and ? Harrison In Chancery. This suit is dismissed the plantiff not further prosecturing.

Aug. Court 1771 Page 258 William Hatchell plt.

VS

In debt.

Archibald Yarbrough Exr and Jordon Yarbrough, dec. deft.

This day came the plaintiff by his attorney and the deft again solemnly called came not but made default Therefore it is considered by the Court that the plaintiff recover against the said defendant thirty-nine pounds, ten shillings the debt in the declaration and his costs by him about this suit in this behalf expended to be levied of the goods and chattles of his said testator in the hands of the said defendant to be administered if so much thereof he hath but if not that then the costs are to be levied of the defendant's own proper goods. But this judgment is to be discharged by payment of nineteen pounds fifteen shillings with lawful interest thereon from the 7th day of March 1770 to the time of payment of the costs.

Book 13 of Amelia Co., Virginia Court Orders 1772-1778

Unindexed part was not paged.

27Feb. 1772

p.

165

Watson deed to Arch'd Yarbrough acknowledged, relinquished and ordered recorded Yarbrough Exr vs Forrest deft not appearing judgment of note. p. 111 27 Feb. 1773 Alex Spears vs Yarbrough debt. Belcher assignee of Jones vs Yarbrough, debt.

p. 130 23 Apr. 1773

Archibald Yarbrough listed on the jury.

Belcher vs Yarbrough. defendant not appearing judgment confirmed for plt.

p. 182 Parham vs Yarbrough deft. plea waved and judgment confess for £62.4.11 damages and cost.



Book 4a Amelia Co., VA Court Order Books 1754-1758 Reel 40 (Unpaged)

27 Oct. 1757 Yarbrough vs Jordon, dismissed at defendants cost

28 April 1757 Nichules vs Yarbrough--not guilty

Oct. 28, 1756 Hampton Wade vs Tho^SYaebrough

Petition S35.11.7 by their attorneys appeared and the court having heard the arguments on both sides judgment granted $E1.5.3\frac{1}{2}$

April 22, 1756 Deed from Sam'l Yarbrough and Sarah his wife to Moses Yarbrough approved by witnesses and recorded

The last Will and Testament of Moses Yarbrough was presented in county court by Prisilla Yarbrough, ex who made oath thereto and the same being proved by the oaths of Henry Yarborough, Richard Stone and the witnesses thereto whereupon she together with Rich Stone and Henry Yarbrough her securities acknowledge the bond.

Book 5 Amelia County Court Orders 1757-1760 Reel 40

Thomas Yarbrough, plt.

In trespass assault and Battery

William Jordon, def

By agreement of the parties it is ordered that this suit be dismissed and that the defendant pay unto the plantiff his costs.

Amelia Co Order Bock No 6 1760-1763 Reel 41

Yarbrough VS Jackson p. 6 May 22, 1760

On the petition of Thomas Yarbrough against Isaac Jackson for E2.10 with interest as by note of hand and on the defts acknowledging the same to be just it is considered that the petitioner recover against said deft the said two pounds ten shillings with lawful interest thereon from the 8th day of April 1758 to the time of payment and his cost by him in this behalf expended.

The petitioner acknowledgeth that he hath received in part satisfaction of the judgment one pound eleven shillings and nine pence.

Page 27 24 July 1760 (not in index)

Thomas Yarbrough having summoned certain witnesses to this court in order to prove a verbal gift of slaves from Samuel Jordon to the said Thomas and Hannah his wife and having proved that the said Samuel hath had ten days notice thereof On the motion of the said Thomas the court rpoceeded to examine and take the depositions of the said witnesses which were as follows.

George Currie of lawful age being first sworn deposeth and saith that in August or September one thousand seven hundred and forty-five there was a suit depending in the General court between the parties aforesaid which suit was accommodated and upon the agreement the deft delivered up to the plts a wench and three children in consieration of the suit being dismissed, but the defendent did not understand that the future claim of the plt to any other slaves for which the said suit was commenced should be thereby bound.

Thomas Anderson of lawful age first sworn deposeth and saith that about 20 years ago at different times he heard Samuel Jordon say he had given a Negro Wench Pat and her children to Hannah the now wife of Thomas Yarbro.

Which Depositions and the proof of the notice aforesaid are ordered to be recorded.

William of your brough Ex Pet ! Parties head. I pet dismissed with cat 25 June 1777 Mm Evors, Gent Produced a commission from his Lordship the good appointing him Capt Same Jorbon Lieut. + archidald yardrough Ensign in the melitic Ilkisco. Took oaths the his majesty person & of repeted & subscribes the Text. ambre Beaday, Richard Beasley, Larah Beasley and ann yedraugh evenues for Brooks 25 Harper failing to appear (channy then sommand receives 350 la not sebous ench 27 aug. 1772 achibald garbrough comes ento Court + acknowleg where he has received his whole betale from Red. munford Sent two late quarter & this & aquital to be readed Reglev under it - George Willismian Ret & an and g estate of sea theliamson his word approved by Court & sworn to by the 2d quarties to be ready Parkin Vo Yarhunger Det 6 0 Do Be Sept 1772 ann Yardraugh wilnie for Broaks Haver of 3 Days. des Richard Homodemprose des Richard , Mom & ambrose Beaders

p. 122 Henry Dickerson Jr. guardian of Susanna and Martha Powell, orphans of Henry Powell, dec. being summoned to give court security and entered into bond with Arch'd Yarbrough and Wm Beasley security.

p. 129 22 Apr. 1773 Arch'd Yarbrough on jury. p. 130 Arch'd on jury p. 140 Arch'd Yarbrough on grand jury for 27 May 1773.

Parkham vs Yarbrough, Exr--James Foster special bail payment p.

p. Ly5 Belcher plt vs Yarbrough deft. Deft not appearing, judgment confirmed. P. 179 23 July 1773

Spain vs Yarbrough plea withdrawn by plt.whereon judgment by non sum and bon and cost.

P. 222 Yarbrough deed and receipt to Jennings proved and ordered to be recorded.

p. 223. Archibald Yarbrough on grand jury. p. 234 . Belcher vs Yarbrough

p. 298 27 Oct. 1774 Yarbrough deed and memo to Abl Gray proved by three witnesses ordered to be recorded.

P. 234 Spain/Speer vs Yarbroughproved and judgment and cost.

p. 182 Putman vs Yarbrough deft. plea waved and judgment by non sum and bond

Book 14--1776-1780 Amelia Co., VA Order Books

p. 1 23 May 1776

An indenture between Archibald Yarbrough and Ann his wife on one part and Marshall Green of other part with memo and receipt hereon endorsed was acknowledged by sd archibald and Ann his wife being first privately examined came into court and relinquished her right of dower in the lands and premises conveyed in said indenture and ordered to be recorded.

27 Mar. 177p. 27

An indenture between William Wattson of one part and Archibald Yarbrough of other part was ack'd by sd William and Ann his wife after being first privately examined freely and voluntarily relinquished her right of dower in the land conveyed by her husband in the said indenture and was ordered to be recorded.

p. 115

Indenture between Archibald Yarbrough of one part and William Bell of other part acknowledged and ordered to be recorded and Ann his wife being first privately examined came into court and freely and voluntarily relinquished her right to dower in the land and premises conveyed by her said husband in the within indenture.

125

Indenture between unfilled blank Yarbrough of one part and Joseph Jennings of other commission for the privy examining of unfilled blank his wife with certificate of the execution thereof was returned and ordered to be recorded.

Order Book 15 1780-1782 Amelia Co., VA No Yarbrough found.

AMELIA COUNTY, VIRGINIA

Reel 6; Deed Books 12, 13, 14, and 15.

Deed Book 12, p. 166

1773 20 Nov. Archibald Yarbrough and wife Ann of Amelia Co. for sum of 450 lbs. paid by Wm. Jennings sells to him 400 acres on south side of Little Nottoway and bounded as as follows: Beginning at Henry Yarbrough's corner hickory on river.

Arch^d Yarbrough (Seal)

Witnesses: Simeon Walton Chas. Knight Joseph Jennings. Recorded 25 Nov. 1773 Deed Book 12 p. 166

Deed Book 13 page 75

1774 17 Mar. William Yarbrough of the Province of N. C. to Alex Gray of the same province; 130 lb. 224 acres in Amelia Co. on south side of Little Nottoway and bounded by Cold Water and lines of O'Liver Jeter, Dickerson Jennings, Jennings Fawlkes and John Fawlkes.

William Yarbrough (Seal)

Witnesses: John Winn John Beesley Dickerson Jennings Oliver Jeter Joseph Gray Recorded 27 Oct. 1774 after proved by oaths of John Winn, John Beesley and Oliver Jeter. Deed Book 13, p. 75

THIS IS AN INTERESTING ON FOR ME

Book 13 p. 289

1776 20 April. Archibald Yarborough and Ann his wife and Hannah Yarborough widow of Thomas Yarborough also Joseph Quinn of the county of Amelia, parish of Nottoway to Marston Green of same. Seventy pounds; 400 acres. . A tract of land beginning at Cabiness red oak, along his line to Thomas Yarbrough Jun^T corner white oak to Cabiness line.

The 400 acres granted to Joshua Yarbrough 20 Jan. 1747 and from him conveyed to Richard Stone who conveyed same to Alexander Erskine by deed bearing date 20 Mar. 1748 and conveyed by Alex Erskin to Thomas Yarbrough who devised it by will to Jordon Yarbrough as may appear of record. 300 acres of said land was given by Jordon Yarbrough by will to his brother the said Archibald and the remaining hundred was given by Jordon Yarbrough to Joseph Quinn as may appear of record in this county court.

Arch Yarbrough

her

Ann X Yarbrough

mark

Witnesses: Thomas Ball, John Fawlks, John Fawlks, Jr., Robert Jennings.

On next page.

1774*

17 Mar. William Yarbrough of the Province of North Carolina to Alexander Gray of same province; 130 pounds; 224 acres in Amelia Co., VA; lying & being in said county on the south side Little Nottoway & bounded by cold water & lines of Oliver Jeter or Dickerson Jennings, Jennings Fowlkes & John Fowlkes; Wits: John Winn; John Beesley, Dickerson Jennings, Oliver Jeter, Joseph Gray. Recorded Amelia Co 27 Oct 1774. DE 13, P 75

1783

16 Jun. Marriage bond for John Haines & Frances Yarborough.

Jane Yarborough marries Richard Beasley. Jane Yarborough was daughter of Archibald & Mancy (Beasley) Yarborough. Richard Beasley was the son of William Beasley & Ann Jennings.

1792

The road crossing Lazaretta Creek just below Royall's & Jeter's Mill Seat (Dyson's) shown to have been called Yarborough's Road. Nottaway Deed Book 1, p 275.



Book 13 page 289 continued

The deed between Archibald and Ann his wife and Hannah and Joseph Quinn and Marston Green was ordered recorded after oaths of Archibald Yarbrough and Ann his wife who was privately examined. Book 13 p. 289

Note: What puzzled me was that neither Hanna nor Joseph Quinn signed the deed nor were they examined to have it recorded. Perhaps Samuel sold Micajah's land and didn't even mention that it was land he had been will to him by his father.

Book 14, p. 30

1777 7 Mar. William Watson of Amelia Co., Nottoway Parish to Archibald Yarbrough of the same for 182 lbs, 204 acres sold on east side Mill Creek beginning at the mouth of a small branch to Pulliam Road. . .Richard Beasleys to branch to beginning.

Book 14, page 30

Book 14 p. 299

1778 20 Mar. Arch Yarbrough of Amelia County to William Bell of same 400 lbs., 204 acres. . .Watsons Mill Creek, Pullum's road, Woodson's line to beginning

William Watson

Arch^d Yarbrough (Seal)

ŝ

Ann prively examined and recorded 26 Mar. 1778 Book 14, p. 299.

Book 14, page 321

1778

30 Mar. The Commonwealth of Virginia by the grace of God. To Edmund Booker and Thomas Bolling Munford, Gentlemen, greeting. Whereas Archibald Yarbrough and Ann his wife by their certain indenture of bargain and sale bearing the date 23 Nov. 1773 have sold and conveyed unto Wm Jennings the Fee simple estate of and in 400 acres of land with appurtenances lying on Little Nottoway River, Parish of Nottoway, County of Amelia.

Ann cannot conveniently travel to court of our said county to make acknowledgement of said conveyance; Therefore, we do give unto you or any two of you power to receive the acknowledgement which she shall be willing to make before you of the conveyance aforesaid contianed in the said indenture which is hereto annexed and we do command you that you do personally go to the said Ann and examine her privately and apart from the said Arch her husband whither she doth the same freely and voluntarily whithout his persuasions or threats. . The same to be recorded and witnessed by Thomas G. Peachy, clerk 30th Mar. 1778.

hey brough the report and had it recorded 30th Mar. 1778. B. 14, p. 321

Amelia Co. Marriages

18 May 1756 Jeter, James and Percilla Yarbrough who signs her own consent. Persella Yarbrough

To Locate Family Name by Front Indea GENERAL INDEX TO DEEDS, ETC. - GRANTORS, AMELIA COUNTY, VA Cott's Patent Index Systems - Manufactured by OTT PRINTING AND INDEXING CO. Columbus, O. GRANTORS GIVEN NAMES GIVEN MAMES FAMILY NAMES PORSTUVWYZ GRANTEES Kind of Instrument arborough Joshua Richard Stones Deed /749 erbrough Hezekiah Samuel Gabriel Fowlkes Jr Dead 1752 10 Hezekiah Saml John Fowlkes Deed 1753 10 Thomas John Yarbrough Deed 1933 10 Thos Thomas Yarbrough Jr Deed 1753 do Thom Jeff Wallace Deed 1754 10 Lioses Gabriel Fowlkes etal Deed 1754 0 Betty John James Lay Dead 1755 Sarah 0 Samuel Moses Yarbrough Deed 1756 Sarah 0 Samuel Hugh Chambers Deed 1758 0 Henry Martha William Jennings NA. Deed 1>60 Sarah Samuel William George. Deed 1762 0 Henry Major Brumfield Deed 1770 -Sarah BH William & George Walton Dead 1771 Archd Wm Jennings Deed 17 William 172 Alexander Gray Deed

GENERAL INDEX TO DEEDS, ETC.-GRANTEES, AMELIA COUNTY, VA.

GRANTEES	GIVEN NAMES A B C D E F G H	GIVEN NAMES I J K L M N O	GIVEN NAMES PORSTUVWYZ	GRANTORS	Kind of	
farbrough					Instrument	Book Page
brough		John		Thomas Yarbrough	Deed	1 100
do			Thomas Jr	Then Varbar		4 493
do				Thos Yarbrough	Deed	4 517
do	The many	Moses		Samuel Yarbrough etal	Deed	5 433
	Henry			John Hampton	Deed	arra.
ao			Thomas		0000	8 693
do				Alexr Erskine	Deed	9 70
			William	John Winn		1. 22 . 11
do	Archibald			And the second states of the	Deed.	12 168 1
	- And		A. J. A. M.	W Watson	Deed	14 30 -

GENERAL INDEX TO WILL BOOKS - Amelia County, Va.

PAT OFFICE Clies MCatte An Identifying Trade Mark

Made by The Cott Index Company, Columbus. Ohio Sold by C. W. Warthen Co., Lynchburg, Virginia

DATE OF RECORD	NAMES						A CARLER P		
	SURNAME	GIVEN NAMES ABCDEFGH	GIVEN NAMES	GIVEN NAMES PORSTUVWXYZ	VOL.	PAGE	KIND OF	INSTRUMENT	
1734 to 1761.	Yarbrough -			William .		1	thic .	1748	
"	Yarbrough Varbrough		Le martin	thelian .	11	58	Inventory drivertary	1749	
	Harbrough .	Heykiah	Macce		1	1	this	1754	
17:1 to 1771	l'éch i à	;		Thomas 7.	1	5	chice +	1769	
*	yarbrough Yarbrough	1	Jordon	Thomas	2-2-	332	Annextery chile	1770	
174 to 1780	Garbrough .		Jordon	Samuel	-		Anventory There		
	young		Marchai				2 hier		
1786 -0 1793	none of	this	fetter of	Vin Book	. 4				
1793 20 1799	gring	-		Aucanna	5	531	appraise	ment	
1799 4 1803	none of	the	Letter ; ;	y in Book	6.	7+8	•		

GENERAL INDEX TO DEEDS, ETC.-GRANTORS, AMELIA COUNTY, VA.

Cott's Patent Index Systems -- Manufactured by THE COTT PRINTING AND INDEXING CO., Column

RANTORS	GIVEN NAMES A B C D E F G H	GIVEN NAMES I J K L M N O	GIVEN NAMES PORSTUVWYZ	GRANTEES	Kind of Instrument	Book	Page	Ye Re
ough etal	Archd			Joseph Motley	Deed	13	121	1'
	Ann Archd		1.	Marston Green	Deed	13	289	1'
	Archd			William Bell	Deed	14	299	1'

AMELIA COUNTY, VIRGINIA WILLS

Book I page 50,1748

William Yarbrough of Amelia County on 19 of July 1748 made his will. He names his wife Elliner, daughter, Priscilla, children, Anne Higgons, Samuel Yarbough, Carrinhapuck Anderson, William Yarbrough, Hezekiah Yarbrough, Moses Yarbrough, Micajah Yarbrough and grand daughter, Priscilla Robertson. Wataae Witnesses: Charles Irby, Richard Yarbrough and Richard Yarbrough, Jr. presented and recorded Dec. 16, 1748 by wife Elliner, William and Hezekiah administrators. Book 1 page 107

Amelia County, Nottoway Parish Mar. 3, 1756 Moses Yarbrough makes will leaving everything to his sister, Priscilla Yarbrough. Witnesses: Thomas Yarbrough, Henry Yarbrough and Richard Stones. Recorded April 22, 1756.

Book 2x page 271 1754

Hezekiah Yarbrough that will Mar. 4, 1754 leaving everything to his sister Priscilla Yarbrough and brother, Moses Yarbrough.

Witnesses: John Smith, Henry Yarbrough and Richard Holt. Recorded June 27, 1754.

Book 2X page 332

Jordon Yarbrough makes will January 3, 1770 leaving his property to sister Janny Yarbrough, sister Catherine Yarbrough, brother Archibald. I give to Joseph Quinn one hundred Acres of Land to be Laid off when my brother thinks fit. Morton Green and brother executor Witnesses Marge Quinn X (her mark), John Philips, Hannah Yarbrough At a court held for Amelia County the 25th day of October 1770 This will was proved by the oaths of John Philips and Hannah Yarbrough two of the witnesses thereto sworn to by Archibald Yarbrough one of the Executors therein named and ordered to be recorded. And on motion of the said executor who entered into bond as the law directs Certificate for obtaining a probate in one form is granted him.

Book 2x page 272 1769

Thomas Yarbrough of Nottoway Parish in the County of Amelia made his will 20th day of October 1768. Names his wife Hannah Yarbrough, son Jordan daughter, Hannah Yarbrough, daughter, Mary, grandson Thomas, Yarbrough, daughter Jane Yarbrough, daughter Catherine Yarbrough, son Archibald Yarbrough. Friend, Robert Minford, executor. Witnesses: Oliver Jeter, John Robertson, Dickerson Jennings, and William Jennings.

RESEARCH ON JOSHUA YARBROUGH CONTINUED

AMELIA COUNTY, VIRGINIA RECORDS

⁴ Deed Book 3, Page 295 20 Oct. 1749 ⁴ Joshua Yarbrough of Amelia County sold to Richard Stones of same county for sum of twenty pounds currant money of Virginia, 400 acres lying on the head of Whetstone Creek in the Fork of Nottoway in County of Amelia. . .beginning at Cabonia corner. . .to Tho. Yarbrough's corner Joshua Yarbrough

1700

Sarah the wife of the said Joshua being examined privately relinquished her right of dower in the said convoyed by the said dee d.

- Deed Book 4, p. 385 1752Hezekiah Yarbrough and Samuel Yarbrough to Gabriel Fowlkes, Jr.
- + Deed Book 4, p. 395 1752 Hezekiah Yarbrough and Samuel Yarbrough to John Fowlkes

+ Deed Book 4 p. 493 1753 Thomas Yarbrough to John Yarbrough

+ Deed Book 4 p. 517 1753 + Thomas Yarbrough to Thomas Yarbrough, Jr.

y Deed Book 5, p. 141 1754 Thomas Yarbrough to Jeff Wallace

A Deed Book 5 p. 154 1754 Moses Yarbrough to Gabriel Fowlkes etal

John and Betty Yarbrough to James May Deed Book 5, p. 342 1755

+ Deed book 5 p. 433, 1756 Samuel and Sarah Yarbrough to Moses Yarbrough

4 Deed Book 6, p. 275, 1759 Samfuel and Sarah Yarbrough to Hugh Chambers

Deed Book 7, p. 321, 1760 Henry and "artha Yarbrough to William Jennings

* Deed Book 7, p. 689, 1762 Samuel and Sarah Yarbrough to William George

+ Deed Book 11 p. 144, 1770 Henry Yarbrough to Major Brunfield

+ Deed Book 11 p. 268, 1771 William and Sarah Yarbrough to George Walton

Deed Book 12, p. 166 1773 Arch'd Yarbrough to Win Jennings

+ Deed Book 13 p. 75, 1774 William Yarbrough to Alexander Gray

¿ Deed Book 13 p. 121 1775 Arch'd Yarbrough etal to Joseph Motley

, Deed Book 13 p. 289, 1776 Arch'd Yarbrough and Ann Yarbrough to Marston Green

+ Deed Book 14, p. 299, 1778 Arch'd Yarbrough to William Bell

P Deed Book 8, p. 692, 1765, Henry Yarbrough from John Hampton

+ Deed Book 9, p. 70, 1766 Thomas Yarbroug from Alexr Haskins

Deed Book 12, p. 168, 1773 William Yarbrougy from John Winn

WILL OF JORDAN YARBROUGH¹

In The Name of god Amen January the third day one Thousand Seven hundred and Seventy I Do Make and ordane [sic] this My last will and Testament-----Item I give and bequeath to My Loving Sister Fanny Yarbrough two Negros [sio] winna & Ceaser to her & her heirs for Ever----Item I give to My loving Sister Catherine Yarbrough two hundred Acres of Land which Land I am Now Setling [sio] with one Negro Named Isach Cold Ronisom to her and her heirs for Ever------Item I give Joseph quinn one hundred Acres of Land to be Laid of [sic] wher [sic] My Brother thinks fit-----Item I give to My Loving brother Archibald Yarbrough The Rest of My Lands which is three hundred Acres to gether [sic] with one Negro named B [unintelligible] And All The Rest of My Estate both Reale [sio] and personel [sio] to him and his heirs he paying My Debts-----I do revoke all wills by Me here to fore Made & Do Make Constitute and appouint [eic] Marylon G [unintelligible] and My Loving Brother Executors of this My Last will and Testament----Signed Seald [sio] published & Deliveard [sic] in presence of

/s/ Jordan Yarbrough

Mary her quinn mark

John ^{his} philips mark

/s/ Hannah Yarbrough

¹Ameilia County, Virginia Will Book 2X, p. 332.

-84-

At Court held for Amelia County the 25 day of October 1770 This Will was proved by the oath of John Phillips and Hannah Yarbrough two of the Witnesses thereto sworn to by Archibald Yarbrough one of the Executors therein named and ordered to be Recorded And on Motion of the said Executors who entered into Bond as the law directs Certificate for Obtaining probate in one form is granted him Teste

/s/John Pride Jr.

THE SECOND FEDERAL CENSUS OF EDGEFIELD COUNTY, SOUTH CAROLINA--1800²



Ishom Yarbrough, the only Yarbrough listed in the 1800 Federal Census of Edgefield County, South Carolina, was enumerated as a Sojourner.

¹Carlee McClendon, The First and Second Federal Censuses of Edgefield County, South Carolina (Columbia, S.C., University of South Carolina Printing Service 1959-60), p. 15.

-85-

from Documented Notes on Jennings and Allied Families

Wm Jennings, Jun. and wife Agnes of Nottoway Parish, Amelia Co., a deed to Robt. Jennings of Hanover Co. Nov. 10, 1773, tract of land on Nottoway River in Am Amelia Co. containing 250 acres beginning at corner of Archelaus Yarbrough's on south side of said River and joining John Fowlkes, including part of land said Jennings purchased of Henry Yarbrough Deed Book 12 page 170

William Jennings Jun. and wife, Agnes of Nottoway Parish, Amelia Co. a deed to Oliver Jeter of same place, 25 Oct. 1774, 16 acres in fork of Nottoway, it being part of 400 acres granted to said Jennings by Archibald Yarbrough by deed 23 Nov. 1773. Witness: Archibald Yarbrough, Dickerson Jennings, Joel Hundley. D. Bk 13 page 67.

Gabriel Fowlkes, Nottoway Parish, Amelia Co., Va.

John Jowlkes, St. Martin Parish, Hanover Co.

A deed from Moses Yarbrough of Nottoway Parish, Amelia Co. 23 May 1754 800 acres lying in Amelia Co. on Nottoway River being part of a patent granted to Samuel, William, Hezekiah and Moses Yarbrough dated June 5, 1746, lying on both sides of Little Nottoway River and Mallory's Creek; adjoining lands of Bumpass and West. Deed Bk. 5 page 154

William Jennings of Amelia to John Fowlkes 25 Feb. 1769, 54 acres lying on N. side of Little Nottoway River adjoining William Yarbrough D. Bk 10 p. 195

Thomas Yarbrough witnessed deed between Percillah Ginams (Jennings) 11 Aug 1815 Morgan Co. Ga. land lying on waters of Little River (D Bk F. page 420

Same page another deed same names and date-all that fraction on Boundary Line by 50 and 12½ acres of lot 49 being on waters of Rockey Creek the 12½ acres deeded to sd Percilah Ginans by Thos. Yarbrough. Wit. Thomas Yarbrough, Thos. Rutlege, and Russell Rutledge.

Thomas Yarbrough witnessed will of Presullah Ginons, Morgan Co. 11 Aug. 1815 probated 6 Nov. 1815

YARBROUGH

EEDFORD COUNTY, VIRGINIA Formed 1753 from Albemarle & Lunenburg Counties

1758

15 Sep. Jeremiah Yarborough will; prov. 26 Mar 1759: Wife Hannah-all property for ten years; sons Charles & John; daughter Mille; mentions 440 acres on Stanton River. Wits: Robert Barber, Hugh Crockett, Henry Smith. Book _____, P

1761

7 Aug. Charles and John Yarbrough received 428 acres of land on north side of Staunton River on both sides of Hail's Creek. Patent 34 1756-62, page 918 Drumenick Co. Va

Pall Jack Sist 1748

John Zarhurengh in Col Edwards Diet. Richard Yarburough in Aterling Clack Diel. Richard Yarberough in 1: 1 1 1

alishon ya higge James Yacksength Aders of Brundwich Cl Richard gachrough

el a finger

stille - Invidence & Burewicke 1754 Will Bal 3 R. 123 1777 W.B 4 P. 525

5 FANC

3 17

7 19

of free of

Sti

AM

5 13

7 -

1747

1745

1762

1763

1772

2.7

530

1.7

.9

173 1771 Valia 2 marsh Stat Silver and the set - - 21 di nome - 11/35 Bunswerk CE. Di 1720 - 1975 by Hay Thate Richard Zawargh your demaratic Ce . 100, Claims grun grant one dist 2 - Burnante les Rusie Genge, Lunivadie, Guenake, amilia, Sureskurg I micklenkung & to settle claims

BRUNSWICK COUNTY, VIRGINIA

The following poll list for 1748 gives the names of the residents of Brunswick voting for representatives in the House of Burgesses for the sessions of October, 1748, and April, 1749, which resulted in the election of Sterling Clark and Drury Stith. . .

Poll for Col. Edwards

John Yarburough

Poll for Drury Stith

Richard Yarburough

Poll for Sterling Clack

Rich^d Yarburough John Yarburough

Deeds of Brunswick Co.

 1747 Richard Yarbrough of St. Andrews Parish in the county of Brunswich
 (Feb. 2) to Francis Price 300 acres on north side of RattleSnake Creek in the county of Brunswick. . .George Simms's Land. . .School House Spring Branch. . .William Simms's land. . .John Simms's Spring Branch. Witnesses: Robt. Campbell and Stephen Senter. DB 3 page 299

1748 John Yarbrough Deed Book 3 page 435

1762 James Yarbrough of Brunswick Co. purchases from Robert Bailey of (Apr. 2) same county for thirty pounds 370 acres. . .Finnie's line. . .Hezekiah Throwers line. no witnesses. DB 7, page 107

- 1763 19 Apr. William Morris, Brunswick Co., VA to Richard Yarbrough of Naherin Parish, Brunswick Co. 386 acres on Branch of Grassey Creek, Lunenburg Co. recorded in Lunenburg Co., VA Bk 9, p. 94
- 1768 Thomas Griggs Yarbrough DB 9 page 109
- 1764 Richard Yarbrough, Brunswick Co. to Wm Pitchford, Brunswick Co. 186 acres on Branch of Grassey Cr. in Lunenburg Co., VA. Bk. 8, 7.48.

1770 Henry Yarbrough DB 9, page 646

1771 Lewis Yarbrough DB 10, page 173

1785 William Yarbrough Will Book 2, page 508

William Yarbrough of Brunswick Co sold to Edward Thrower for 10 pounds, 50 acres, part of nine hundred and seventy-five acres that was granted to Robert Bailey of Brunswick Co. by a patent from Williamsburg lying in Brunswick Co. on branches of upper prong of Hicks's Creek . . . on Road from Bracey's to Rattle Snake Chappel on Hezekiah Throwers line. . . along the road to a Poplar, thence along William Yarbrough's

1748

YARBROUGH

BRUNSWICK COUNTY, VIRGINIA Formed 1720 from Prince George, Isle of Wight & Surry Counties

- 1747 2 Feb. Richard Yarbrough of St. Andrews Parish in the County of Brunswick to Francis Price, 200 acres on north side of RattleSnake Creek in the County of Brunswick; George Simms's land; School House Spring Branch; William Simms's land; John Simms's Spring Branch. Wits: Robt. Campbell and Stephen Senter. DB 3, Page 299.
- 1748-9 Poll list gives names of the residents of Brunswick voting for representatives in the House of Burgesses for the sessions of October 1748 and April, 1749 which resulted in the election of Sterling Clark & Drury Stith:

	r Col Edwards r Drury Stith	John Yarburough Richard Yarburough
	r Sterling Clark	Richd. Yarburough &
		John Yarburough
Wm & Ma	ry Quarterly, Vol	XXVI, p 59, 64. See also 4 YFM 7

1.747

1748

5 Mar. Richard Yarbrough of Brunswick Co. purchased from John Simms of Surry Co. 300 A on n. side Rattlesnake Creek in Brunswick Co. to tract patented to George Simms thence to school house spring branch, down branch to Meadow branch to William Simms line to John Simms John Yarbrough - Deed Book 3, page 435 Spring Branch. Wits

Spring Branch. Wi John Yarbrough James Sanior David Townes Deed Book 3 pages 299-301

1754 Abraham Yarborough Inventory. Will Book 3, p 123.

1760* 20 Aug. James Yarbrough & Daniel Williams, 600 acres in Brunswick County; Gibb's corner on Ravenscroft's line; Pulney's line; Gibb's line. PB 34, p 694-5.

1762

2 Apr. James Yarbrough of Brunswick Co purchased from Robert Bailey of same county; 30 pounds; 370 acres; Finnie's line; Hezekiah Throwers line. No witnesses. DB 7, p 107.

1763 19 Apr. William Morris of St. Andreas Parish, Brunswick Co., to Richard Yarbrough of Maherin Parish, Brunswick Co., Va, 386 acres on branch of Grassey Creek. Recorded Lunenburg Co Deed Book 9, p. 94

YARBROUGH

FRUNSWICK COUNTY, VIRGINIA Formed 1720 from Prince George, Isle of Wight & Surry Counties

1754 Abraham Yarborough Inventory. Will Book 3, p. 123.

1760* 20 Aug. James Yarbrough & Daniel Williams, 600 acres in Brunswick County; Gibb's corner on Ravenscroft's line; Pulney's line; Gibb's line. PE 34, p 694-5

1769* 7 Sep. Notice dated 28 Aug 1769 which appeared in the Virginia Gazette: Prunswick - I do forewarn all persons from entertaining Edward Yarbrough, my apprentice, as I am determined to prosecute those who do. Silvanus Stokes. The Virginia Gazette, Alex Purdie & John Dixon Printers, Page 3, Column 2.

1777*

28 Oct. James Yarborough will. Co of Brunswick, Parrish of Meherrin, "weak of body", Names: Wife, Mary - plantation for her lifetime; son William - plantation after his mother's death; Dau Amy one bed & furniture. Rest of estate to wife for life then divided between son William & dau Amy. Exrs: son William; wife, Mary. Wits: Sterling Harwell, Samuel Yarborough. Pro 22 Dec 1777. WB 4, p 525.

1819*

Rev. Pension Application of John R. Pailey - states he is aged 62 or 63; enlisted for three years in Brunswick Co., Va about Aug or Sept 1776. Application filed Bath Co., KY. 20 Jun 1825 - Bath Co Ky, Mary Yarbrough, aged 67, makes affidavit about her brother John Bayley's military service. Later this case was proven to be a fraud as the John Bailey in the service died in Nelson Co., Ky without children. (in affidavit of Robert Baily & Mark Love it is stated that John Bailey had five small children by his second wife.) Va Rev. Pension Applications, compiled by John Frederick Dorman, Vol 3, Washington, D.C., 1959, p 87-88.

CAROLINE COUNTY, VIRGINIA

1743 St. Margaret's Parish. Permission given to build a house of worship on the lands of Charles Yarbrough, a short distance south of the south fork of the south River (Campbell's Creek) (For Bull Church. Colonial Caroline.

1743 10 Mar. Suit in Chancery between William Yarborough and Diana his wife and William Lawson, Executor of Estate of John Smith, Gent. is continued. OB 1741-46, p 263 (Note: William Lawson was the nephew of John Smith)

1744 8 Mar. On petition of Sarah Parrott ordered her license for keeping an ordinary be renewed who with William Yarbrough, her security acknowledged their bond. OB 1744-46, p.

1745 13 Sep. Prior to this date William Durrett died leaving wife Ann (Yarbrough) Durrett surviving him.

1745 Jun 11. Joshua Yarbrough and Abraham Yarbrough ordered to assist in road repair. OB 1741-46, p.

 1745 14 Feb. John Yarbrough's deed of lease and release of land indented to James Turner proved by Sam'l Norman, Jacob Johns and Richard Yarbrough Suit in chancery. William Yarbrough and Diana his wife against witness ther William Lawson Executor, etc. of John Smith, Gent. OB 1746-1748, to Apphia, p 5.

John, acknow her right of dower in the land.

It is ordered Roger Quarles, Christopher Thompkins, Charles Yarborough and Daniel Tompkins appraise the estate of William Higgins. OB 1746-48, p. 22

Suit in chancery. William Yarborough and his wife Diana vs William Lawson, executor Est of John Smith. In consideration of the bill ... it is ordered that the complainant recover 19.9.04 pounds current money. OB 1746-48, p 39

1747

Charles Yarbrough acknowledged his deed of land indented to the Vestry of St. Pargaret's Parish for Bull Church) 8 May 1747 @B 1746-1748

1748

10 Jun. Last will and testament of John Yarborough was presented in Court by James Hurt, all of the executors therein named and proved by Augt. Leftwich and Samuel Suchett, two of the witnesses. OB $\frac{174b}{11}$ $\frac{114b}{p}$ $\frac{84}{24}$

CAROLINE COUNTY, VIRGINIA

1836

12 Dec. Marriage bond of Elizabeth J. Yarbrough and Thomas Jones. Henry M. Yarbrough, Bondsman

1851

8 Oct. Marriage bond of Martha Ann Yarbrough and James Madison. Thomas Jones, bondsman.

INDEX TO CAROLINE CO., VA ORDER BOOK 1732-1740

Part 1 1732-34

 Yarbrough, Abraham
 page 58

 Charles
 36, 81,

 John
 82

 Thomas
 2, 82

 Thomas Griggs
 11

 William
 6, 8, 13, 16, 35, 44, 45, 67

Part 2 1734-5 - 1737

Yarbrough,	Edward James Eliza, wife of	30, 33, 70, 73, 12, 63, 93, 96 73, 60, 100, 74
	Edward	33, 70, 63, 93, 96
	Joshua	43, 74 (Jan. 15, 1736/7)
	Richard	11, 19
	William	39, 107
	John	13, 20, 19, 9, 20, 15, 52
	Thomas	13, 88
	Abraham	43, 60, 68
	Henry	101
	Charles	101, 99

Part 3 1744 - 46

Yarbrough,	Apphia Charles Diana John Lazarus Richard Thomas Grigg William	59 30 59 15 54	1, 40, 41, 7 4, 25, 51, 6 9), 42	31 (wife of William)
Order Book Yarbrough,	1746-1754 Charles Diana John Lazarus William	21 5, 61 67	746-1748 , 22 39 , 84 ; £3, 84 39	
	Charles 8 Lazarus 61, 8 William 32	35	Part 4 17 Yarbrough,	52-1754 Charles 20, 28, 60 Lazarus 17 William 2 Jeremiah 47, 64

Caroline County, VA Order Book 1732-1740 (Mf Reel 13, VA State Archives)

11 May 1732 Jury: John Robinson, John Morgan, Thos. Herndon, John Bell, THOMAS YARBROUGH, William Harmon, Jno. Nichols, John Latham, William Taylor, John Hurt, Rich'd Williams & Anthony Arnold

.....

- Jury: Anthony Arnold, John Normand, Sam'l Normand, Thomas Richason, Michael Ginney, Jno. Latham, Timothy C handler, William Terrell, James Colling, Thos. Fortune, WM. YARBROUGH & Richard Williams
- 10 Aug 1732 Jury: Geo. Hoomes, John Ellis, John Downer, John Nichols, Richard Turner, Wm. Carr, George Goodlow, Robert Smith, Anth'y Arnold, Benj. Downer, WILLIAM YARBROUGH & Thomas Hackett
- 12 Oct 1732 Court ordered that John Johns, Lewis Turner, Jacob (?) THOMAS GRIGGS YARBROUGH, Thomas Morris, Isaac Allen, Abraham Allen, Wm. Oglivie, Robert Baber, Thomas Birch and their people assist in clearing the road from the forest of Needwood to Norman's ferry
- 10 May 1733 Jury: William Harrison, Robert Baber, Thos. Carr, John Downs, John Nichols, CHARLES YARBROUGH, Jno. Miller, Jno. Balle, William Duratt, Thos. Harrison, John Downer, John Latham, Rich'd Williams & Anthony Arnold
- 12 Jul 1733 Jury: John Pickett Jr, Thomas White, Roger Quarles, WM. YARBROUGH, William Carr, George Parham, James Nowell, Rob't Dudley, James Turner, Henry White & William Bramblett
- 10 Jan 1733/34 The petition brought by James Terry Executor of Edward Bradley deceased, again ABRAHAM YARBROUGH is dismissed

The petition brought by Sarah Cookson Executor of Edward Bradley deceased, against ABRAHAM YARBROUGH is dismissed

The petition brought by Sarah Cookson Exc'r of Edward Bradley dec'd against Josiah Woods is dismissed

- 10 Oct 1734 Grand Jury: John Plant, John Sutton, Rob't Tomkins, Wm. Brown, Edward Rouse, John Holloway, CHARLES YARBROUGH, Jas. Herndon Jr, Thomas Durham, Timothy Chambers, Jno. Perry Jr, James Lindsay, Thos. Bullard, James Pendleton & William Terrell
 - Petition brough by Jno. Anderson Gent, plaintiff against JOHN YARBROUGH & THOMAS YARBROUGH defendants; Judgement to said Plf against said defs for 2L 7 shillings, and, 9L in current money which they are ordered to pay Plf with costs
- 12 Sep 1735 Ordered that John Sutton pay RICHARD YARBROUCH JR 700 lbs. of tobacco for four days attendance (at court) as an evidence against John Terrell, coming and going 40 miles four times with costs
- 15 Jan 1736/37 In action on case between JAMES YARBROUGH by EDW. YARBROUGH his next friend Plf, against Robert Baber & John Buttler, Def's a jury was sworn in, found for Plf, awarded 3L current money with attorney's fees and costs

Caroline Co, VA OB 1732-1740, cont'd

...

15 Jan 1736/37 Ordered that THOMAS YARBROUGH pay Thomas Burch 50 lbs. of tobacco for two days attendance as an evidence against Baber and Buttler, with costs for him

> It is ordered that JAMES YARBROUGH pay JOSHUA YARBROUGH 50 lbs. of tobacco for two days attendance as an evidence for him in the case against Baber and Buttler

> It is ordered that JAMES YARBROUGH pay William Cockerham 50 lbs of tobacco for two days attendance as an evidence against Baber

12 Feb 1736/37 Petition brought by Robert Holloway against THOMAS YARBROUGH is continued

10 Jun 1737 Action of trespass tween CHARLES YARBROUGH plaintiff and Jeremiah Swan defendant, a jury found for the plaintiff and awarded the sum of 2L 10 shillings in current money

12 Nov 1737 The petition of EDWARD YARBROUGH is rejected

11 Mar 1737/38 A case between John Bradley plf against JAMES YARBROUGH deft-"This day came the parties by their attornies;" a jury found for the plaintiff. A motion by defendant was recorded and the court ordered that the plaintiff take nothing but his bill, and the defendant go hence without day and that he record his cost against the plaintiff

> Ordered that John Bradley pay Ann Allen 100 lbs. of tobacco for four days attendance in court as an evidence against J. YARBROUGH with costs

12 May 1738 Grand Jury: John Bradly, Thomas Walker, William Marshall, Michael Ginney, Thos. Forson, CHARLES YARBROUGH, Dan'l Tompkins, William Duratt, Wm. Conner, John Thomas, Jonathon Johnson, Henry Burch, John George, Rob't Tompkins & Charles Walden

11 Aug 1738 THOMAS YARBROUGH acknowledged his deed and livery of seizin of land indented to CHARLES YARBROUGH which on his motion is admitted to record

9 Feb 1738/39 RIGHARD YARBROUGH acknowledged his deeds of lease and release of land indented to Michael Parriott which on his motion are ordered to be recorded

9 Mar 1738/9 In action on case between Francis Duratt plaintiff against WILLIAM YARBROUGH it was referred to next court

10 Aug 1739 WILLIAM YARBRCUGH and EINER his wife, she first being privately examind, acknowledged their deeds of lease and release of land indented to John May which on his motion are ordered to be recorded

" Jury sworn in: Duncan Bohannon, Wm. Harrison, WILLIAM YARBROUGH, William Southworth, Thos. Roy, Wm. Burdett, John Dyer, George March, John Owens, William Marshall, Thos. Harmon & Jno Rolls Caroline Co, VA OE 1732-1740, cont'd

14 Dec 1739 Petition of J?(James, page torn) YARBROUGH and his taking of the oath as appointed by law (..torn..) by administrators certificate granted him for obtaining letters of administration of the estate of Philemon Hurt deceased, and with William Duratt and William Evins his surety acknowledged their bond for the same. Court ordered that Henry Burk, John Johns, James Turner and John Sutton, or any three of them being first sworn before a justice of peace, do appraise the estate of Philemon Hurt deceased in money and return their proceedings

8 Jun 1739 Paul Pigg acknowledged deeds of lease and release of lands which were proved by the oaths of Geo. Goodloe, CHARLES YARBROUGH and Christopher Accuff and ordered to be recorded

-0-

14 Mar 1739/40 Jury named in a case of trespass: Edward Herndon, William Southworth, Henry Woodcock, Thomas Bankes, Nathaniel Fogg, Jeremiah Rawlins, CHARLES YARBROUCH and Joseph Heavill.

Caroline County, VA Misc. Records (Mf Reel 39 VA State Archives)

State Archives reel 39 is a curious mixture of records. <u>Rule 1790-1796</u> is a list of the suits in Chancery, of which there were NO YARBROUGH's in the records. <u>Surveys 1729-1752</u> is a few pages of surveyor's field notes found in Campbell County, Kentucky in 1923. The book of field notes belonged to R. C. Brooks, surveyor for Caroline County, Virginia. Brooks was evidently brought in to settle boundary disputes, thus was a sort of adjudicator. Another record book entitled <u>Proceedings of the Committee of Safety 1774-1776</u> was actually Caroline County business including such things as, examination of the books of the merchants of Port Royal; setting the price of cotton and wool; the approval of a payment to a commissioner for his trip to Baltimore to secure supplies; approval to sell a cargo of coal that had arrived on the ship Favorite; the raising of arms and ammunition for use of the county; grain for the relief of the Bostonians; and, seven pounds of powder to each person, plus the names of those named to serve in the county militia. It was noted:

29 Feb 1776 "Upon the resignation of Richard Duratt, Charles Yarbrough is elected ensign to Capt. Charles Vinson."

The ledger titled Proceedings 1774-1776 fell into private hands and in another handwriting another set of records was entered on the blank or unused pages of the original book. The dates ran from 1812 to the 1880's and some of the entries appear to be those of a storekeeper/merchant. Example: 1816 - Crop -of tobacco, John Seal overseer. A list of the hogs killed for each year; on 4 Nov 1830 was a notation "began to strip tobacco." Several pages even bore the word "problems" with a completed mathematical lesson thereon!

Of all the above mentioned records on reel 39, only the election of CHARLES YARBROUGH as an ensign of militia was found.

Frances Lockwood Comanche, TX 76442

11 Apr 1986

CAROLINA COUNTY, VA. Order Book 1732 - 1740

Part 1 1732-34

P. 58 Abraham Yarbrough Jan. 10, 1733/4 p. 118 of Order Book (original) Petition. Sarah Coockson, Executrix of Edward Bradley agt. Abraham Yarbrough. Dismissed.

p. 36 Charles Yarbrough 10 May 1733 On Jury.

. p. Cl Charles Yarbrough 8 Nov. 1734 on grand jury

- p. 82 John and Thomas Yarbrough 8 Nov. 1734 Petition. Jno Anderson, Gent. against John and Thomas Yarbrough. Judgment is granted the plaintiff for £2.79 current money 8 Nov. 1734.
- p. 2 Thomas Yarbrough on jury 11 May 1732

p. 17. Thomas Griggs Oct. 12, 1732. He (among a number of others) ordered by court to assist in clearing road from the Forest of Needwood to Norman's Ferry. ρ 43

P. 6 William Yarbrough 13 July 1732 On jury.

p. 8 William Yarbrough 13 July 1732. on jury of another case

p. 13 William Yarbrough 10 Aug. 1732 on jury.

p. 16 William Yarbrough 14 Sept. 1732 p. 41 of Order Book. Action on case. William Yarbrough agt, Jno Randall. Dismissed.

p. 35 10 May 1733 William Yarbrough on grand jury.

p. 44 12 July 1733 William Yarbrough on jury.

p. 45 12 July 1733 William Yarbrough on jury.

p. 67 11 April 1734 William Yarbrough on jury.

Part 2 1734/5 - 1737

p. 30 Edward Yarbrough 13 Feb. 1735/6 Action on case. Head Lynch Gent. agt. Edward Yarbrough. dismissed.

p. 33 Edward, Eliza and Abraham Yarbrough 12 Mar. 1735/6 Edward Yarbrough acknowledged his deeds of lease and release of land indented to John Wyat. Eliza the wife of Edward relinquished her right of dower.

Edward Yarbrough acknowledged his deed and livery and seizin of land indented to Abraham Yarbrough. Eliza his wife relinquished her right of dower.

They 10 Cherles yardrough on Juny. 1733

Part 2 1734/5-1737 Continued

- p. 70 Edward Yarbrough 14 Jan. 1736/7 On petition of Wm. Oglivie it's ordered that Edward Yarbrough and Eliza, his wife, be summoned to next court to give him counter security.
- p. 73 Edward and James Yarbrough 15 Jan. 1736/7 p. 393 of Order Book Action on case. James Yarbrough by Edward Yarbrough his next friend against Robert Baber and John Buttler. Jury find for Plaintiff L.3 current money damages. Wn Beverly, foreman of jury.
- p. 12 12 Nov. 1735 Edward Yarbrough Petition of Edward Yarbrough rejected.
- p. 63 Edward and Eliza Yarbrough 8 Oct. 1736 On petition of William Ogilvie, it's ordered Eliza Allen alias Yarbrough be summoned to next court.
- parts and an and a second and a
- p. 93 Edward and Eliza Yarbrough 14 May 1737 Upon petition of Wm. Ogilvie, it's ordered that Edward Yarbrough and Eliza, his wife, give Ogilvie counter security or deliver up the estate of Abraham Allen.
- p. 96 Same as p. 93 above. 10 June 1737
- p. 60 James Yarbrough (p. 371 of Order Book) 10 Sept. 1736 Action in case. James Yarbrough against Robert Baber Judgment is granted plaintiff by Nikil diat, unless the defendant plead next court.
- p. 100 8 July 1737 p 436 of order book Action on case, John Bradley against James Yarbrough. Judgment is granted plaintiff by Nikil dicit unless defendant plead next time.
- p. 74 James and JoshaYarbrough 15 Jan. 1736/7 It's ordered James Yarbrough pay Thomas Burch . . . Josha Yarbrough. . . William Cockerham (each) 50 pounds of tobacco for 2 days attendance as an evidence for him against Baber and Butler.
- p. 11 (13 June 1735) Richard Yarbrough, Jr. acknowledged his deed of lease and release indented to Rich'd Yarbroughnan Moulden.
- p. 16 8 Aug. 1735 Richard Yarbrough on jury.
- p. 19 John Sutton ordered to pay Richard Yarbrough, Junr. 720 pound of tobacco for four days attendance as evidence for him agt. John Terrell and coming and going 40 miles 4 times.
- p. 39 William Yarbrough Grand jury 14 May 1736
- p. 107 William Yarbrough Jury 9 Sept 1737
- p. 13 Thomas Yarbrough 13 June 1735 action on the case. John Garratt

Part 2 1734/5-1737 Continued

- p. 70 Edward Yarbrough 14 Jan. 1736/7 On petition of Wm. Oglivie it's ordered that Edward Yarbrough and Eliza, his wife, be summoned to next court to give him counter security.
- p. 73 dedward and James Yarbrough 15 Jan. 1736/7 p. 393 of Order Book Action on case. James Yarbrough by Edward Yarbrough his next friend against Robert Baber and John Buttler. Jury find for Plaintiff EF3 current money damages. Wh Beverly, foreman of jury.
- p. 12 12 Nov. 1735 ^{*}Edward Yarbrough Petition of Edward Yarbrough rejected.
- p. 63 Edward and Eliza Yarbrough 8 Oct. 1736 On petition of William Ogilvie, it's ordered Eliza Allen alias Yarbrough be summoned to next court.
- p. 93 *Edward and Eliza Yarbrough 14 May 1737 Upon petition of Wm. Ogilvie, it's ordered that Edward Yarbrough and Eliza, his wife, give Ogilvie counter security or deliver up the estate of Abraham Allen.
- p. 96 Same as p. 93 above. 10 June 1737
- p. 60 † James Yarbrough (p. 371 of Order Book) 10 Sept. 1736 Action in case. + James Yarbrough against Robert Baber Judgment is granted plaintiff by Nikil diat unless the defendant plead next court.
- p. 100 8 July 1737 p 436 of order book Action on case. John Bradley against James Yarbrough. Judgment is granted plaintiff by Nikil dicit unless defendant plead next time.
- p. 74 James and Josha Yarbrough 15 Jan. 1736/7 It's ordered James Yarbrough pay Thomas Burch . . . Josha Yarbrough. . . William Cockerham (each) 50 pounds of tobacco for 2 days attendance as an evidence for him against Baber and Butler.
- p. 119 (13 June 1735) Richard Yarbrough, Jr. acknowledged his deed of lease and release indented to Rich'd Yarbroughnan Moulden.
- p. 16 +8 Aug. 1735 Richard Yarbrough on jury.
- p. 19 + John Sutton ordered to pay Richard Yarbrough, Junr. 720 pound of tobacco for four days attendance as evidence for him agt. John Terrell and coming and going 40 miles 4 times.
- p. 394 William Yarbrough Grand jury 14 May 1736
- p. 107~William Yarbrough Jury 9 Sept 1737
- p. 13, Thomas Yarbrough 13 June 1735 action on the case. John Garratt

Part 2 1734/5-1737 contnued

agt. Jno Yarbrough. Thomas Yarbrough entered himself special bail for the defendant. Judgment is granted the plainfiff. Judgment is granted the plaintiff by nikel Dicit unless the defendant plead next court.

p. 43 Joshua Yarbrough Jan. 15, 1736/7

On petition of Henry Isbell it's ordered that _____, _____,Joshua Yarbrough and Abraham Yarbrough be added to Isbell's gang and assist him in keeping the road in repair.

p. 101 Henry Yarbrough 8 July 1737 p. 438 Order Book

It is ordered that Charles Yarbrough pay Henry Yarbrough 25 lbs. of tobacco for one day's attendance as an evidence for him against Jeremiah Swan.

- p. 88 Thomas Yarbrough 13 May 1737 Petition. Robert Holloway against Thomas Yarbrough. Dismissed.
 - p. 9 John Yarbrough 9 May 1735 Action on case.
 - p. 19 John Yarbrough on Jury 12 Sept. 1735
 - p. 13 Look at John Yarbrough and Thomas Yarbrough
 - p. 20 John Yarbrough 10 Oct. 1735. Action on Case. John Garratt against John Yarbrough
 - p. 60 Abraham Yarbrough 10 Sept 1736 Charles Goodall against Abraham Yarbrough. Dismissed.
 - p. 68 Abraham Yarbrough 12 Nov. 1736 Petition Charles Goodall against Abraham Yarbrough dismissed.
 - p. 99 Charles Yarbrough 8 July 1737 (p. 434) Action of trespass. Charles Yarbrough against Jeremiah Swan (Jury named) find plaintiff 5.10 lb current money.
 - p. 15 John Yarbrough 8 Aug. 1739 John Garratt against John Yarbrough. Defendant not appearing, indement is granted against him and Henry Isbell his security for what shall appear justly due unless defendant appear at next court.
 - p. 52 Joha (n)? Yarbrough 13 Aug. 1736 John Yarbrough against Frans Bearding. Dismissed
 - p. 80 Jno Yarbrough 12 Feb. 1736/7 p. 404 of Order Book Petition. Jane Webber, executrix of Henry Webber, Gent. against Jno. Yarbrough. It's considered by court that plantiff recover 2.30 pounds of tobacco.

Carolina Co. Id Order Book 1740-1746 1740-1742 Pt 1 alacahom 18 yashrough, Charles 7, 53, 73 Juggs 7, 40, 62 Thomas 5-2 7 Chas georgiary 14 hav. 1740. 1: 40 Gring . 11 Lept 1741 Petition Samuel Geneick agt Griggir. mannent granted Petitionen F 1.10 62 Arigg 9. april 1742 On Felition of 21 m Lund + Thim & very arkered Digg of your counter security for atmin & estate of Philemond that or delines up to other the estate 2 52 The man - one of alters induling Charles new church with keep it up 12 mai 1741/2:

P73 13 day 1242 Thomas a sugar way delongery & thates If. asjudgen to the 8 year ata Judge a sugar girl 11 111 11 to the name yeard. 1 1x Killicham Ztaringen 's bled & hargain + state to charles Istanum, los Derrich they Bung. Failing , Tom Hand in tarming the man dort chief

Caroline Co. da . Order Book 1780-1746 Pt 2 17.42-3 - 1.744 pury Jury guord inquesting Jarbrough Charles 32.33 40 46 13 57.61 Marine This wood to by g Stony Joch Heller 13 57.61 Marine This wood to by g Stony Joch Hell 13 Cayarum 74 - Mary 1744 Retilion Layorus 24. againist Layarum 74 - Mary 1744 Retilion Layorus 24. againist Themes 32, 38 Thomas Many achuraletge dud indicat Thomas Higgs 52, 68, 71 William 68 Them & Thomas Huggs P. 68. 3 July 1744 allachment, Prudence Lynch, elecutry & C & Head Lynch Esqu, agt the estate of the misely specific that for you entere himself specific that for the defendant . 10 mar 1743/4 P. 52 Thomas sugg attachment. Prudence Lynch "reject of above - John Townsene, Constable "make Leftwich It is ordered that the freit summer augt. Leftwich It is ordered that their summer augt. de leclare what grater g J & He has in his hand

71 Thos. S. 10 aug 1744 Suit on allebarent, Prudence Lynch (ex etc.) It is considered F 1. 13. 4 Current money P. 6. 1 Chirles to be one of 4 to expressed solale of Those. Ham

Caroline Co. The Order Bock 1732-120 Part 3 1737-1740. Tjarhrough gund jung 12 may 1738 Charles 12, 25, 53, 80-81,25 p.25- & Thomas 24. Ochnowledged his deed th lining of singing gland indented to Chas. 24. 12aug 1738 P. 53 8 June 1735-Saul Piscon deed & lease & release of hand intertide them & menoon fromed by Dog Dindlas Charles, 2 par + Chudopher accup P 80 Juny 14 mor 1738/40 P. 81 Juny " " " another coal A. 95 Juny 13 June 1740 Elner P. 62 Fack it Wim 24. Elphia P80 book up John S. P. 72 On Petition & D. L _ J Zacheough Certificate is granted here for Ablaining letters of Divlemer Huit, dwith The Surset & Uni Eren

ber - appearer southof the there. Ja. P. 8 - 11ma 1737/8 uction on Core Join Fradley ast dat fashrough, Junip, Her Filling & I find John P. 80 John & Elphia his wife acknowledge deeds is leave I release I land intended to John Hayley 14 March 1739/46 Joseph p. 95 - Reiner Utehur Haphens and Joseph 2. annield 13 June 1746 Richard P. 42 to 9716 1738/9 Richard 2. ach nowledged the deelig linal & release of sain's underten i Michel Paring Themas P. 25 look at Chas for William y. & Elner his wife as knowledge un beed y leval & reliever y hand indented. the then Mary William 23, 62; 64 P: 53 Cection on Case & navis Runath agt Non That wagte nomes any I find In plantiff + 4 sterling diringe John Duffin, foromen P.62 Junip 10 ang 17 39 ales 67. another Las. leno

security the constructing of iter -tread appedial source pa. P.8 - 11ma 1737/8 iction on Core Jain Findley ast dat. Sparkrough, June, Her Filley & I find for defendant John P. 80. John & Cephing his wife acknowledge deeds is lease I release & land intented to John Harfey 14 March 17 39/40 Joseph p. 95 - Receiver Wither Hapkens lest weeph 24. anneald 13 June 174 Richard P. 42 to 97:61738/9 Richard 2. actimoreledged the deel of lind & release of saint indenter i Michal Parist Thomas P. 25 look at the for William y. & Elner his wife a knowlege in beed y lease & reliever y land intented The then Ming William 53,62,64 p: 53 action on case I remain Aunt agt Non Zjarkovigh - Thomas Jung I find In plantiff & 4 sterling dermage John Duffer, Frieman P.62 Junip 10 aug 11 39 also 67. another leso

Part 3 of Caroline Co., Va. Order Book 1744-46

page 59. John Yarbrough 14 Feb. 1745

John Yarbrough's deeds of lease and release of land indented to James Turner proved by Sam'l Normen, Jacobs Johns and Richard Yarbrough witness thereto. Apphia, wife of John, acknowledges her right of dower in the land.

4

- page 54 Thomas Griggs Yarbrough 14 Dec. 1745 Scier facias. Prudence Lynch, executrix of Head Lynch, Esqr. against Thomas Griggs Yarbrough and William Yarbrough. To renew a judgment granted 10 Aug. 1744 for £ 1.13.3
- page 40 Charles Yarbrough 13 Sept. 1745
 - On petition of Ann Durrett. It is ordered she have administration of the estate of William Durrettwho with Charles Yarbrough her security acknowledge their bond.
- page 8 William Yarbrough 8 Mar. 1744 On petition of Sarah Parrott ordered her license for keeping ordinary be renewed who with William Yarbrough, her security acknowledge their bond.
- page 30 Lazarus Yarbrough 15 June 1745 Petition. Gedian Marr against Lazarius Yarbrough. Dismissed.
- page 42 4 Sept. 1745 Lazarus Yarbrough Petition. Gedian Marr against Lazarus Yarbrough. Judgment granted petitioner £ 2.10
- page 51 William Yarbrough 13 Dec. 1745 Suit in Chancery. William Yarbrough and Diana, his wife, against Wm. Lawson executor of John Smith, Gent. It's ordered (4 men named) state and settle account in difference between them.
- page 61. 14 Feb. 1745/6William and Diana, his wife Suit in Chancery. Same as page 51 above.
- page 25 William and Diana Yarbrough 14 Redaxck June 1745 Suit in Chancery. William Yarbrough and Diana, his wife, against Wm. Lawson, executor of John Smith, Gent. The respondant not having yet answered, it is considered by the court that he be fined 2 sh 6 d if he does not put in his answer in next court.
- page 4 William Yarbrough and Diana, his wife 11 Jan. 1744/5 Suit in Chancery. William Yarbrough and Diana, his wife, against Wm. Lawson, 3 men appointed to settle account between the parties.

1745 Jachun & akishom Zjarkesugh orkered to advert

CAROLINE COUNTY, VIRGINIA ORDER BOOKS 1746-1754

Part 1 1746-1748

- p. 21 Charles Yarbrough 8 May 1747 Charles Yarbrough acknowledged his deed of land indented to Vestry of St Margaret's Parish.
- p. 22 Charles Yarbrough 12 June 1747 Charles Yarbrough and others ordered to appraise the estate of Wm Higgins.
- p. 5 William and Diana 13 Feb. 1746/7 Suit in Chancery. William Yarbrough and Diana, his fife, against William Lawson, executor of John Smith, Gent. By consent of parties it's ordered that James Taylor, Thomas Buckmer, Robt. Farish, John Baylor and Thomas Joshnson, Gent. do settle the accounts in difference between them and make a full report.
- p. 39 Suit in Chancery. William and Diana Yarbrough WilliamYarbrough and Diana, his wife, against William Lawson, executor of John Smith Gent. In consideration of bill, answer and report by James Taylor, Thomas Buckner, Robert Farish, John Baylor and Thomas Johnson, it's ordered that complainant recover £ 19.9.0% current money.
- p. 61 John Yarbrough 10 June 1748 (page 84 of Order Book.) Last will and testament of John Yarbrough presented in court by James Hurt, one of executors therein named and proved by Augt. Leftwich and Samuel Suckett, two of witnesses.
- p. 84 John Yarbrough's inventory returned 9 Sept. 1748

Lazarus Yarbrough pages 67, 83, 84. Only looked up one and then didn't write the page number. It was as follows.

Lazarus Yarbrough witness for James, a prisoner.

Part 2 1748-1750

- p. 8 Charles Yarbrough 13 Jan. 1748/9 Charles Yarbrough and others to view convenient way for a road to go over Richard Murry's mill dam.
- p. 61 Lazarus Yarbrough 11 Dec. 1749 Petition. William Gray against Lazarus Yarbrough. Judgment granted plantiff E2.7.3
- p. 87 Lazarus Yarbrough 14 July 1750 Petition John Townsend against Lazarus Yarbrough. Judgment granted plantiff E 3.5
- p. 32. William Yarbrough 9 June 1749 Petition William Yarbrough against David Griffin. Judgment granted him F2.3

CAROLINE COUNTY, VIRGINIA Order Books 1746-1758 1750 - 1754

Part 3 1750-1752

p. 10 (Richard Yarbrough 14 Dec. 1750

On motion of William Weller by Bartho. Durnet, his guardian, and by consent of Richard Yarbrough who married the widow of William Weller, it's ordered that William Tyler, Chr. Tompkins, Jos. Stevens and Daniel Tompkins set apart Weller's estate between his widow and child and lay off the widow's dower in the land.

p. 32 + Lazarus Yarbrough 12 July 1751

Action of trespass on case George Keeling and Co. against Lazarus Yarborough Defendant not appearing judgment is granted against defendant and Rich'd Whitehead, his security for what shall appear due unless he answer the suit.

p. 48 Lazarus Yarborough 16 Nov. 1751

p. 66 + Lazarus Yarbrough 14 July 1752 George Keeling and Co. against Lazarus Yarbrough. Trespass on Cass. Plantiff receives E 6.2.1 current money damage. George Muse, for foreman of jury 14 July 1752

p. 11, Charles Yarbrough and others to appraise the estate of Jho Owen 14 Dec. 1750.

p. 85 Jeremiah Yarbrough On petition On petition of Bartho. Durrett it's ordered he have administration of estate of James Debrisee who with Jeremiah Yarbrough and John Roney acknowledged their bond. It's ordered Wm. Tyler, Charles Yarbrough, Frans. Durrett, and Ambrose Kemp appraise estate of James Debrisee.

Part 4 1752-1754

p. 2 William Yarbrough 12 Oct. 1752 (p. 351 of Order Book)

William Yarborough being admitted to choose a guardian, made choice of Mathew Pettross who with Edmond Taylor acknowledged bond.

p. 17 Lazarus Yarbrough Petition Petition Phillemon Jones against Lazerous Yarborough. Judgment is granted the plaintiff for £ 2.5 current money.

p. 28 Charles Yarbrough May 10, 1753 Appointed overseer of road from Dyers' Ordinary by Sandfeild's to South River.

p. 20 + Charles 8 Feb. 1753. same as page 28.

p. 60 + Charles Yarbrough 8 Nov. 1753 Court laid county levy Charles Yarbrough per account 75

p. 47 (Jeremiah Yarbrough 10 Aug. 1753 Petition. Thomas Coutt against Jeremiah Yarbrough. Judgment granted the plaintiff for E 4.5.6.

p. 64. Jeremiah Yarborough 10 Nov. 1753 Action of Debt. Bartho Durrett against Pauld Degenerational Content of the Station of Debt. Bartho Durrett against George Hoomes Gent., late Sheriff for E 14.1 current money. Dismissed against Devenport, bar 10 Nov. 1753. Campbell--COLONIAL CAROLINE, A HISTORY OF CAROLINE COUNTY, VIRGINIA

- 1762 Lazarus Yarbrough" farming equipment sold at auction to satisfy judgment of William Spillar, a local merchant.
- p. 314 1728 Richard Yarbrough 400 acres between branches of Reedy Swamp of North Anna. (This is also in land records of the county)
- D. 313 + 1727 + William Yarbrough 250 acres north side South Fork of South River adjacent to Francis Durrett.
- p. 312 1725 John Yarbrough 400 acres North side Reedy Swamp adjacent John Sutton

+ 1724 + William Yarbrough 400 acres forest between Reedy Creek and North Anna.

- p. 312 1725 Charles Yarbrough 400 acres south side of South River beginning at Richard Mauldin's line.
 - † 1723 + William Yarbrough 400 acres on west side of Long Branch adjacent to Robert Baker and William Cockran
- p. 315 1729 Edward Yarbrough 200 acres south fork of Middle Fork of Reedy Swamp

🚜 1757 - William Yarbrough, ward -- Matthew Peatross, guardian.

1759 Humphrey Tampkins--decedent; ⁽Charles Yarbrough and Christopher Tomkins, Robert Tomkins, executors or administrators (divided by)

p. 72 +1747+ John Yarbrough--decedent; John Hurt, Exec. or Adm.

- p. -71 1739--Philemon Hurt--decedent; Griggs Yarbrough, Exec. or Adm.
- p. 471 1737 Abraham Allen-decedent; Edward Yarbrough, Exec. or Adm.
- p. 455 1776 Charles Yarbrough--decedent; ??? exec. or adm.
- p. 435 1776 Francis Tomkins--decedent: Robert Tomkins, Roger Quales, Francis Durrett and James Yarbrough, exec. & Adm.
- p. 436 1777 James Yarbrough--decedent; liary Yarbrough, Exec. or Adm.
- p. 492, 1772 John Yarbrough--ward; + Charles Yarbrough, guardian
- p. 494 / 1777 Eenjamin Yarbrough (Charles) -- ward; Poger Quarles, guar lien.

D .

Tax Evadors- (this was common place) 171: - Charles Verbrough and James Varbrough (among others) concealed tithes- fined 51° lbs of tobacco per tithe.

Charles Varbrough, William Varbrough, Criggs Varbrough and Charles Varbrough (no 9 times served) CAMPBELL--COLONIAL CAROLINE, A HISTORY OF CAROLINE COUNTY, VA. (continued)

- p. 100 Several entries about Bull Church of St. Margarets Parish--to the effect that Bull Church had been said to be the oldest church in the parish but entries about Bull Church didn't begin in Order Books until 1743 and Charles Yarbrough didn't come into court and acknowledge his deed for the church lot to the vestry of the parish until 1747 so Bull Church was not as old as the Chesterfield Church as had been claimed.
- p. 413 License issued for tavern operators:

1767-7776---James Yarbrough---Bull Creek

p. 313

Grantee

Timothy Chandler 390 acres forest between South River and Polecat. adjacent Chandler and Charles Yarbrough.

p. 313 Freeholders (large slaveholders, young slaves registered) 1732-1753 Charles Yarbrough 2

From Wingfield's HISTORY OF CAROLINA COUNTY, VIRGINIA

Land Records: Edward Yarbrough 200 acres, Sept. 27, 1729 Book 13, p. 400 (also found in Va. Co. Records by Crozier)

Charles yarbrough Contintinal time 3 years Caroline &.

1840 . agnes yorkrough , Caroline Co. aged 74 yrs. Va Rev. Pensioners

Caroline Co. Reveanal Property Sect 1783 white do 16 mg do for prove Croce and be for the prove of the proves of t

Caroline Cc. Co. Marriage Bands 24 Jan 12,1836 - Themas Jones & Elyaketh Dec. 12,1836 - Themas Jones & Elyaketh I. Yarbreugh; security. Henry M. Zjarbrough.

File vend you a copy. Va Venealogist, Vol 16, p. 148, " & wrett Family" "He (Barthacomew Quirett) ... mentioned in Caroline to (va) records ... 12 May 1749 was Security, with iliciam Tyler, for Jarak Waller as administratrix of ililiam Walter " Larden Co Va Order Book 1746-54 Q. 148. ".... 14 Nec 1750 on Tration of William Weller og Dartho Durrett his quardian and by consent of Richd. Jarborough who married the Widow of William Weller, it's ordered ilm. Tyles, The. Tompkins, ins. Stevens, and Land Tomplind set apart Weller's estate between viden's sures in the land." I careline 30 Va 06 1746-54, p 2.40 "13 Aug 1752 - Bartholomew Durrett granted adm. on the estate of James ifebrise, .. Jermiak garbereugh ... bondeman Va Den - Val 17 p- " Durrett " contil.

"illm Durrett d'. prior to 13 , Sep 1745

in Caroline E., Va. He married ann

-2-

DINWIDDIE CO, VIRGINIA

1779 VA Rent Rolls and Tax Lists Yarbrough, Richard, Dinwiddie 1779

1781 30 July Richard Yarbrough commander to Col. Davis, July 30, 1781 (CALENDAR OF STATE PAPERS VOL I, p. 270) Extracts: received instructions to collect and secure the estray horses and cattle left by the enemy of the county. People learned of this and deny they have them.

- 1781 29 Aug. Richard Yarborough informs Col. Davis he has collected 52 horses but there remains about 12 more secreted. . .asks for instructions. (Ibid p. 270)
- 1781 Capt. R. Yarborough to Col. Davis Sept 5, 1781, Dinwiddie Co., about supplies and waggons. (Ibid p. 392)
- 1781 18 Sept. Mr. Richard Yarborough has 14 mill stones constantly grinding wheat and corn and already sent 3 vessels loaded for French troops. . . (Ibid, p. 420)

1782 Personal Property List Dinwiddie Co., 1782 A list of Tithes & Taxable Property taken by Joseph Johns, Gent, 10 Apr. 1782. Richard Yarbrough 1 (21 and over); 11 (whites 16-21); 11 (Neg^r over 16) 4 (Neg^r under 16); 24 (horses) (From William and Mary College Quarterly Historical Magazine, Vol. XXVI, p. 253.)

YARFROUGH HALIFAX COUNTY, VIRGINIA Formed 1752 from Lunenburg Co.

1761

9 Jan. John Harrison Will names wife: Sarah; eldest son, James; sons: John, Andrew, Richard & Isam; daus: Mary, Anne, Martha & Elizabeth. Exrs: John Chisum "my friend", John Williams Daniel, "my wife's brother"; Sarah Harrison, my wife. Wits: Joseph Collins, Francis Luck & Thomas Greenwood.

John's son Andrew had a son Thomas. Thomas Harrison was a Maj. in Rev. War & married as his second wife -1768, Goochland Co., Va.- Mary Kannon, dau of Vm & Elizabeth Kannon. They had son Thomas Harrison Jr. who m 2nd Mildred Johnston. Thos. Jr. & Mildred had son William Johnson Harrison who married Temperance Dianisha Yarbrough 5 June 1833 in Caswell Co., NC. She was the daughter of Richard & Tabitha (Johns) Yarbrough. Richard was the son of William & Dianna (Smith) Yarbrough

See: Bristol Parish records; THE CASWELL MARRISONS by Thos. P. Harrison, 1913, & Prince Edward Co, VA records.

- 1786 28 Nov. Elizabeth Yarborough & Reuben Graves, m. bond Henry Hopston, Jr., Fondsman
- 1795 11 Jul. Harrison Irby of Halifax Co. for 300 pounds paid by Nancy Willey & William Irby, as also for the love & natural affection I have for my two daughters & son, William -- gave each of them a negro. Wits: John R. Hall, William Irby, Thomas Robins.
- 1802 20 May. Harrison & Elizabeth Irby, deed of gift to their children: Dolly P. Irby, Harriott Harvey & Mildred Irby.
- 1837*

29 Sep. Indenture - Joseph Yarbrough of 1st part; William Herring (trustee) of 2nd part; William Bensaw, James Herring (both of Caswell Co NC) & Joshua Hardy (of Lunenburg Co VA) of the 3rd part; For loan of \$1600 Joseph Yarbrough put up his interest in a mill & 40 acres on Dan River, Halifax Co., VA. Wits: Wm Chaffin, James Barker, John H. Webster. Recorded in Halifax Co 30 Sep 1837. Minute b 44, pp 275-77

1844 2 Sep. Samuel Yarbrough & Harriet Powell, dau Mastin Powell; m. bond

1847*

23 Sep. Josephy Yarborough. Wm Ferring of Panola Co., MS, Trustee for Joseph Yarborough: sold at public auction the mill & 40 acres to Joseph J. Yarborough of Caswell Co., NC for \$60. There are four jurats from Panola Co, Mississippi. Recorded Halifax Co., VA 29 Aug 1848. Minute book 52, pp 601-3.

YARBROUGH

HANOVER COUNTY, VIRGINIA Formed 1720 from New Kent County

leased 600 acres from Richard Mauldin of Caroline County, St. Margaret's Parish, said land crossing Robinsons River by Fry, Mauldin, and Beverley. Orange Co DB 1, p. 228 1734 1 Aug. George Brock received 400 acres adjoining lines of Richard Yarbrough, Mr. John Poindexter, and Col. John Syme Book 15, p. 245--from Land Grants & Patents of Hanover Co., VA. 1761 1 Jun. Alsop Yarbrough of Hanover County purchased 600 acres for 135 pounds currency from William Garrett and wife Elizabeth. Land located in Spotsylvania County. Witnesses: William Garrett Jr., William Taylor, Lewis Day. Recorded in Spotsylvania Co Deed Book F, page 223 7 Sep 1761. Book 16, p. 139--Land Grants and Patents of Hanover Co., VA 9 Aug. Humphrey Hill received 1049 acres between lines of Chas Stevens, 1735 John Poindexter, Col. Meriweather, Henry Mills, and Joseph Templel . . on both sides of Golden Mine Creek . . . on both sides of Cattail Branch to Richard Yarbrough's Corner. 1763 Tithables: Alsup Yarburrow, Hanover County, 250 acres. Virginia Tithables from Burned Record Counties, Woodson, 1970, p. 122.

14 Jul. Richard Yarbrough of Hanover County, St. Marks Parish,

- 1757 10 Nov. John Lawrence received 39' acres on AlsupYarbrough's line. Book 33, p. 419--from Land Grants & Patents of Hanover Co., .VA.
- 1786 4 May. Margaret Wright of Hanover Co to John Thornton, on New Found River (a part of Alsup Yarbrough, dec'd tract left to his daughter Margaret Wright) from Lyon G. Tyler. Wm & Mary Quarterly, Vol XXIII, p. 125
- 1786 11 Nov. Sarah Pollard of Hanover Co to John Thornton of Hanover co., 25 acres adj. Edmund Taylor & Ann Humfres on Newfound River, a part of land Alsop Yarbrough dec'd left his dau. Sara Pollard. ibid, Vol XXII, p. 171

1786

1735

14 Dec. Charles Yarbrough to Governor Randolph (letter) -Having seen an advertisement in the public papers that the place of Commissary of Military Store at the Point of Fort was vacant, he becomes a candidate for that position. Calendar of Virginia State Papers, Vol IV, p. 203.

HANOVER COUNTY, VIRGINIA

1786

1786

4 May Margaret Wright of Hanover to John Thornton on New Found River (a part of Alsup Yarbrough, dec tract left to his daugh. Margaret Wright) from Lyon G. Tyler, WILLIAM AND MARY COLLEGE QUARTERLY HISTORICAL MAGAZINE, Vol. XXIII (1915), p. 125

11 Nov. Sarah Pollard of Hanover to John Thornton of Hanover 25 acres adj. Edmund Taylor & Ann Humfres on Newfound River, a part of land Alsop Yarbrough dec left his daug. Sara Pollard. IBID, Vol. XXII (1914), p. 171

1826

1 Oct. Yarbrough, Elisha. "Know all men by these presents that I, Elisha Yarbrough, Jr., of co. of Hanover, state of VA in consideration of the natural love and affection I have towards my three children, Viz: Thomas J. Yarbrough, Margaret E. Yarbrough, and Unity H. Yarbrough. . .all my personal estate consisting of three negroes, Daniel, Jenny and Martha, also, one young horse, two cows, six sheep, together with beds and bedding, also my reversionary right title and interest in the Estate of Edmund Hooper, dec'd.

Elisha Yarbrough

Hanover County, to wit: This Deed of Gift was acknowledged before me in my office by Elisha Yarbrough, Jr., a party thereto and is thereupon admitted to record. Witness my hand the 24th day of Feb. 1827. Philip B. Winston, C.H.C. (taken from HANOVER COUNTY CHANCERY WILLS AND NOTES--forgot to record the author) HANOVER CO., VA

- 1828 23 July 1828. Joseph Hooper qualified as guardian for the three children of Elisha Yarbrough. He (Hooper) is deceased in 1856 and Wm. T. H. Pollard is his personal representative. Children of Elisha:
 - 1. Thomas J. Yarbrough
 - 2. Margaret E., in 1856 was wife of Miles Gathright.
 - 3. Unity H., in 1856, wife of Thomas C. Jones.

(Taken from HANOVER CO. CHANCERY WILLS AND NOTES, p. 177

- 1829 21 Nov. Will of Nathaniel Bowes: . . . I give and devise one equal part of my estate real and personal to my daughter Nancy Yarbrough, wife of Jesse G. Yarbrough (from HANOVER CHANCERY WILLS AND NOTES) p. 177
- William N. Yarbrough (cornor) mentioned in transaction of Harriet 1831 Clopton widow of Patrick Clopton. (Same as abov only page 77)

Will of Cealey Smith witnessed by Jesse G. Yarbrough. (Ibid, p. 124) 1839 9 Mar.

1858 17 Feb. Will of Jesse G. Yarbrough probated 23 Mar. 1858. Names wife Anne; son William N. Yarbrough; daughter Mary C. Bradley (John F. Cross to be her trustee) mentions land on which I now live laying on west side of Mechanicsville Road. Also mentions my daughter-in-law Harriet J. Yarbrough and grandson Jesse G. Yarbrough, Jr., son of William H. Yarbrough. Witnesses: Hudson W. Wingfield, Wm. N. Wingfield and Benj. C. Norment. (Ibid, p. 178) Ann and Wm. N. executors Note below this will: Mary C. was wife of Robert A. Bradley.

1866 Estate of Jesse G. Yarbrough used in description of land. (Ibid p. 81

1868

Court action over estate of Frances Stanley. Among relatives mentioned. . Edith A, wife of John Yarbrough was daughter of Lucy Tiller (no reference as to relation to Frances Stanley but probably was her sister

1866 Thell & June Mr. Juntup. The deed 1864 with a will which was destrayed by Jin . Ho Copy etlast Children; 1-2-3-4. Frances J. Histor & Thelien L Zardrough deceased 5.-6-7.8-

Hectory of Henrico Haresh 1 It Jakrichach. James & yachrough and Emma & Jakneson Doc. 29 183 James & yachrough and Opheria yackwayh- Conso 10,1880 Bearge Suemes minor and Opheria Jacob bapleged Jacob Hy Riv Opheria yachrough Fear 47 1876 bapleged Jacob 24. Mrs. Ophelia yarbrough radult Fred 17, 1876 Theddell Waverlie G. Uparkrough (adult) Feb 20, 18 7/3 St John's Church Um J. yarbrough (abult) may 10, 1876 Deaths by Res. J. B. J. Burton & RR Howcon William & yorkrough, aged 74 years; Hellywood Cometery - aug 25- 1886 ky Rev. R.A. Goodwin Hanerly D. Yachrough, aged 4.8 years; Hallywood Cemetery June 25- 1901 mis Ophelia Zjarbrough, aged 78 years; Hallywood cemetery aug 30, 1903 By Res. Rolt. Strarge, D.S.

BRISTOL PARISH REGISTER OF HENRICO, PRINCE GEORGE AND DINVIDDIE COUNTIES, VA. 1720-1798

- + James Smith Yarbrough, son of William and Dianer Yarbrough born Sept Ye 2, 1745. Richard Yarbrough, son of Wm. and Dianer born March Ye 18, 1747-8
- + Elizabeth Yarbrough, daughter of William and Dianer Yarbrough born Oct. Ye 23, 1750
 - / William, son of Wm and Dianer Yarbrough born April Ye 7th 1753
 - Ozwell, son of Wm. and Dianer Yarbroughborn April Ye 24, 1756
- + Joseph Yarbrough, son of Wm and Dianer born Nov. Ye 4, 1758
 - Dianer, wife of William Yarbrough departed this life May the 18th 1767 aged 42.

Communicants of Henrico Parish

Mr. and Mrs. W. J. Yarbrough Miss Ophelia Yarbrough Waverly G. Yarbrough John W. Yarbrough

1

19

HENRICO COUNTY, VIRGINIA

FORMED L¢#\$

- 1839 23 Sept. Sarah Yarborough to Pleasant C. Lorus 23 Sept. 1839 Wm J. Yarborough, surety (from Henrico Co. VA Marrigage Bonds 1782-1853)
- 1840 11 Dec. Wm. Hix to Sarah Whitlock--consent of Elizabeth Yarbrough (from Henrico Co. VA Marriage Bonds 1782-1853)
- 1844 1 Jan. Ann Yarbrough to John Freeman. Wm. J. Yarbrough, surety. (from Henrico Co., VA Marriage Bonds 1782-1853)

ISLE OF WRIGHT Formed 1634

- 1790 5 Apr. Richard Yarbrough and Young examined the account of the estate of Francis Wrenn. (from Wills and Administrations of Isle of Wright 1647- p. 278)
- 1791 21 May. R. Yarbrough witnessed will for Patrick Ronaldson of Smithfield. Wills and Administrations of Isle of Wright 1647page 283.)

ANTHONY ARMOLD

1657

25 Oct. Anthony Arnold granted land on the Chickahominy Swamp." During the next few years he was franted land on both Flackcreek and Whorecock Creek in New Kent Co. His residence not known, but seems he lived above the Pamunkey River. Anthony Arnold was strong supporter of Nathaniel Bacon. Arnold was hanged at cite which is now West Point, Virginia at what is now the intersection of Second & Main Streets. (Legend has it that he was hanged from a Mulberry Tree and that the mulberry trees in the area are saplings that came from the 'hanging tree.') After his hanging his lands were confiscated by Governor. The four 'poor and distressed' orphans of Anthony Arnold petitioned for restitution of their father's small estate. A portion of it was restored for in 1688 Eenjarin Arnold was granted 1,725 acres of land which had been granted Captain Taylor and by him sold to Anthony Arnold. This land was on the upperside of the Mattapony River and it was here that Capt. Lumpkin fired off his remarks. Benjamin Arnold and his wife, Ann, were two of the principal witnesses. This was at Rickahock on the Mattapony River, then in New Kent County but now in King and Queen County.

Een Arnold purchased lands of the Chickahomonies which they had been allowed to settle on after Bacon's Rebellion. This land lay along Herring Creek below the Mattapony River in Pamunkey Neck. It had been assigned the Indians for a Reservation and the exchange of lands with Arnold was a simple trade.

This exchange brought the Arnolds into Pamunkey Neck where they established their home and in time, operated a ferry across the Mattapony River. It was known as ARnold's Ferry from the early 1700's to at least 1775 as it is shown on a 1775 map of Virginia.

Prior to this it was known as Yarborough's Ferry. See section marked "Yarborough's Ferry."

*Note: In Virginia a swamp is not a marshy area per se. In early years it described a small stream of water, what we would call a "brook".

YARPROUGE:

NEW KENT COUNTY, VIRGINIA Formed 1654 from York County, Va.

1676 20 Feb. Richard Yarberry receives 6,000 lbs Tobacco. House of Eurgesses records.

1683 17 Nov. Anthony Arnold executed for High Treason. Covington owed Arnold tobacco & cask. Edmund Jennings, Atty Gen. of Va. Calendar of State Papers.

- 1684 16 Apr. Richard Yarburgh receives 1620 lbs tobacco for services several times discovering Senerca Indians and other publique service with Col. Bryd. House of Eurgess records.
- 1686 13 Nov. Richard Yarborough receives 20 lbs for service as Interpretor on New Yorke voyage. House of Burgess Records.
- 1690 29 Sep. Return of an Information Benjamin Arnold made before Capt. John Lane and Mr. Robert Bird against Capt. Jacob Lumpkin for Seditious, unlawful and dangerous words expressed against Governour.

1690

9 Oct. Court held for charges against Capt. Jacob Lumpkin
Witnesses:
 Ben Arnold - incident happened at his house
 Ann Browne, aged 31
 Ellinor Thompson, aged 22
 Ann Arnold, aged 18
 Richard Yarbrough, aged 38

Elizabeth Yarbrough, aged 34. Wife of Richard

YARBROUGH

KING AND QUEEN COUNTY, VIRGINIA Form 1691 from New Kent County, VA

1695

12 Feb. John Hurt sells land to Richard Yarbrough, father of John. See Deed Book 1, page 170, King Vm Co., Va. John Yarbrough to William Aylett 1704

1695 25 Oct. Edmund Jennings, Esg., 570 acres on south side of Mattapony River, adj. the river, the mouth of Lower Herrin Creek, the Gravelly Run branch, Peter White's line, Richard Yarborough's line, Foards cornfield. PB9, p 13.

- 1695 29 Oct. Edward Jenings, Esc., 570 acres, King & Oueen County, on South side Mattapony River, at mouth of lower Herrin Creek on Peter White and Richard Yarbrough's by Ford's Cornfield &C, surrendered as above on 15 Oct 1696. Wits: Eenja. Harrison & High Davis. Ack. at a Genr'l Court at James City the same day. Test: Rob't Beverley, Clk Gen Ct. PE 9, p 76
- 1696 Richard Yarbrough deeds property to Richard Yarbrough Jr. and John Yarbrough according to records of G. W. Yarbrough. I find no verification of this to date.
- 1699 6 Jun. Edmund Jennings, 570 acres in King & Queen Co., on South side of Mattapony River in Pamunkey Neck, adj. the river, mouth of lower Herrin Creeke, the Gravelly Run, Rchd Yarborough's line, Ford's cornfield. This land formerly granted to said Edmund Jennings 29 Oct 1695 and by him surrendered "to give precedency to his said Jaj'ties Grant of Ten Thousand" acres of land in the said Neck to his Royall College of William and Mary in Virginia." Due for importing 12 persons. PE 9, p 205.
- 1701 24 Oct. Andrew MacCallister, 86 acres, King & Oueen Co., in Pamunkey Neck; beginning on Mattapony River; corner of OLD Richard Yarberough's whole tract leased of the Pamunkey Indians; to Forke of a branch of the Fort Swamp; along William Rawlins. PB9, p 386

1701

24 Oct. William Hurt Sr, 298 acres N.L. in Pamunkey, adj. lands of Peter White, Richard Yarbrough's plantation, and John Hurt, for transportation of six persons. PB 9, p 384. (King and Queen County, Va)

1702 1 Apr. William Morris, 366 acres N.L. in King & Queen Co in Pamunkey Neck on Mattapony River, adj Hance Henricks, his own, and land of Mr. Richard Yarbrough. PB9, p 441.

1702 1 Apr. Morris Floyd, 100 acres N.L. in King & Oueen Co in Pamunkey Neck; beg. at Eance Henricks, by Mattapony River; up the deep bottom branch; by the persimmon spring; along John Oakes on the Eriery River to Peter White's corner and Richard Yarberough's new ground. PP9, p 452.

1702 Richard Yarbrough dies, aged 87 years. Buried in Petersburg, VA at Blandford Church Cemetery. According to GWY, he had moved to that area shortly before his death.

000 1790

renumber couts

KING AND QUEEN COUNTY RECORDS--from Tyler Quarterly Magazine Vol 24

page 389

1704 Richard Yarbrough and wife, Sarah to Robert Abbott, deed.--witness Joseph Cooperham (akss page 111, 112, 117)

Page 390

1706 Mary Barker, John Oakes and John Yarbrough administrators in behalf of Thomas Smith and Flower Smith, orphans of John Smith.

Rage 392

1704 John Yarbrough, planter, to Wm. Aylett, deed.

Land sold and exchanged by the Chickahoming Indians with Arnold for other lands and by said Arnold, of King and Queen County sold to John Hurt of K. and Q (St. Stephens Parish) Deed acknowledged in K. & Q. Nov. 12, 1691 and by said Hurt sold to Richard Yarbrough, father of said John as by

deed for ½ interest conveyed from said John's brother Richard Yarbrough (P. 104-133 Modern)

from Unnola Family Justicity P 231 King William Co. Vergenea Record Brain Val I 8 Now 1704 Richard Garderough to Robert addet 30 acres Reginning John Furts line, Theiram Huet, maurice Floyd + "o. White Hilliam Fellerd; Juseph cakron, Benjamin anald. Sarah yarbrough, write of Richard relinguestes dower rights P.40,41 about trial in which Richard & mile testified New Kent Oct 9, 1690

(King & Ouuen County, Va later records)

On 15 August 1985 I went to King and Oueen County, VA courthouse. They have no records older than 1864. The clerk related the following story:

"A young union army colonel was killed near here and in retaliation the Union Army came swooping down and burned the court house and the town to the ground. If you noticed the old building across the street, it was at one time a tavern and inn. When the union troops came to burn the town the tavern owner was suffering from a severe cold. He was a quick thinker and quickly spread the word that he had 'the fever' (typhoid). The Union troops were afraid of catching this and steered clear of the tavern. As a result it is the only thing in the area that remains that predates the 1864 fire."

The building across the street is empty and falling into decay. It is 24 stories and still has the "stage coach porch". It appears that in later years it might have been a general store/filling station.

The only mention of Yarbroughs in the records at King and Oueen were:

- 1867 Il Feb. James E. Yarbrough and Adeline his wife, of Henrico County, VA, sell to Cam H. Gatewood of King & Queen County, for \$50, 150 acres of land in King & Queen Co - Adeline's onethird part. Deed Book 2, page 69. Recorded 11 Jul 1867.
- 1877 27 Mar. James E. Yarbrough, Adeline R. Yarbrough his wife, Mrs. Eliza Watkins & Miss Matilda Gatewood, all of Henrico Co, VA, sell to John Richard Stevens of King & Queen Co for \$30 interest in a tract of land known as Barefoots, adj. land of C. H. Gatewood, Eliza Watkins, Alastington Eroach, Emily Broach, and the heirs of William Taylor dec'd; said tract of land being the same allowed to P. T. Gatcwood decd: one of the heirs of Joseph Gatewood Sr. Decd; & being a part of the original tract of land which the said Jos. Gatewood Sr. died possessed. Deed Book 5, page 435. Recorded 12 Oct 1877.
- 1881 8 Mar. James E. Yarbrough, Exr of Eliza Watkins decd of Henrico Co, VA, to Pike Lumpkin of King & Queen Co; \$130; 64 acres; bordered by Cam H. Gatewood's land on the north; lands of P. T. Gatewood decd on the south; on the east by Vm H. Stove and West by William Trice; being the tract of land alloted to Eliza Watkins in the division of real estate of her father Joseph W. Gatewood Sr., Deceased. Deed Fook 6, p 557.
 - -- Adeline R. Gatewood married James E. Yarbrough before 1864. Exact date unknown as records were destroyed.

KING & QUEEN COUNTY Miscellaneous

Parishes:

St. Stephens Parish - St. Clemens (1674), now gone - was at upper end of King & Oueen County (Upper being westward direction)

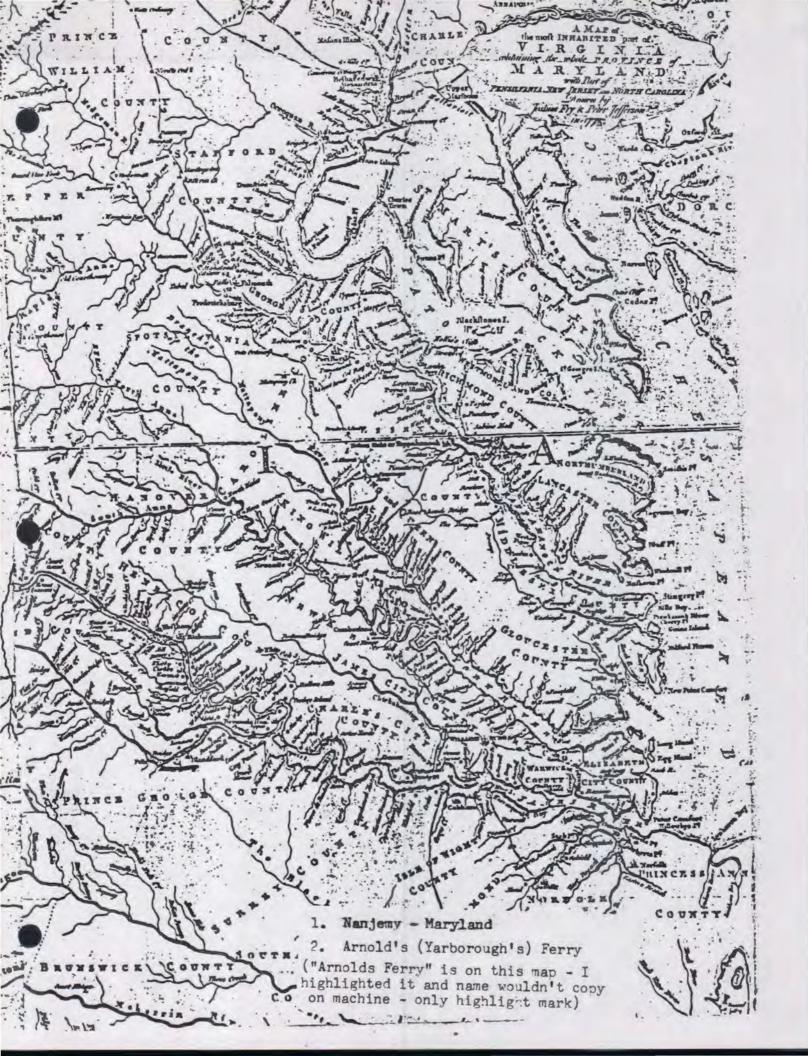
3

Lower St. Stephens

Upper Stratton Major (now a methodist church) est 1655

New Stratton Major (now gone)

Lower Stratton Major (now gone)



Virginia, King Williams Co. Yarbrough Land Records

From Virginia Colonial Abstracts--page 150

Deed 20 May 1704. Yarbrough to Aylett

John Yarbrough of the parish of St. John in King William's Co., planter, sells to Wm. Aylett, Gentleman, of same parish and county for 20 pounds sterling and 5000 lb. tobacco, 200 Acres in St. John's Parish, King William County on bank of Mattapong River adjacent Herrin Creek. . . the said land being part of a greater quantity of land formerly sold by the Chickahomony Indians with Arnold for other lands and by said Arnold then of King & Queen County in St. Stephen's Parish sold and conveyed to John Hurt then of the said parish of St. Stephen of King and Queen Co. (as by deed acknowledged in K. & Q. Co. court the 12th day of Nov. 1692 may appear) and by the said Hurt of the said K. & Q. court and parish of St. John (sic) sold and conveyed unto Richard Yarbrough (father of the aforesaid John Yarbrough) as by deed acknowledged in court held for the said county of King and Queen the 12 of Feb. 1695 (?6) may appear, and is now in the possession of the said John Yarbrough one half by virture of a deed from his brother Richard Yarbrough and the other half as heir to his the said John Yarbrough's deceased father.

1739

Abigail Yarbrough to relinquish her right of Dover in King William Court.

Signed John Yarbrough

Witnesses names destroyed Recorded King William Co. 1704

Page 57 of same book:

John Yarbrough and Abigail Yarbrough were witnesses to a deed in the same court and county and parish between Joseph Hail and John Hammon to Issac Hill.

From: VIRGINIA MAGAZINE OF 'HISTORY AND BIOGRAPHY Jan--Oct 1917 Vol 25 Extracts from King Villiams County, Va. records:

Mm. (W. C.) Yarbrough to Martin Chandler, deed. Jas. Cox, atty. relinquishes dower of Elenor, wife of Wm. M. Yarbrough (page 5)

From same book: 1720 It of Surveys

> Mm. Yarbrough 400A Richard Yarbrough 400A

Robert Holmes Robert Holmes

VIRGINIA HISTORICAL MAGAZIME VOL 32 Page 136

+ antice. In 1704 John Yarborough owned 150 acres in King William County and Richard Yarborough 350 acres.

from information compiled by Leonardo and Olive J. Andra for Geo. W. Yarbrough William Yarbrough and wife, Ellinor sold land to Martin Chandela in 1722

1703

23 Oct. Land Grant to William Eyrd, 1200 acres, King William County, Virginia. Description says "between the Herring Creek beginning on the north side of Matapony River between YAREROUGH'S FERRY and Byrd's quarter ... PB 9, p 554

YARECROUGH'S FERRY

King William County, Virginia

"Joseph Temple lived at 'Presqu'Isle' about two miles below Aylett's Warehouse. This tract of land is formed into an 'almost island' by the Mattapony River and a small stream known by the name of 'Spirit Run' --a name suggestive either of the supernatural or of some individual who in times past may have indulged too freely in something stronger than its crystal waters. After feeding Aylett's mill pond Spirit Run flows into the river just about Pointer's Landing, thus cutting off a deep bend in the Mattapony and enclosing one of the most fertile farms on the north side of the county. 'Presqu'Isle' was Arnold property and it is likely that Joseph Temple acquired it by his marriage with Ann Arnold, daughter of Benjamin Arnold. Here was Arnold's Ferry, sometimes called Yarborough's Ferry, for many years the only crossing-place in this part of the country over the river to King and Queen."

"A Journall of a Journey from Nanjemy in Charles County Maryland to James Town in Virginia by Thom^S Tench Esq^r and William Eent being sent by his Ex^{nCy} the Govern^r & Councill of Maryland to his Ex^{nCy} S^r Edmund Andros Govern^r of Virginia on express about the Indians &^{Ca} 1697.

"Wednesday 3^d Novem^r We passed Rappahannock fferry at Whitings and so to Yarboroughs fferry on the ffreshes Pomunkey River and there ledged that night." 2

"The grants along the Mattapony can be located with a reasonable degree of accuracy because of the natural landmarks which define the lines.

"Benjamin Arnold (1703) 1,920 acres of land on Herring Creek and the Mattapony River, beginning at the mouth of the lower Herring Creek.

"William Bird (1702) 1,200 acres of land between the Ferry (Yarborough's, Arnold's, etc.) and up the Mattapony River." ³

-- ----

- King William County, Virginia from Old Newspaper & Files, by Elizabeth Hawes Ryland, The Dietz Press, Inc., Richmond, Virginia, 1955, pp 3,4.
- Proceedings of the Council of Maryland, 1696/7-98, p. 295, Archives of Maryland, Vol 23 (975.2 B4M (Sent to me by Dorothy Svec)
- Old New Kent County Some Account of the Planters, Plantations, and Places in King William County, St. John's Parish, Volume II, 1977, Malcolm Hart Parris, MC, West Point, Virginia, page 809.

(KING WILLIAM COUNTY)

1722 Timothy Johnson and Ellenor his wife sell to Jacob Sellers. Deed for land patented by John Sutton and Henry Yarbrough. BK ____ P ____

1723 20 Feb. Edward Yarbrough & William Yarbrough, 400 acres N.L. in King William Co, St. Johns Parish on west side of Long Branch on Robert Baber & William Cockerham's lines. FP 11, p 330

1724 9 Jul. Richard Yarbrough, 400 acres N.L. in King William Co., St. Margaret's Parish, north side of the north creek adj. Richard Mauldin's line. PB 12, p 57.

1724 9 Jul. William Yarbrough, 400 acres N.L. in Kino William County in St. John's Parish on branches of Reedy swamp of Mattapony River and North Anna River, adj Robert Baber, his own land, Edward and William Yarbrough, Thomas Yarbrough, (one a jr?) Thos. Yarbrough, Thomas Evans and Mr. English. PE 12 P 56.

1725 17 Aug. Charles Yarbrough, 400 acres N.L., in King William Co. St. Margarets Parish on south side of South River, adj. Richard malden, the west side of main road, and east side of run above the bridge. PE 12, p 257

1725 17 Aug. John Yarbrough, 400 acres N.L. in King William Co in St. John Parish on North side of Reedy Swamp, adjoining John Sutton and Capt. Christopher Smith. PE 12, p 259.

1726* 31 Apr. William Yarborough, 250 acres N.L. in King William Co., St. Margarets Parish on north side of the south fork of the South River just below the bridge and on the east side of the main road on Francis Durrat's line. PE 13, P 27

1726 31 Oct. Timothy Chandler, 390 acres N.L. in King William Co., St. Margarets Parish between the South River and Folecat, beginning on Charles Yarbrough's line on west side of the main road adj. Thomas Hamm, his own, Joseph Chandler, and line of Richard Mauldin. PB 13, p 22

(KING WILLIAM COUNTY)

- 1722 Timothy Johnson and Ellenor his wife sell to Jacob Sellers. Deed for land patented by John Sutton and Henry Yarbrough. BK ____ P ____
- 1723 20 Feb. Edward Yarbrough & William Yarbrough, 400 acres N.L. in King William Co, St. Johns Parish on west side of Long Eranch on Robert Baber & William Cockerham's lines. FP 11, p 330
- 1724 9 Jul. Richard Yarbrough, 400 acres N.L. in King William Co., St. Margaret's Parish, north side of the north creek adj. Richard Mauldin's line. PP 12, p 57.
- 1724 9 Jul. William Yarbrough, 400 acres N.L. in King William County in St. John's Parish on branches of Reedy swamp of Mattapony River and North Anna River, adj Robert Baber, his own land, Edward and William Yarbrough, Thomas Yarbrough, (one a jr?) Thos. Yarbrough, Thomas Evans and Mr. English. PE 12 P 56.
- 1725 17 Aug. Charles Yarbrough, 400 acres N.L., in King William Co. St. Margarets Parish on south side of South River, adj. Richard malden, the west side of main road, and east side of run above the bridge. PE 12, p 257
- 1725 17 Aug. John Yarbrough, 400 acres N.L. in King William Co in St. John Parish on North side of Reedy Swamp, adjoining John Sutton and Capt. Christopher Smith. PE 12, p 259.
- 1726* 31 Apr. William Yarborough, 250 acres N.L. in King William Co., St. Margarets Parish on north side of the south fork of the South River just below the bridge and on the east side of the main road on Francis Durrat's line. PB 13, P 27
- 1726 31 Oct. Timothy Chandler, 390 acres N.L. in King William Co., St. Margarets Parish between the South River and Folecat, beginning on Charles Yarbrough's line on west side of the main road adj. Thomas Hamm, his own, Joseph Chandler, and line of Richard Mauldin. PB 13, p 22

(KING WILLIAM COUNTY, VA)

1706

1706*

1714

2 May John Hurt 546 acres King William Co. in Pamunkey neck . . .down Mattapony River to Hance Hendricks corner and by Rich'd Yarbrough's tobacco ground. PB 9 p. 733. 25 Nov. Bond of Jery Barker, John Oaks and John Yarbrough "the condition of the above obligations such that if the above -- Jery Barker <u>his</u> heirsshall well and truly pay or cause to be paid unto Mr. Thomas Smith and Flowers Smith, orphans of John Smith all ... (illegible). Eond acknowledged King WilliamCourt 20 Dec 1706, Pook 2, page 61

16 June. James Terry, 400 acres N.L. King William Co., on North side of Pamunkey River against the lower end of an island, for importation of eight persons: Thomas Griggs, Eliza. Griggs, James Donellson, Nathaneil Golden, Eliza Voodborne, Eliza Aldredge, Thos. French, Richard Yarbrough. PF 10, p 143.

(Note: Could this be the beginning of the Thomas Griggs Yarbrough line?)

1717 I Apr. John Sutton, Richard Mauldin and Thomas Terry, 600 acres N.L. in King William Co between Mattapony River and Reedy Swamp adj. Nicholas Dillard, Richard Turner, Christopher Smith, William Cockerham, Richard Yarbrough and Faul Pigg's line. FB 10, p 313.

1720 List of Surveys of James Taylor, Surveyor:

William Yarbrough - 400 acres Richard Yarbrough - 400 acres

1721 4 May. Joseph Hail and John Hammon of King William Co sell to Isaac Hill of King and Queen County. Wits: John Yarbrough, Gabriel Fowlkes, Abigail Yarbrough. Deed Fook <u>2</u> P <u>29</u>. Adj. Um. TERRELL & Robr. LNANOLER. You a.

1721* Dec. William Yarbrough to Martin Chandler. Deed. By POA James Cox relinquishes right of dower of Eleanor, wife of William Yarbrough. Recorded 21 Feb 1722. Deed Book 2, p. 151.

						ura		
NOTE	: This	deed	13	signed	William	W	Yarbrough	
						mark		

Virginia Parishes

KING & QUEEN COUNTY

1674 St. Sterhens - St. Clemens (now gone) - at upper end of King & Queen County Lower St. Stephens Upper Stratton Major (now a methodis church) 1655 New Stratton Major (now gone) Lower Stratton Major (now gone)

KING FILLIAM

St. Johns - now standing

*denotes copy of original in my files

YAREROUGH

KING WILLIAM COUNTY, VIRGINIA Formed from King and Queen County 1701-2

1702 28 Oct. William Rawlins granted 391 acres N.L. in King William Co in Pamunkey's Neck adj. Yarbrough's line, for transportation of eight persons. PP 9, p 505

- 1703 24 Apr. Jacob Sellars, 353 acres N.L. in King William Co in Pamunkey Neck beginning at Yarbrough's line; for transportation of seven persons. PB9, p 518.
- 1703* 24 Apr. Philip Whitehead and wife Elizabeth of Gloucester Co to Richard Yarbrough, 200 acres in King Villiam Co, being part of a patent of five thousand acres patented by Mr. Richard Whitehead late of Gloucester Co and by him given by his last will and testament to Philip Whitehead; adj land of Mr. Sampton Dorrell; Ryan's back line; Samuel Dorrell's line. Wits: John Yarbrough; Richard R. Napier; Abagail A. Yarbrough. Eliza Whitehead relinguishes dower. Deed Book 1, pp 82-85 (restructured book) Book 1, p 99 or original records.
- 1703 23 Oct. William Byrd, 1200 acres N.L., King Wm Co, between the Herring Creek beg. on the north side of Mattapony River between Yarbrough's Ferry and Byrd's guarter to just below mouth of Little Branch, by Williams plantation to an old field near White's house by run of Middle Herring Creek swamp for transportation of twenty four persons. PE9, p 554

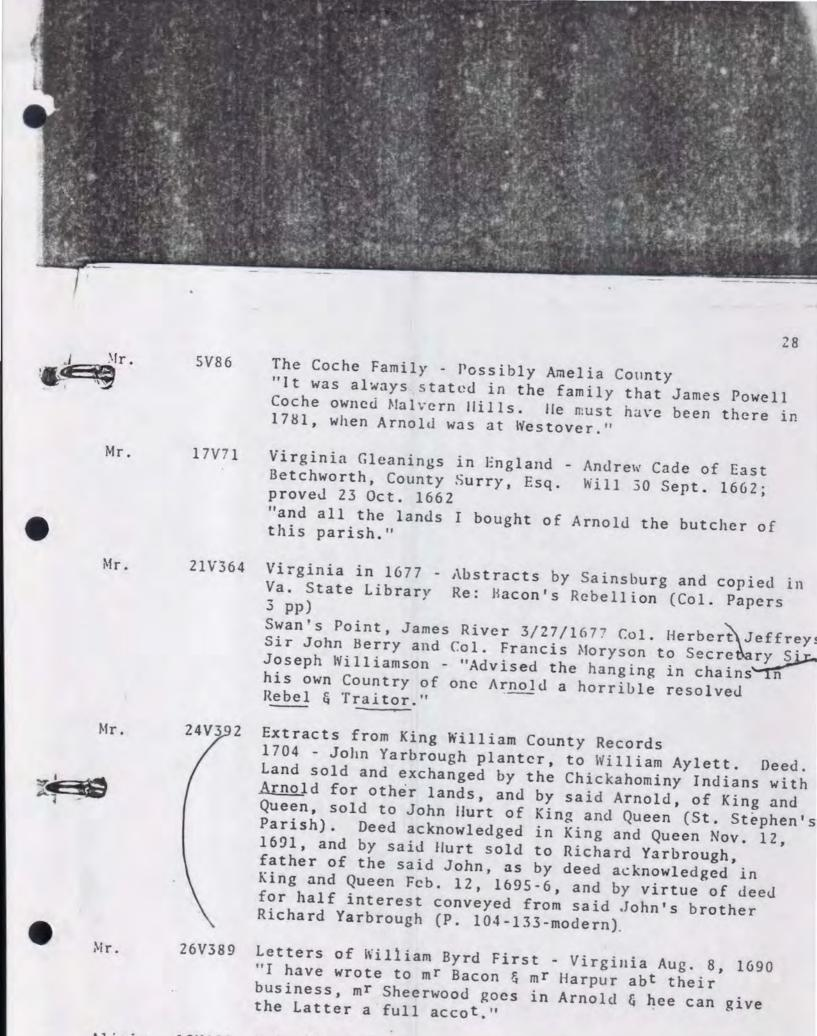
1704

Quit Rent Roll of King William County:

John Yarborough - 150 acres Richard Yarborough - 300 acres Phillip Whitehead - 3,000 acres

1704

Property owners in King William Co, Va: John Yarborough - 150 acres Richard Yarborough - 350 acres



7-K 7-K Deeds. Deed. Hill to Garratt (continued) Archives Division. Queen County, planter, for L 45 Sterl., 550 acres lying in King Virginia State Libr Records of King Wi William County, adjoining Brays Swamp. Wit. Joseph Bickley signed John Hill Junr Book 1. 1702-1707 Jane Hill Edw: Guthrie Dood. 15 April 170 Recorded King William County 20th November 1703. of St Stephens in parish of St John being part of a pa 08 Honey and Margaret

Deed. Yarbrough to Aylett. Need Book 1 P. 70 1704.

E.

1

L

1

Ibid. page 150. Deed. 20 May 1704. John Yarbrough of the par. of St. John in William Ce., Planter, sells to Wm Aylett, Gent., of the same r and Co., for L 20 Storl. and 5000 lb. tobo., 200 acres in St. par. King William Co., on the bank of Mattapony River, adj. Er Crock, etc., "the said Land being part of a greater Quantity " formerly x x sold x by the Chickahomany Indians with Arnold for Lands and by the said Arnold then of King and Queen County is Stephens Parish sold and conveyed to John Hurt then of the sal parish of St Stephen and County of King and Queen (as by Deed apknowledged in King and Queen County Court the 12th day of Fe ber 1692 may appear) and by the said Hurt of the said County? King and Queen and parish of St John (sic) sold and Conveyed T Rich'd Yarbrough (father of the aforesd John Yarbrough as by M acknowledged in Court held for the said County of King and wat the 12th day of ffebruary 169576 may appearo) and is now in the Pessession of the said John Yarbrough one halfe by vistue of : from his brother Rich'd Yarbrough and the other halfs as hein his the said John Yarbroughs Dee'ed ffather"

Arigail Terbrough to rolinquish her right of howy a King William Court.

· \$177.89 John Tar +++++ Titresses Succe testarpet.

Recorded Ling William Southy. - - 17%.

An

John Grates Henry ffox

.......

Pomer of Attorney. Malls to Brazion. 17/2.

Pener of Atty. 8 Oct. 1703. Prancis Wells of Londom, Marine, Trusty and well beloved ffriend Capte Deorgo Brazion of Viris merch't" te collect dobta, etc. Witnosses John West

Rec. King William Co. 20 Dec. 1703.

attended and have been and

23rd 1703", lying of Machaoomaco swa Plantation". Notes These recor arranged as best f widently the onth as above, for 200 here is part of th South East side of to Mr Madison's P Dated 15th April Witnesses Canuel x Williams John x Thomas 'anes Wood Recorde

Did. page 179.

Fred. 20 May 170' 1750 68 59, 78, ogl *" "IRBAN 11111 6 Tet mil tree 119 1 at tintakan a list 4 1. 10. 18. 4 14 11 to 19 11 to 191 *1 * 2.24 40 0- 00 Sinter, 11 ++ 4 mith friday then Ilsillonia

Sangrin Ytrie, 7

In some book 5-7 John yardrough & abegue Zachrough were witness to a deed in some co. & Pansk (hetween Joseph Harl & John Hammon to Issue yfill NB-1 P. 316 - 1706 John Zjarboard DB2 Pg 61 - 1706 John yurdorough DB. 1 p: 99 - 1703 Deed from Philip Whitehead to Richard Yarborough - 200 error. AB. 2 Pgs 150 + 154 William Zjarborough.

(KING WILLIAM COUNTY, VIRGINIA)

1704*

20 May. John Yarbrough to William Aylett. 200 acres on bank of Mattapony River adj. Ferrin Creek ..."being part of a great quantity of land formerly leased sold or exchanged by the Chickahomney Indians with Arnold; by Arnold conveyed to John Hurt by deed acknowledged in King & Queen Co Court 12 Nov 1692; by Hurt sold unto Richard Yarbrough father of the said John Y by deed acknowledged in court records for King & Queen Co 12 Feb 1695/6 & is now in possession of John Yarbrough one half by virtue of a deed from his brother Richard Y and the other half as heir to his the said John Yarbrough's said father". Deed Book 1, p 170

- 1704* 8 Nov. Richard Yarbrough to Robbert Abbott, 80 acres in King William Co, tract with plantation thereon; On John Hurtts line; William Hurtt Sr.'s line, Maurice Floyd's line; Richard's wife Sarah relinquishes right of dower. Deed Pook 1, pp 202-3 of reconstructed records; Deed Pook 1, p 231 of original records.
- 1705 2. May. Samuell Williams and William Lee, 400 acres King William co. (N.L.) on south side of the run of Upper Herrin Creek about one-fourth miles above mouth of Machocomico Swamp; to a little below Davenport's path; to south side of Perry's Swamp a little below mouth of a branch that heads at Edward Yarbrough's

plantation. PB9, p 649.

- 1706 20 May. John Hurt, 546 acres N.L. in King William Co in Pamunkey Neck beginning 6 poles from the Ridge Path by the Mainskin path to Benja. Arnold and John Hurt, down a creek emptying into Lower Herring Creek, down Mattapony River to Hance Hedrick's corner and by Richard Yarbrough's tobacco ground, to Mr. William Hurt Sr. for transportation of eleven persons. PB9, p 733
- 1706* 25 Sep. John Hurtt of King Wm Co to John Yarbrough of same; 134 acres; William Hurtt Sr.'s line; Rowling road, near Mauskin Path in sight Yarbrough's plantation; Yarbrough's spring branch, near Yarbrough's fence; surveyed & laid out by Henry Weber, being part of a land grant of 546 acres to John Hurtt dated 2 May 1706. Wits: James H. Henry; May H. Henry; Cornelius Sanam (her mark); Sarah, wife of John Hurtt, relinquishes right of dower. Reconstructed Deed Book 1, p 320; Original Deed Book 1, pp 313-15

Copied at King William Courthouse on 14 August 1	985		
Index to transcribed Deed books:			
Robert Aylett from Richard Yarbrough	Gook 1, p 202		
John Hurt to John Yarbrough	Book 1, p 320		
Phil Whitehead to Richard Yarbrough	Book 1, p 82		
Sarah Yarbrough to William Aylett	Book 1, p 204		
Index to Photostatic Copies of King William Deed	Books:		
Eleanor Yarbrough to James Cox	Book 2, p 151	Gift	1722
John Yarbrough to William Aylett	Book 1, p 170	Deed	1704
John Yarbrough et al to Thomas Smith & Flowers Smith	Book 2, p 61	Bond	1706
John Yarbrough from John Hurtt -wife Sarah Sarah Hurtt's -Henry L'ebber	Book 1, p 314 Book 1, p 315	Deed POA	1706 1706
John Yarbrough et al from Henry Weber	Gook 1, p 316	Deed	1706
Richard Yarbrough from Philip L'hitehead	Book 1, p 99	Deed	1703
Richard Yarbrough to Robert Abbot	Book 1, p 231	Deed	1704
Richard Yarbrough to Robert Abbot	Book 1. p 246	Deed	1705 - 8 Sep
Sarah Yarbrough to William Aylett	Book 1, p 233	POA	1704

William Yarbrough to Martin Chandler

William Yarbrough from Martin Chandler

(

-

Deed

Deed

1722

1722

Book 2, p 154

Book 2, p 150

Notes made from conversation with County Clerk at the King William Virginia County Courthouse on 14 August 1985:

The courthouse was burned during the civil war with nearly all the county records destroyed. The deed books survived in a fashion --- they were burned and many of the pages have little left beyond a small corner with perhaps five words.

In the 1880's four commissioners were appointed to transcribe and reconstruct the records. Using the fragments and having the people in the area bring in whatever documents they had or swearing to their properties and the descriptions before the commissioners, some of the deeds were transcribed. These commissioners took all they gathered to Richmond and reviewed each case. They then ratified or confirmed the deeds -- nearly all the deeds were confirmed. A very few were not.

Genealogy Digest, Vol 10, #2, Dec 1, 1979, Page 17, "Yarbrough Family"

"Richard Yarborough ... married Frances Proctor in 1635 and had several children when they came (to America) Their home was Lincolnshire in England and they came to Amelia, County, Virginia.

"Their son, Thomas Yarbrough, 1674-1758, of King William County, Virginia stated in court that he was born in Lincolnshire, England. He married Sara Lewis in Virginia (the place and date have not been ascertained). Thomas had the following children:

Edmund	d 1734
Elizabeth	d 1727
Nancy	d 1731
John	
Richard	d 1756
Patsy	d 1769
Abraham	d 1765
Hezikiah	d 1780
boy	d infancy
Eleanor	d 1784

(Taken from a court record in which Richard was a witness)

.

I did not find a record of this during my visit on 15 August. However, I was able to check the deed books only through 1720 -- it may be in the deed records after this -- will check further next trip made, the same being first proven by the oaths of Richard Wharton and Robert Eide witnesses thereto relinquish her the Eliza right of dower on and to the land conveyed by the within deed unto him the said Richard Yarbrough upon whose motion it was together with the said deed and power of attorney admitted to record.

Test

Wm Aylett, Cl Court

Vere Record

Test

Wm Aylett, Cl Court

Truly transcribed by order of the county court February 17, 1891.

Test.

O. M. Winston, Comr.

Know all men by these presents that I Elizabeth Whitehead the lawful wife of Philip Whitehead of Gloucester County, have made and appointed Mr. Wm Aylett my true and lawful attorney for me and in my stead and name to acknowledge my right of dower of 200 acres of land sold by my above said husband to Richard Yarbrough as by a deed bearing the date the 22 day of April 1703 may appear allowing and holding firm what my said attorney shall lawfully do about the execution of the provisions by virtue of the said patent. In witness whereof I have hereunto put my hand and seal the 17th day of May 1703.

s/ Eliza Whitehead

Signed Sealed and Delivered in the presence of us

Richard Wharton Robert Hyde

King William County Court May 20, 1703, the above power of attorney was proved in open court by the oaths of Richard Wharton and Robert Hyde, witnesses thereto and admitted to record.

Test

Wm Aylett, Cl Court

Vere Record

Test

Em Aylett, Cl Court

Truly transcribed by order of King William County Court February 17, 1891.

O. M. Winston, Comr.

(1)

Copied from records at King William Courthouse on 14 August 1985 by Karen Mazock.

DEED BOOK 1, 1700-1885, King William County, Pages 82-85

This INDENTURE made the twenty and fourth of April in the year of our Lord God One Thousand Seven Hundred and Three, I Philip Whitehead of Gloucester in the Colony of Virginia sendeth greeting. Now know yee that I Philip Whitehead aforesaid, do for divers good causes and considerations me thereunto moving, but more especially for the consideration of an obligation for six thousand pounds of tobacco in hand delivered, have by these presents acknowledge myself to be fully satisfied, have bargained sold and transferred, and do by these presents bargain sell and transfer and make over unto Richd Yarbrough and his heirs, exrs. and adms. & assigns two hundred acres of land lying in King William County it being part of a patent of five thousand acres patented by Mr. Richard Whitehead late of Gloucester County and by him given by his last will and testament unto me, beginning a marked corner tree standing in ye line which parts this land from the land of Mr. Sampson Dorrell, and running thence along Ryan's back line west, northwest 200 poles, thence south, southwest so far as an east, southeast course to the line agt that parts this land from the land of Mr. Samuel Dorrell, will contain 200 acres, to have and to hold the said 200 acres of land with all the appurtenances thereunto belonging, and I do for myself, my heirs, exrs. & admrs. covenant and agree to and with the said Richard Yarbrough, his heirs, exrs. & assigns that they and every of them, shall have, hold, use, occupy, possess and enjoy the above sd 200 acres of land without the least hinderance, molestation or -isturbance of me, my heirs, exrs. Sc or any of them or any other person or persons whatsoever, claiming by fro- or under me as my heirs &c, and do warrant the said land to him the said Richard Yarbrough and his heirs &c forever from the claim of all persons whatsoever and do further agree to and with the said Richard Yarbrough and his heirs, exrs. & assigns that I the said Philip Whitehead my heirs exrs. & admrs. and every of them shall and will from time to time and at all times ever defend the said Richard Yarbrough and his heirs & Assigns forever in the quiet possession of the said land, and every part and parcell thereof, and that I have good right in and to every part and parcel of the said land and that I have good right to make sale of the said land to him and his heirs forever, he the said Richard Yarbrough, his heirs, exrs. &c shall from time to time pay quit rent for the above said land as they shall be demanded, and further I Philip Whitehead do oblige myself, my heirs, exrs. &c to acknowledge this my act and deed with my wife right of dower in the county aforesaid when thereunto required. In witness whereof I have hereunto set my hand and seal the day and year above sd.

s/ Phil: Whitehead

Signed, Sealed and Delivered in the presence of us

John Yarbrough - the mark of Richard R. Napier - the mark of Abagail A. Yarbrough

At a court held for King William County the 20th day of May Anno Dom 1703 Philip Whitehead above subscribed came into court presented and acknowledged the above deed unto Richard Yarbrough as also William Aylett by virtue of a power of attorney from Eliza, wife to the said Whitehead to him in that behalf

(1)

ORDER BOOKS OF ORANGE COUNTY 41734-1755

all L

11月1月

80

Book 1 1734-1739

Page 342 March 1738

In the suit by petition brought by Hood Lynch plantiff against Joshua Yarbrough for two pounds seventeen shillings and seven pence cash. The defendant not appearing, judgment is granted to the plantiff against defendant for the said sum of two pounds seventeen shillings and seven pounds cash and costs together with seven shillings six pence for an attorney.

Page 362 1738

In suit by petition brought by Joshua Yarbrough, plantiff against John Towlas (Fowler or Taylor), defendant for the sum of four pounds four shillings due by account. The defendant appeared and pleaded he owed nothing whereupon the plantiff produced his witnesses and proved the said action whereupon it's considered by the court that said plantiff recover against defendant the said sum of four pounds four shillings and cost.

Page 362 1738

On the action by motion of Richard Yarbrough as evidence for Joshua Yarbrough against John Tayler it's ordered that he pay him for two days allowances according to law.

Page 362

In the action of Zachary Sparks as evidence for Joshua Yarbrough against John Tawler, it is ordered that he pay for two days allowance according to law.

Page 387 28 Sept. 1738

Case between Zachary Martin, plantiff and Richard Yarbrough, defendantfailing to appear judgment is granted the plantiff against the said defendant and the sheriff of the county for what of the sum sued for in the declaration shall appear to be justly due unless the said defendant shall appear at the next court to answer said action.

Page 394 (Things paid out by court 28 Oct. 1738)

To Richard Yarbrough for one wolfhead by certificate from Goodwich Lightfoot, Gent. assigned to Henry Downs

Page 396

To Richard Yarbrough for two old wolfheads by certificate from Goodwich Lightfoot, gent. assigned to Henry Downs ----- 2 lb

ORANGE COUNTY, VIRGINIA

1743-1744 Deed Book 9, .p. 9-12

This indenture made the fifth day of November in the year of our Lord one thousand seven hundred and forty three between JOSHUA YARBROUGH and SARAH his wife in the County of Orange of the one part and Goodrich Lightfoot Gent. of the county aforesaid of the other part Witnesseth that the said Johnua Yarbrough and Sarah his wife for and in consideration of five shillings sterling to him in hand paid by the said Goodrich Lightfoot the receipt whereof is hereby acknowledged hath granted bargained and sold and by these presents doth grant bargain and sell unto the said Goodrich Lightfoot all that tract or parcell of land situate lying and being in the aforesaid county and parish of St. Farks containing one hundred acres the same more or less; which the said Joshua Yarbrough rurchased of RICHARD YAREROUGH as by the said Richard Yarbrough's deed bearing the date the XXIV day of March in the year of our Lord 1742 will more fully and at large appear the said one hundred acres be the same more or less being also a part of a greater tract or parcell of land which the said Richard Yarbrough purchased of the said Richard Mauldin containing six hundred acres the said Fauldings deed bearing the date the XV day of July one thousand seven hundred and thirty five will appear and is bounded as followeth beginning on the South side of Robinson River and where Mr Joshua Frys line crosses the said river southwardly with the said Frys line to Thomas Garrotts line thence with the said Garretts line to Ambrose Powells line thence with the said Powells line to the said river thence down the said River to the beginning, including the land and plantation whereon the sd Joshua Yarbrough now lives and all houses garden orchards meadows commons wood Trees way waters profits commodities hereditaments and appurtenances whatsoever to the same belonging or in any wise appertaining and the reversion land reversions remainder and remainders rents and services of all and singular the said premises and every part and parcell thereof to have and to hold the said land heriditaments and premises above mentioned and every part and parcell thereof with the appurtenances to the said Goodrich Lightfoot his executors administrators from the day of the sale hereof for and during and unto the full end of the term of one whole year from thence next ensuing and fully to be compleat and ended yielding and paying therefor one pepper corn in and upon the feast of St. Michael Archangel if demanded to the intent that by virtue of these presents and force of the statute for transferring uses into possession of the said Goodrich Lightfoot may be in the actual possession of all and singular the premises above ment'd with the appurtenances and thereby be enabled to accept and take a grant and release of the reversion and inheritance thereof to him and his heirs to the only proper use and behoof of him the said Goodrich Lightfoot his heirs and assigns forever in witness whereof the said Joshua Yarbrough & Sarah his wife hath hereunto set his hand and seals the day and month and year first above written.

Joshua Yarbrough (Seal) Sarah Yarbrough (Seal)

Signed sealed & delivered in the presence of us theabove mentioned five shillings sterling being first paid. Richard Yarbrough, Francis (F) Michell, Thoms Jones, John Harrison

At a court held for Orange County on Thursday the 24th day of November 1743 Joshua Yarbrough and Sarah his wife acknowledged this their lease for lands indented to Goodrich Lightfoot Gent on whose motion it is admitted to record, and the said Sarah being first privately examined relinquished her right of dower to the land in the said lease mentioned which is also admitted to record. Test: Jonath Gibson S Cur

Release follows14th day of November 1743 ...sum of forty-five pounds current money...Witnesses Richard Yarbrough, Francis Micheall (F, his mark) Thos Jones, John Harrison....

ORANGE COUNTY, VIRGINIA

1740 25-26 June. Joshua Yarbrough witnessed a deed between Richard Mauldin of Caroline Co. and Jonathan Pratt of Orange Co.

1740 21-22 May Rich'd Yarbrough witnessed a deed between Joseph Bloodworth and Robert Hutcheson both of Orange Co.

ORANGE COUNTY, VIRGINIA

1750 1 Apr. 1750. Joel Yarbrough witnessed will for John Barnett Orange Co. VA Will Book 2.

> In will of Philemon Cavonough mentions river known by the name of Yarbrough (from Orange Co., VA Will Book 2, 1744-1778. I didn't copy page nor the date.)

ORANGE COUNTY, VIRGINIA was formed 1734 from Spotsylvania

- 1738 Tithables in James Pickett, Constable, Precinct for year 1738 Joshua Yarbrough 2 Richard Yarbrough 2
- Tithables in John Mitchell's Precinct for Year 1739 1739 Joshua Yarbrough 2

(Both taken from Orange Co., VA Families Vol. II)

1741 July, Richard Yarbrough witnessed inventory of Charles DeWitt. from Orange Co., VA Will Book 1 1735-1743.

- 1742 Orange Co. Military Commissions for Service in State Malitia, p. 238 of Orange Co., VA Families Vol. III Richard Yarbrough, Sept 1742 Ensign
- Feb. Richard Yarbrough signed as proof of validity of will of 1743 Joseph Bloodworth. (from Orange Co., VA Will Book 1 1735-1743.



1741 July Court. Richard Yarbrough, appraiser, witnessed inventory of Charles DeWitt. Orange Co, VA Will Book 1, 1735-1743, page 162.

1742 24 Mar. Richard Yarbrough, St. Mark's Parish, Orange Co., to Joshua Yarbrough of same, 100 acres on Robinson River by Fry's and Powell's. Book 7, p. 186

1742 Orange Co. Military Commissions for Service in State Militia: Richard Yarbrough, September 1742, Ensign. Orange Co., VA Families, Vol III, p. 238

1743 3 Oct. Richard Yarbrough signs as a witness to Will of Joseph Bloodworth. Will Book 1, p. 303-5.

1744 23 Feb. Richard Yarbrough signed as proof of validity of Will of Joseph Bloodworth. Will Book 1, p. 303-5.

1750 1 Apr. Joel Yarbrough witnessed will for John Barnett. Will Book 2, P.

17_____ In will of Philemon Cavonough a river known by the name of Yarbrough is mentioned. Will Book 2, P. _____ ORANGE CO., VIRGINIA Formed 1734 from Spotsylvania Co.

- 1735 14-15 July, Richard Mauldin of St. Marquett's Parish. . . Caroline Co. to Richard Yarbrough of St. Martin's Parish, Hanover Co. Lease and release for 60 current money. Book 1 & 2 pp 228-32
- 1737/38 22-23 Mar. Richard Yarbrough of Orange Co. to Ambrose Powell of same. Lease and release for £ 33.15 current money 200 acres, part of a larger tract Yarbrough purchased from Richard Mauldin on north side of Robinson River in Mr. Fry's line. . .Colo. Beverley's corner. . .. corner of Zachary Sparks.

Rich'd Yarbrough Witnesses: Zach Taylor, George Eastham, Charles Dewitt 23 Mar. 1737/38 Acknowledged by Richard Yarbrough in presence of Zach Taylor, Gent. Admitted to record. Rachel, wife of said Yarbrough, relinquished her right of dower.

Book 1 & 2 pp276-279

1737/38 22-23 Mar. Richard Mauldin of Caroline Co. to Richard Yarbrough of Orange Co. Lease and release for 25 current money, 600 acres, being land formerly by lease and release made over by Richard Mauldin to Richard Yarbrough but not being recorded within the time expressed of law is now again acknowledged.

R. Mauldin (B. 1 & 2, pp 264-67)

1737/38 22-23 Mar. Richard Mauldin of Caroline Co., Gent., to Thomas Garrett of Spotsylvania Co., shoemaker. Lease and release for 20 current money. 246 acres in the little fork. . .at the corner of Mr. Joshua Rry's with Richard Yarbrough's line. . .in a valley corner to John Wilson's. R. Mauldin Wit: Charles Dewitt, Zachary Taylor, Jas. Barbour. 22 Mar 1737/29 Acknowledged by Dichard Wayldin On pation of

23 Mar 1737/38. Acknowledged by Richard Mauldin. On motion of Richard Yarbrough admitted to record Delivered to Thomas Garrett 13 May 1744. Book 1 & 2, pp 268-71)

- 1737/38 22-23 March. Richard Yarbrough of St. Marks's Parish, Orange Co., planter, to Joshua Yarbrough of same, planter. Lease and release for 21.6 current money, 213 acres on the south side of the Robinson River. . .on the river bank at the mouth of a branch. . .in the fork of a branch. . .to the river right over against Zachary Sparks corner. (Deed Book 1 & 2, pp 272-75) Richard Yarbrough
- 1740 Edward Haley of St Marks Parish, Caroline Co. to John Yarbrough of St. Margaret's Parish, Caroline Co. for 20 pounds current money, 188 A. Book 3 & 4 pp. 472-74.
- 1741 27-28 May. Joshua Yarbrough of Orange Co., planter, lease and release for 40 lbs current money. 213 A. on south side of Robinson River on bank at south of a branch against Zachary Sparks Foner. to Ambrose Powell.

Joshua Yarbrough Book 3&4 pp 417-21 28 May 1741 Acknowledged by Joshua Yarbrough. Sarah the wife of Yarbrough relingished her right of dower.

1741 27-28 May. John Yarbrough, Junr. of Brunswick Co. to James Herndon of Orange Co. lease and release for 22 lbs current money, 188 acres which John Yarbrough, Junr. purchased of Edward Haley being part of 980 acres as by deed 27 Mar. 1740 Phillip Waters line. . .Fleets line, etc. John Yarbrough, Junr.





Gent. -- <u>Capt. John West</u>, <u>Major Wm. Wyatt</u>, Capt. Roger Malory, Capt. John Lane, Mr. Thom. ffoster, Mr. Robt. Bird, Mr. Joshua Story -- Justices.

It is ordered upon due examination of the Evidences Sumoned to Appeare at this Court upon ye said Ben Arnold;s Information against Capt. Jacob Lumpkin fc expressing and Publickly declareing divers Seditious turbulent and unlawfull wc in contempt of their Majties and their prest. Governour, that ye Clark forthwit deliver Coppys of all this Court's proceedings to Coll. <u>Richd Johnson</u>, high She to be by him carefully Conveyed to ye Hon^{ble} Governor and Councells by ye ffirs day of ye next Gen¹ Court, ye Sheriff hauving duly Sumoned the Said Capt. Lumpk to this Court he fail'd to Appeare and make his defence.

Test: Job. Howes, Cl. Cur.

Septembr ye 30, 1690.

from yardiang tamily Turkely

Then Sumoned ye abovesaid Capt. Lumpkin, Richard Yarbrough and his wiff, Ann Browne,* Ellinor Thomasson* & Ann Arnold.*

Sumoned by James Taylor, Sub. Sher.

A true Coppy,

Job. Howes, Cl. Cur.

I, the Subscriber, doe informe their Ma^{ties} Justices of <u>New Kent County</u> against <u>Capt. Jacob Lumpkin</u> of ye Same County for y^t he ye Said Capt. Jacob Lumpkin on or about <u>ye first of September</u>, <u>1690</u>, <u>att ye house of me</u>, <u>ye Subscrib</u> in company with and before Divers Evidences, did utter, express & declare diver Seditious unlawfull and dangerous words & expressions ag^t their ma^{ties} and their pr'sent Govern^r, ye Honor^{ble} ffrancis Nicholson, Esq., in manner & forme followi that being in Company att ye Said Compl'ts house at ye time aforesaid with Josep Clarke, <u>Richard Yarbrough</u>, myself & wife & severall other p'sons, & drinking the Ma^{ties} health to ye Said Capt. Jacob Lumpkin, ye said Capt. Jacob Lumpkin Sleigh itt & refused to put of his hat. Afterwards ye informer, with ye aforesaid Comp according to usuall Custome to trye ye temper of ye Said Capt. Jacob Lumpkin, Dranke ye Hon^{ble} their Ma^{ties} Governo^{rs} health when ye Said Capt. Lumpkin alsoe Sleighted, & mounting his horse Swore he was as good a man as ye Governo^r & Swor God dam him if he were there he would fight him, to which information I sett my hands this 10th of Septem^{br}, Anno, 1690.

Ben. Arnold.

This information was exhibited unto us ye day and year abovesaid. John Lane,

Test:

Robert Bird.

Sworne to in Cort, New Kent, October the 9th, 1690.

A true Coppy from ye originall.

Job. Howes, Cl. Cur.

Ann Browne, Aged 31 years or thereabouts, sworne, sayd:

That your Depon^t being att ye house of Ben: Arnolds about ye begining of September last, in Company with severall p'sons of ye neighbourhood which were drinking ye King's & Queen's health, And Joseph Clarke nameing King William & Queen Mary, and Capt. Jacob Lumpkin being there was willing to drink ye King & Queen's health but refused to name King William & Queen Mary. And ye said Joseph hath said there was a great many Kings & Queens & urged him to name them, but he refused or to pull of his hat, & when ye said Capt. Lumpkin went to gett upon his horse he said if any man came to oppose him he would fight him if itt was ye Goven & after he was upon his horse he swore a great Oath which to ye best of yo^T Depon[†] knowledge was (God dam him) if ye Govern^T were there he would fight him, & further

* BROWNS AND ARNOLDS TO-GETHER IN OLD 96 DISTRICT, SCUTH CAROLINA ANDIN. 40 GWINNETT CO, GEORGIA

Unold Josuily quartery

sayth not.

Ann Browne.

Job Howes, Cl. Cur.

Sworne to in Court, New Kent, Octob. ye 9, 1690.

Test:

Ellinor Thompson, Aged 22 years or thereabouts. Sworne, Sayth:

That yor Depont being alsoe in ye company att ye house of Ben Arnold att ye same time, did hear ye same words as Ann Browne hath declared in ye above Deposition, excepting only that y^t he ye said Capt. Lumpkin should say when he got upon his horse (if any man came to oppose him he would fight him itt were ye Govern^{or}), which your Depon^t did not hear. And further yor Depon^t did severall times hear ye said Capt. Lumpkin say he would fight ye Govern^{or}. And Joseph Clarke cut a Stick & bid Capt. Lumpkin measure itt with his Cane & he would fight him in ye Govern^{TS} behalf. And further yo^r Depon^t Saith not.

Ellinor Thompson, her mark.

Sworne to in Court, New Kent, Octobr 9, 1690. True Coppy p. Job. Howes, Cl. Cur.

Ann Arnold, Aged 18 years or thereabouts, Sworne, saith:

That yor Depon't well knoweth y^t ye within Deposition of Ann Browne is ye truth in every p'ticular & further yor Depon't saith y^t ye said Capt. Lumpkin mounting his horse said he was as good a man as ye Govern^{or} & Swore (God dam him) if he were there he would fight him. And Joseph Clarke went & cutt a Stick & bid him ye Said Capt. Lumpkin mesure itt with his cane & he would fight him in ye Governo^{rs} behalfe. And further yo^r Depon^t Saith not.

Ann Arnold.

All sworne in Co'rt, New Kent, Octor ye 9th, 1690. A true Coppy p. Job Howes, Cl. Cur.

Richard Yarbrough, Aged 38 years or thereabouts, Sworne, Saith:

That your Depon^t being att ye house of Benjamin Arnolds about ye beginning of September last, in company with Severall p'sons of ye neighbourhood & drinking their Ma^{ties} health, King William & Queen Mary, ye said Capt. Lumpkin refused to name them but said he would drink ye King & Queen's health, which did disturb Severall of ye company & words ariseing Capt. Lumpkin was for going, & severall of ye Company followed him towards his horse & amongst ye rest Joseph Clarke importuned him to stay & be conformable, but he refused & in like manner refused to name the Govern^{rs} health being named by severall of ye Company Govern^r Nicholson's health, or move his hat, but he mounted his horse & yo^r Depon^t being att some distance heard ye said Capt. Lumpkin say with a loud voyce he would fight ye Govern^r. Whereupon ye said Joseph Clarke tooke him up & threatened to beat him & alsoe pulled him off his horse. And I heard noe more from him afterwards, & further Saith not.

Richard Yarbrough, his mark.

Sworne to in Court, New Kent, Octor 9, 1690. Test: Job. Howes, Cl. Cur.

Elizabeth Yarbrough, wife of Richard Yarbrough, aged 34 years or thereabouts, Sworne, Saith that your Depon't being att ye house of ye said Benjamin Arnold in ye Company afore mentioned, did hear Capt. Jacob Lumpkin say with a loud voyce as

(LUNFIELSS CONTY, VIRGINIA)

children. Requests children prepare a deed of trust to insure that present wife (Folly) & children to him & Polly can remain of the land inherited from their mother Temperance Yarbrough; specifically says that if Sally B. Folmes makes any attempt to dispossess or draw her part in the life time or widowhood of Polly that Sally loses all her inheritance; Mentions the mill; requests that all his children share estate equally taking into account what the first set of children may receive or inherit from their grandfather & grandmother. Exrs: wife Polly; John W. Yarbrough (son) & David Street the elder. Pro 8 Dec 1928. WE 9, p 345-6.

- 1829* 17 Jan. Capt. Joseph Yarbrough inventory & appraisement. WB 9, p 368-9.
- 1836 Ol June. Susan W. Yarbrouch married Ethelbert J. Eudson. Eond date 26 May 1836, Elijah D. Hardy, Bondsran
- 1836 Ol June. printed source-Lucian W. Yarbrough married E. J. Hudson. Believe this to be error and above is correct.
- 1846 7 Mar. Rebecca N. Yarbrough married William B. Ellington, John W. Yarbrough, bondsman.

1846* 15 Nov. Joseph Yarbrough estate. Final settlement. Recorded 16 Dec 1846. Will Book 13, pp 11-12.

YARFROUGH

LUNENBURG COUNTY, VIRGINIA Formed 1746 from Prunswick

- 1760* 10 Jun. Thomas Yarbrough, 465 acres in Lunenburg Co., South side of Juniper Creek, Irby's corner; Johnson's Road, Currie's line. PR 34, pp 498-9
- 1792 26 Jun. William Yarborough & Leanus Andrews, dau of Mark Andrews, married by James Shelburne, Papt. Min.
- 1813 Joseph Yarbrough, surety for William Towler and Hannah Watson's marriage.

1820 27 Dec. Mary Ann Yarbrough married Joshua Hardy, Joel Johns performed ceremony

- 1821 18 Jan. Sarah B. Yarbrough & Curtis R. Holmes m. bond; Joshua Hardy Bondsman
- 1821 19 Oct. Martha Yarbrough married Creed W. Ellington. John J. Wells was bondsman. Joel Johns performed ceremony.
- 1822* 27 Mar. Joshua & Mary A. Hardy; Creed W. & Martha Ellington; Curtis R. & Sally B. Holmes; Mrs. Nancy E. Knight, Richard Yarbrough, Francis T. Yarbrough & Joseph Yarbrough Jr. sell to Creed Farley their interest in a tract of land which Joseph Yarbrough Sr. "now holds as tenant by the curtesey which was conveyed to Temperance Yarbrough, wife of the said Joseph by the last will and testament of George Walton, dec'd." Terms of indenture provide for Joseph to live there the rest of his life and also for Polly, the 2nd wife of Joseph Sr. to live there for the remainder of her life or widowhood. After the death of both the land then fell to Farley. Mary A. Hardy & Martha Ellington gave their oaths in Lunenburg Co, Va. - additional oaths in same Co. Deed Book 25, pages 445-47.

1827*

10 May. Joseph Yarbrough Will. Gives son Richard Yarbrough & daus Nancy P. Knight, Folly A. Hardy & Martha Ellington property already in their possession. Gives dau Fanny F. & son Joseph Yarbrough the same proportion of property when they marry or come of lawful age. Dau Sally B. Holmes, one shilling provided she does not come into the measure of other

Lunenburg County, Virginia

1750 List of Tithes Lunenburg Co. VA 1748-1783 by Bell.

Abra Marlin's list p. 147 Richard Yarbrough 1 1750 p. 149 Richard Yarbrough 1

- 1760 2 Dec. Thomas Yarbrough and wife Hannah of Amelia Co. to William Sammon of Cumberland Parish, Lunenburg Co. 465 acres on s. side of Juniper Creek Johnson's road. Witnesses: Nathaniel Mason, Travis Mason, Thomas Martin and Hannah Mason. Bk. 6, p. 509
- 1798 14 June Mark Andrews and wife, Winnifred of Lunenburg Co. to William Yarbrough of Lunenburg Co. 6 acres on Tasekish Creek below said Yarbrough's mill.
- 1798 10 Sept. William Yarbrough and wife Leanna of Lunenburg Co. to Hezekiah Filbert of Lunenburg Co. 7 acres and mill on Tasekiah Creek bounded by Joel Johns land pur. from Robt Hatchitt. Wife signed deed "Leana" Yarbrough. Witnesses: Joseph Yarbrough, Joel Johns, Charles Bryair and Edmund Lener. Bk. 18, p. 62.

Deed Book 1, page 170, King William County Virginia, copied from a photostat copy of the original deed which was very dim, in fragments with sections completely missing - 14 August 1985

This indenture made the 20th day of May in the year of his reign our Sovereign Lady Ann of England Scotland France and Ireland Queen Defender of the faith Anno Dom 1704 ---- John Yarbrough of the Parish of St. Johns in the County of King William Planter of the one part and William Aylett of the parish and county aforesaid Gentlemen of the other part Witnesseth that the said John Yarbrough for divers good causes and considerations thereunto moving but more especially for and in consideration of twenty pounds paid and four thousand pounds of good sweet scented tobacco and cash to him in hand paid go forth

(illegible)

...as being part of a greater quantity of land formerly leased sold or exchanged by the Chickahomney Indians with Arnold for other lands and by the said Arnold then of King and Queen County in St. Stephens Parish sold and conveyed to John Burt then of the said Parish of St. Stephens in the county of King and Queen as by deed acknowledged in King and Queen County court the 12th day of November 1692 may appear (and by the said Hurt of the said county of King and Queen and Parish of St. Johns sold and conveyed unto Richard Yarbrough)father of the aforesaid John Yarbrough as by deed acknowledged in court records for the said county of King and Queen the 12 of February 1695/6 may appear) and is now in the possession of the said John Yarbrough one half by virtue of a deed from his brother Richard Yarbrough and the other half as heir to his the said John Yarbroughs said father

> (entire middle of following two pages totally missing and most of the other words not legible)

Copied from photostat deed book

Deed Book 1, page 99, King William County, Virginia - Deed fragment

Philip Whitehead to Richard Yarbrough - 24th day of April in the year of our Lord One thousand seven hundred three

s/ Phil: Whitehead

Singed in the presence of us

John Yarbrough Richard Lamp (?) Abagail A. Yarbrough

16

Eliza Mhitchead relinquished her right of dower.

Book 1 1700-1885 pages 82-85 has a transcribed copy of this deed.

King William Deed Book 1, p 313 - photostateof original deeds ...

Most of the page is missing. Index says it is a Power of attorney, probably from Sarah Hurtt as the page proceeding it is a Deed from John Hurtt to John Yarbrough

Book 1, Page 317 -

Know all men by these presents that I Sarah Hurtt wife of John Hurt of King William County do hereby constitute and nominate and appoint Henry Webber of the said county to be my attorney to acknowledge ----- my right of dower of in and to one hundred thirty four acres of land owned in said county which my said husband John Hurt lately sold to John Yarbrough of the said county his premises by a certain deed of sale bearing date September 25 last past and what my said attorney shall do in the said premises I will and do hereby ratify and confirm as witness my hand this 18th day of November 1706.

Sarah Hurt

See Deed Book 1, pp 320-22 of transcribed deeds

Deed Book 1, p 231 - King William County - Deed from Richard Yarbrough to Robert Abbott

Most of Deed is illegible - see Deed Book 1 pp 202-3 of transcribed deeds

To all Christian People to whom ... presents shall comes Richard Yarbrough of St. Johns Parish in the County of King William send greeting. Now know ye that I Richard Yarbrough do by these presents for divers good causes and considerations to me thereunto moved but most especially for the ---- sum of two thousand pounds of good sweet scented tobacco and in cash to me in hand paid or secured to be paid by Robert Abbott of the Parish and County aforesaid the receint is proof I acknowledge myself to be fully satisfied contented and paid and I do hereby discharge the said Robert Abbott

Mostly illegible from here on

Book 2, page 61, King William County - photostat of originals

Know all men by these presents that we Jery Barker, John Oaks and John Yarbrough of King William County do owe and indebted unto the worshipful her Ma^J of the justice of the peace for the said county in the sum of three hundred pounds of good and lawful money of England to ----- payment thereof well and truly to be made to the law ---- justice and ---- we bind ourselves and every of us and every of our heirs exrs & admrs jointly and severally firmly by these presents witness our hands and seals this 25 day of ______ 1706 The condition of the above obligations such that if the above -- Jery Barker his heirs ----- shall well and truly pay or cause to be paid unto Mr. Thomas Smith and Flowers Smith orphans of John Smith all -----

> Jery Barker John Oaks

sale by acknowledging the same in King William County Court together with a full relinquishment of my wife's thirds or right of dower in the said lands when thereunto required the said Yarbrough his heirs &c. In witness whereof I have hereunto set my hand and seal this 25 day of September in the fifth year of the reign of our Sovereign Lady Ann by the grace of God of England, Scotland, France and Ireland, Queen Defender of the faith &c, Anno Dom 1706.

s/ John Hurtt

Signed Sealed and Delivered in the presence of

James H. Henry May H. Henry Cornelius Sanam - her mark

At a court held for King William County the 20th day of Mbr Anno Dom 1706 John Hurt acknowledged the within deed unto John Yarbrough and Henry Weber by virtue of a power of attorney to him in that behalf made by Sarah wife to the said John Hurtt rel: her the said Sarah right of dower of in and to the land conveyed by the said deed by the said Yarbrough upon whose motion it was admitted to record.

Test

Wm Aylett, Cl Court

Vere Record

Test

Wm Aylett Cl Court

Know all men by these presents that I Sarah Hurtt wife of John Hurtt of King William County do hereby constitute nominate ordain and appoint Henry Webber of the said county to be my attorney to acknowledge my right of dower of in and to one hundred thirty and four acres of land lying the said county which my said husband John Hurtt lately sold to John Yarbrough of the said county his heirs &c by a certain deed of sale bearing date of September 25 last past. And what my said attorney shall do in the said premises I will and do hereby ratify and confirm as witness my hand this 20th of November 1706.

Sarah Hurtt

Test Anthny Arnold

At a court held for King William County the 20th day of November Anno Dom 1706 the above power of attorney proven in open court by the oath of Anthony Arnold and on the motion of John Yarbrough admitted to record.

Test

Wm Aylett Cl Court

Vere record Test Wm Aylett Cl Court DEED BOOK 1, pp 320-22, King William County, Virginia

To all Christian people to whom these presents shall come I John Hurtt of St. Johns Parish in King William County in the Colony of Virginia, Planter, send greeting in our Lord God Everlasting. Now know ye that the said John Hurt for and in consideration of the sum of twenty pounds sterling money of England and two thousand pounds of good sound sweet scented tobacco, and cash to contain the sum convenient in the county aforesaid to me in hand already paid by John Yarbrough of the said Parish and County before the signing and sealing and delivering of these presents the receipt whereof and of every part and parcel thereof the said John Hurtt doth for himself his heirs &c doth hereby confess and acknowledge to be fully satisfied contented and paid hereby also discharging the said John Yarbrough his heirs &c from the same have given, granted, sold, enfeoffed (?), confirmed and firmly made over, and do by these presents give, grant, alion (sic) enfeoff confirm and firly make over to the aforesaid John Yarbrough his heirs, exrs., admrs. & assigns one hundred and thirty four acres of land lying and being in King William County aforesaid and bounded as followeth. Viz: beginning at a red Oak in William Hurtt Sr. line running thence south twenty five degrees west two hundred fifty poles to a corner hickory near William Hurtt Sr. Rowling road, thence North two hundred sixteen poles to a dead red oak corner tree near Mauskin Path in sight Yarbrough's plantation thence north twenty one degrees west fifty two poles to a corner red oak on a small hillside near a branch, thence North sixty four degrees west six poles to a corner gum in a small branch, thence north thirty two degrees west thirty two poles down that branch the watercourse thereof to the turning thereof thence seven degrees west ten poles down to the watercourse of that said branch to the mouth thereof to a small ash and gum sapling close by a swamp, thence down that swamp the several courses and turnings nearest north eighty four degrees east ninety two poles to a white oak sapling at the mouth of Yarbrough's spring branch close by the said swamp from thence up that branch by a line of marked trees south twelve degrees east twenty four poles to a corner red oak, thence south twenty two degrees twenty poles to a red oak near Yarbrough's fence, thence along the said fence by a straight line of marked trees, over branch seventy eight poies to the red oak where it first begun, to have and to hold the said one hundred thirty acres of land being the same more or less within the bound above said as it is now marked and laid out by Henry Weber at the request and by the consent of both parties, to him the said John Yarbrough his heirs and assigns forever, together with all houses, edifices, buildings, conveniences, and appurtenances whatsoever thereunto belonging or any ways appertaining and of what nature kind or quality soever, and in as full large and ample manner to all entents and purposes as land is usually held or granted in this Colony the said one hundred thirty acres of land being part of a greater tract of land containing five hundred forty and six acres of land which was granted to the said John Hurt by patent bearing date the 2 day of May 1706 and the said John Hurtt doth for himself, his heirs, exrs. and admrs. covenant promise and agree that he and they will forever warrant and defend the above mentioned hundred and thirty four acres of land to the aforesaid John Yarbrough his heirs, exrs. admrs. & assigns forever, ag't the claim of any person or persons whatsoever by from or under him the said John Hurtt his heirs, exrs. &c or any of them and the said John Hurtt doth hereby further oblige himself his heirs, exrs, or assigns to execute this his deed of

Deed Book 1, pp 202-3

To all Htian people to whom these presents shall come, Richard Yarbrough of St. Johns Farish in the County of King William sends greeting. Now know ye that I Richard Yarbrough do by these presents for divers good causes and considerations me thereunto moving, but more especially for the just sum of twenty thousand pounds of good sweet secented tobacco and cash to me in hand paid or secured to be paid by Robert Abbott of the parish and county aforesaid the receipt whereof I acknowledge myself to be fully sattisfied, contented and paid and do hareby these presents acquit and discharge the said Robert Abbott and his heirs &c from every part and parcel of the same have by these presents bargained, sold, transferred, assigned and firmly made over unto Robert Abbott his heirs and assigns one tract or parcel of land with a plantation thereon situate lying and being in the parish and county aforesaid containing by estimation eighty acres be ye same more or less with the bounds following, beginning at a poplar standing by the spring branch in John Hurtts line, so along the said John Hurtts line to the line of William Hurtt Sr so along the said Hurtts line to the line of Maurice Floyds land, so along the said Floyds line til it meets it with the line of John Hurtt and so along the said Hurtts line to the first beginning place. To have and to hold the aforesaid parcel of land contained in the bound aforesaid with all houses, edifices, and buildings, orchards, gardens, pastures and pastures grounds fences and all enclosed grounds, with all woods, underwoods waters water courses with all privilege and appurtenances thereto belonging in a free large and ample manner as land is usually held in this colony and I Richard Yarbrough do for myself my heirs, exrs. further agree to and with ye said Robert Abbott and his heirs &c that they and every of them shall forever peaceably and quietly use occupy posses and enjoy every part of the aforesaid premises from the claim, right, title and interest whatsoever and that ye land is free & clear from all encumbrances &c whatsoever and that I have good right in & to the said land, to make sale thereof to the said Robert Abbott & his heirs &c and further I do oblige myself my heirs &c that I will at the next court held for this county of King William or at ye request of ye said Abbott & his heirs &c at any court after acknowledge this my sale with my wife right of dower in & to the premises. In witness whereof I have hereunto set my hand and seal this 8th day of Nov 1704.

s/ Richard Yarbrough

Signed Sealed & Delivered in the presence of

William Pollard Joseph Cockram Benj. Arnold

At a court held for King William County ye 8th day of November Anno Dom 1704 Richard Yarbrough presented and acknowledged ye within deed unto ye within named Robert Abbott as also William Aylett by virtue of a power of attorney to him in that behalf made by Sarah wife to ye said Yarbrough rel: her the said Sarah right of dower of in and to the land conveyed by the said deed unto ye said Abbott upon whose motion it was admitted to record.

Test Wm Aylett Cl Court

Vere Record Test ORDER BOOKS OF ORANGE COUNTY, VIEGINIA 1734-1735

book I 1734-1739

Page 471

In action of debt between Fredrick Bomgardener/ otherwise called Chedrick Bourgardoner, plantiff, and Richard Yarbrough, defendant, the defendant not appearing judgment is granted for plantiff against said defendant and Joshua Yarbrough, his security, for whatever sum sued for and the declaration shall appear to be justly due unless the said defendant appear at the next court to answer the said action.

--- e

needer inte

• • •

3

to any and

-

and might

1000

ないの

i's

ORDER BOOKS OF ORANGE COUNTY, VIRGINIA 1734-1755

Book 1 1734-1739

Page 412 1738

In action trespass ? upon the case between Zachary Martin, plantiff and Richard Yarbrough, defendant, on the said defendants motion a special importaned? is granted him until the next court.

1-1-1-1-1-

ANT POR

in and

A State

- market

Co. S. S. Stand

1 and the

100

and the second s

- 次國明

4 122

6213.87

14 路道

- Adam

いたな

「三月二日」

1 日本の目的で、 データンドログ

2 11/13

a take

東京の部門

To All

F. 427

In the suit brought by petition of Zachery Martin, Plantiff against Richard Yarbrough, defendant. Defendant appeared and on his motion time was given him to consider the declaration and appear to answer it in the next court.

Page 447 23 Mar 1738

In the action of trespass upon the case between Zachery Martin plantiff and Richard Yarbrough, defendant, the defendant pleaded he did not assume ? and plantiff joining in the issue therefore the tryal is referred until the next court.

Book 455 1738

In the suit by petition brough by Richard Yarbrough assignee of Thomas Putman, plantiff, against William Dwett, defendant for two hundred pounds of tobacco. The defendant appearing pleaded payment and ?? tryals ??? the parties ??? themselves upon the court who having heard the witnesses and arguments of both parties adjuded the defendant is not endebted to the plantiff wherefore it is considered by the court that the plantiff take nothing by his bills and that the defendant go thence without pay and that said said defendant recover against said plantiff his costs by being ? ? his defense in this behalf expended.

Page 456

In the action of debts between Fredrick Bungardour/otherwise called Chadrick Bunegardoner, plantiff and Richard Yarbrough, defendant, the defendant being called and failing to appear and the sheriff having returned a copy left Jolus Newpok????? it is the plantiff motion??? ordered that an Alias Copias?? against said defendant returnable to the next court.

Pege 468

The action of trespass??? upon the case between Zachary Martin, plantiff and Richard Yarbrough, defendant, is continued to next court. Book 2 1739-1741

Page 6 26 June 1739

7???

In the action of transpess upon the case between between Zachary Martin, plantiff and Richard Yarbrough, defendant is postponed by consent.

Page 17, June 1739

-In the action of trespass upon the case between Zachary Martin, plantiff and Richard Yarbrough, defendant is dismissed agreed.

Page 17 June 1739

In the action of debt BETWEEN Frederich Bomgardener/ Otherwise called Chedack Bumgardener, plantiff and Richard Yarbrough, defendant, the plantiff moving for special bail, Ambrose Powell in open court undertook that the defendant if he should be lost in the said action would pay the condemnation of court or render his body to prisch or the said Ambrose Powell do it for him whereupon the defendant pleaded payment and the plantiff joyning in the issue, the trial is referred until next court.

Page 44 July 26, 1739

The action of debt between Frederick Bourgardner/ otherwise called Chedack Bumgerdener, plantiff, and Richard Yarbrough, defendant, is continued to next court.

Page 52 Aug. 23, 1739

In the action on the dobt between Fredrick Bourgardener, plantiff/ otherwise called Chedack Bumgardener and Richard Yarbrough, defendant, for six pounds nineteen shilling and two pence current money, the defendant came into court and confessed juggment to the plantiff for three pounds seven pence current money wherefore it is considered by the court that the said plantiff recover against the defendant the said sum of three pounds and seven pence current money together with his costs by him in this behalf expended.

Page 72 27 Sept. 1739

A Suit by petition brough by Joshua Yarbrough, plantiff, against Timothy Ferrill, defendant, dismissed.

instant

-1:4

1 str

interver?

3 - 122.5

- neg

· Start

加州村

-157

ORDER LOOKS OF ORALIGE COUNTY, VIRCINIA 1734-1755

al second

in an in the

6/marco

1.8.00

1 - 44 June !!

"ELLINKST

493

Herey (1

nas dilate このいいとない 1. 19% to 1

7. . 1 40 - 1

Richard

2 23 in a state

Book 2 1739-1741

Page 420

In suit by petition brought by Joseph Horton, gent. plantiff, against Richard Yarbrough, defendant, the shefff having returned not executed for want of time, at the plantiff's motion it is ordered that a new summons issue for the defendant returnable BEXT COUTT.

Page 420

In suit by petition brought by Joseph Morton, Gent., plantiff, against Rinkax Joshua Yarbrough, defendant, the shariff having returned not executed for want of thes, at the plantiff's motion it is ordered that a new summons issue for the defendant returnable next court. in stilled

Page 445

In suit by petition brought by Joseph Morton, plantiff, spainst Richard Yarbrough, defendant, for forty-five shillings four pence current money due by bills , the defendant failing to appear and the sheriff having returned"executed", judgment is granted the plantiff against said defendant for the sum of forty-five shillings and four pence current money and costs.

Page 446

In suit by petition brought by Joseph Horton, plantiff, against Joshua Yarbrough, defendant, for feven hundred and fourteen pounds of cross?? tobacco, due by bills, the defendant failing to appear and the sheriff havng returned "executed", judgment is granted the plantiff against said defendant for seven hundred investor :: and fourteen pounds of Cross (Croff) ?? tobacco.

buth II continued

Orange County Virginia Order Books 1734-1755

failing to appear and the sheriff having returned a copy left at the plantiff's motion it is ordered that an Alias Copias??? issue against the said defendant returnable to next court and suit is till then continued.

Page 292 27 hov. 1740

/ The action of debt between Thomas Wright Bellfield, gent. plantiff and Richard Yarbrough, defendant being agreed is dismissed.

Fage 292 27 Nov. 1740

In action of debt between Thos. Wright Bellfield, Gent. plantiff and Joshua, defendant, being agreed is dismissed.

Page 293 27 Nov. 1740

In action of debt between John Smith, Jun^r, plantiff, and Joshua Yarbrough and Thomas Taylor, defendants, being sgreed is dismissed.

Fage 262 Sept. 1740

In action of debt between John Smith, Jr., plantiff and Joshua Yarbrough and Thos. Taylor, defendants, the defendants failing to appear and the sheriff having returned a copy . it is ordered that an Alias Copies???? issue against the said defendants returnable to next court and suit is till then continued.

Page 373 29 May 1741

+ Ordered that Richard Yarbrough, Thomas Taylor, Spencer Bobo and Henry Sparks or any three of them being first sworn before a justice of the peace for this county do meet to value and appraise the estate of Charles Dewit, dec'd in money and make a return of their proceedings to next court.

Page 392 April 1741

"The action of trespass upon case between Joshua Yarbrough, plantiff and John Griggs, defendant, the defendant not appearing and the sheriff having returned not found in my bailment on the said plantiff's motion ordered that an Alias Copiss??? issue against the said defendant returnable next court.

Page 413

The action of trespass upon case between Joshua Yarbrough, plantiff and John Griggs, defendant, the defendant not appearing and the sheriff having returned "he kept me off with a gun." At the plantiff's motion it is ordered that said plantiff that an Alias Copias issue against said defendant returnable to next court. 使进步

1

1. 香料

27.5.4

の

A 22 2

112

present.

1.10

「「「「「

File"

43-4

rch 1

41

Set.

800

ORANGE COUNTY VIRGINIA ORDER BOOKS 1734-1755

Book 2 1739-1741

Page 739

In the suit by petition brough by David Kurhead, plantiff, against Richard Yarbrough, defendant for two pounds fifteen shillings current money due by bills judgment is granted plantiff against defendant for said sum of two pounds fifteen shillings current money and costs.

Page 73

In the suit by petition brough by Christopher Zimmerman, plantiff, against Joshua Yarbrough, defendant for one pound 11 shillings and one penncy, the balance of an account the plantiff having by oath proved his account, judgment is granted him against said defendant for said sum of one pound 11 shillings and one penny current money and costs.

Page 135 Thursday 26th day Mar. 1740

Ordered that all tithables belonging to Thomas Taylor, Henry Spanrks, Wm. & John Elcomb, John Gibbs, Mark Vernal, Theor Putman, and Richard Yarbrough clear the road from the Parsons Ford to Cole Grynes, his quarter, according as it is laid off by the said Henry Sparks, Wm Halcomb and Zachery Sparks and the said Yarbrough be hereby appointed overseer of the said road and it's further ordered that he cause the highways to be cleared and the bridges be repaired by the said gang in the said precinct according to law and that they be excused from all other roads.

Page 254 25 Sept. 1740

In suit by petition brough by James Whiting, plantiff, against Richard Yarbrough, defendant, for two hundred pounds of tobacco and five shillings and eleven pence cash due by account, the defendent failing to appear, the plantiff made oath to his account and thereupon judgment is granted the plantiff against said defendant for the said sum of two hundred pounds tobacco and five shillings and eleven pence cash and cost.

ANT A WAR

11.147

1.2.084

Page 260 Sept. 1740

In action of debt between Tho⁵ Wright Bellfield, Gent., plantiff, against Richard Yarbrough, defendant, the defendant failing to appear, judgment is granted the plantiff against said defendant and the sheriff of this county for thirty-one pounds eight shillings and 9 pence current money, the sum in the declaration mentioned unless said defendant appears at the next court to answer the said action.

Page 260 Sent. 1740

In action of debt between Thomas Wright Bellfield, Gent., plantiff against Joshua Yarbrough, defendant, the defendant

YARBOROUGH CAPSULES--VIRGINIA4

CALENDAR OF STATE PAPERS.

CHAS. YARBROUGH TO GOV'R RANDOLPH. [1786. December 14th]

Having seen an advertisement in the public papers that the place of Commissary of Military Stores at the Point of Fork was vacant, he becomes a candidate for that position.⁵

> A. DUNSCOME TO GOVERNOR RANDOLPH, [1789. April 30th]

Enclosing a letter from R'd Yarbrough, of Surry County, and one from Charles Russell, of Blandford, relating to delinguent commissioners, commissaries, and others.⁶

VIRGINIA COUNCIL JOURNALS, 1726-1753

May the 2nd, 1727 Present The President

Cole Digges

Peter Beverley

John Robinson

William Byrd Nathan¹ Harrison Mann Page

* *

John Carter Rich'd Fitzwilliam John Grymes, Esqs.

On the petition of Henry Willis Setting forth that about seven Years ago there were surveyed for Richard Yarborough of King William County 400 acres of land lying in the Fork of Rappahannock River in Spotsylvania County That the said Richard Yarborough nor any person for him hath hitherto sued out any patent for the said Land, neither is the survey thereof returned, into the Secretary's Office, whereby the petitioner conceived that the Entry and Survey granted him the petr. to enter for survey and take out a Patent for the said Land It is Ordered that unless the said Rich'd Yarborough being duly served with a copy of this Order do appear out his pretensions to the said Land and show cause why he hath not hitherto sued out a Patent the same be granted to the petitioner.⁷

^{*}In 1704 John Yarborough owned 150 acres in King William, and Richard Yarborough 350 acres. In Spotsylvania, June 1, 1761, William Garrett and Elizabeth, his wife, sold 600 acres to Alsop Yarbrough, of Hanover County.⁸

[1800 Poll for Republican Ticket Electors⁹]

THURSDAY, January 23rd, 1800.

-36-

YARBOROUGH CAPSULES--VIRGINIA

VIRGINIA SOCIETY OF THE CINCINNATI. 2

. . . list of original members of the Society of the Cincinnati in the State of Virginia . . .

Virginia Officers and Men in the Continental Line.3

Lieutenants Yarborough, Charles

Officers of the State Line During the Revolutionary Period.⁴

Lieutenants

Yarborough, Charles

0

A List of Some Officers and Soldiers (of Virginia) of the Revolutionary Army.⁵

Lieutenants

Yarborough, Charles

Revolutionary Army Records. 6

D. O. Ramepeaugh, Sep'r 19th, 1779. F. Off. Maj'r Lee.

*

*

The Devision to be in Readenis to Change its Ground at Eight oClock to morrow morning one Reg't is to Remain in Camp near Suferings, the Artificers are to Remain on their presant Ground until further orders. Capt. Young D.Q.M. will Call on Maj'r Lord Sterling this after Noon at fore oClock for Directions as to the Ground to Be.

The Commissarys are to Draw ten Days provisions from morristown the first and tenth Regts to Remain on the Ground Charles Yarbrough 1st Lieut.

²Virginia <u>Magazine</u> of <u>History</u> and <u>Biography</u>, Vol. VI, No. 1 (1899), p. 29.

13	1, p.	29.							
	³ Same,	Vol.	II,	No.	3	(1895),	p.	254.	
	"Same,	Vol.	II.	No.	4	(1895).	n.	361	
	Same,	Vol.	II,	NO.	4	(1895).	D.	363.	
	⁶ Same,	Vol.	XX,	No.	_	(1912),	p.	142.	

-28-

Comments have come from various subscribers concerning the struces we published in the first issue. Yes, they were all structures we published in the first issue. Yes, they were all structures were surprised when they recognized tree close resemblances with members of their own families to "to Yarboroughs pictured.

Yours, very truly. Charles & Yarborengh Geon Amath Yarborough

It will be our policy to publish free of charge queries subscribers have about Yarboroughs. We are beginning the practice with this issue, and will probably publish subsequent queries with every other issue.

CDY & JSY

RECORDS from COLONIAL VIRGINIA

EARLY IMMIGRANTS

In 1654 Christian Yarblow [sis] immigrated to York Co., itrginia. Thomas Willis was the patentee or party bringing

RECORDS of the HOUSE of BURGESSES

[One well known facet of Virginia history is the House of Burgesses. First convening in 1619, it was the first representative legislative body in America.²]

"At a Grand Assembly began at Green Spring, the 20th day if February 1676, these following Orders of Public charge were made and allowed, vis. *** To Richard Yarberry [sic] 6,000 "ps. of Tobacco *** #3

"Att a Generall Assembly Begun att James Citty the 16° day of Aprill in the Thirty sixth years of His Maj^{ties} Raigne And In the years of our Lord 1684. These following Orders of Pub-

24

lique Charge and Levy were made *** New Kent County *** To Rich^d Yarburgh [sic] for his service severall tymes in discovering the Seneroa Indians and other publique service wth Co¹¹ Byrd 001620 [lbs. tobacco] *** =⁴

"x^{ber} 7th 1685 *** The Report as come from ye Committee of Claimes, relating to ye New York and Albany Charge is by ye house allowed of and M^r Auditor Bacon is desired to pay *** To Rich^d Yarborough Interpreter for his voyage & services L.20 s.00 d.00⁺⁵

"Saturday the 13th November. 1686 *** Resolv'd, that the Severall Claims for disbursements on the New Yorke Voyage viz. *** To: Richard Yarborough as Interpreter L20..00..00 *** Be paid by M^r Auditor out of the impost of three pence per gallon according as was resolv'd the last meeting of the assembly."⁶

"Wednesday April 21st, 1756. *** Resolved, That the following claims from the County of Culpepper, ought to be paid by the Public, viz. *** To John Cave, James Kash, William Twiman, and Joel Yarbrough, Foot Soldiers, each 92 Days, 1380 lbs. [of tobacco] each. *** *⁷

STATUTES of the LEGISLATURE

"At a GRAND ASSEMBLIE held att James Cittie By prorogation from the one and twentieth day of Septmeber, in the yeare of our Lord 1674, to the seaventh day of March, in the eight and twentieth yeare of the reigne of our Soveraigne Lorc Charles the second

ACT 1

An act for the safeguard and defence of the country against the Indians. *** ...and forty one men out of the lower parts of New Kent county to be garrisoned at one ffort or place of defence between Yerburyes [sig] house and Chickahominy Indian Towne Landing on Mattapony river... *** "⁸

....

Thalton Co. Va.

from it m + Mary Justely.

Jaseph yarhraugh manied Temperane Thelton Dec. 19, 1785

Knorr's- Marriages of Prince Edward Co., Va. 1754-1810

Joseph Yarbrough and Temperance Walton Dec. 19, 1786, daug of George Walton

Sur. Fr Watkins, married 12 Jan 1787.

- Joseph Yarbrough and Polly Ellington, daug of John Ellington, who consents. Sur. Forrest Farley, 15 April 1805
- Walton Knight and Nancy Hughes Yarbrough, daug. of Joseph Yarbrough, 20 May 1805 Joseph Yarbrough consents. Consent of Woodson Knight father of Walton. Sur. William Name Morton.

Marriages of Pittsylvania Co., Va by Knorr

James Yarborough security for Pendleton R. Wilkerson and Jane Harris 1822

Richard Yarbrough, Aged 38 years or thereabouts, Sworne, Saith:

That your Depon^t being att ye house of Benjamin Arnolds about ye beginning of September last, in company with Severall p'sons of ye neighbourhood & drinking their Matles health. King William & Queen Mary, ye said Capt. Lumpkin refused to name them but said he would drink ye King & Queen's health, which did disturb Severall of ye company & words ariseing Capt. Lumpkin was for going, & severall of ye Company followed him towards his horse & amongst ye rest Joseph Clarke importuned him to stay & be comfortable, but he refused & in like manner refused to name the Govern^{TS} health being named by severall of ye Company Guern^T Nicholson's health, or move his hat, but he mounted his horse & yo^T Depon^t being att some distance heard ye said Capt. Lumpkin say with a loud voyce he would fight ye Govern^T. Whereupon ye said Joseph Clarke tooke him up & threatened to beat him & alsoe pulled him off his horse. And I heard noe more from him afterwards, & further Saith not.

RICHARD YARBROUGH, his mark.

Sworne to in Court, New Kent, Octor, 9, 1690.

True Coppy p.

Test:

JOB. HOWES, Cl. Cur.

Elizabeth Yarbrough, wife of Richard Yarbrough, aged 34 years or thereabouts, Sworne, Saith that your Depon't being att ye house of ye said Benjamin Arnold in ye Company afore mentioned, did hear Capt. Jacob Lumpkin say with a loud voyce as he satt upon his horse y^t th would fight ye Govern^r. And further Saith not.

ELIZ. YARBROUGH, her mark.

Hath Sworne to in Court, New Kent, October ye 9th, 1690.

JOB, HOWES, Cl. Cur.

Editor's note: Virginia Magazine of History and Biography editors follow the above article with comments explaining the loyalty of some Virginians to the earlier English reign of the Stuarts, such as were that of Captain Lumpkin, and that the great majority of Virginians pleased with the assession of William and Mary and gave them cordial and loyal support. The comments go on to say that little information remains about Captain Lumpkin, and give his Mattapony Church, King and Queen County, Virginia, tomb epitaph, which indicates that he died in September, 1708 at the age of 64.

1Virginia Magazine of History and Biorgaphy, Vol. VI, No. 4 (1899), pp. 389-96.

-13-

/ second se			
Grantor/Residence to Grantee/Residence Witnesses	Book, page Date Other Info.	Legal Description	
Thomas Yarbrough/Nottoway Parish, and wife, Hannah Amelia Co., Va. to William Sammon/Cumberland Parish, Lunenburg Co. wit: Nathaniel Mason Travis Mason Thomas Martin Hannah Mason (her mark)	Bk.6, p.509 Dec.2, 1760	465 ac. on s. side of Juniper Cr. Johnson's Road	
William Morris/St. Andreas Parish, Brunswick Co., Va. to Richard Yarbrough/Naherin Parish, Brunswick Co., Va. wit: none recorded	Bk.9, p.94 Apr.19, 1763	386 ac. on Br. of Grassey Cr.	

LUNENBURG	co.,	VIRGINIA	DEED	ABSTRACTS ¹³

Richard Yarbrough/Brunswick Co., Va. to William Pitchford/Brunswick Co., Va. wit: none recorded	Bk.8, p.48 May 10, 1764	386 acres on Br. of Grassey Cr. granted to William Mor- riss, May 12, 1759
Mark Andrews/Lunenburg Co. and wife, Winnifred to William Yarbrough/Lunenburg Co. wit: none recorded	Bk.18, p.45A June 14, 1798	
William Yarbrough/Lunenburg Co. and wife, Leanna to Hezekiah Filbert/Lunenburg Co. wit: Joseph Yarbrough Joel Johns Charles Bryair Edmund Lener	Bk.18, p.62 Sep.10, 1798 wife signed deed "Leana Yarbrough"	7 ac. and mill on Ta- sekiah Cr. bounded by Joel Johns land, pur. from Robt. Hatchitt

13By editor.

LUNENBURG CO. MARRIAGES

Yarbrough, John W.-surity for Rebecca W. Yarbrough

Joseph Yarbrough—suriety for William Towlers and Hannah Watson in 1813

MartharYachroughOand (1824dby. JEalenghns; \$Grocy, 188an Wells

Mary A. Yarbough and Joshua Hardy married 27 Dec. 1820 by Joel Hohns.

Rebecca W. Yarbrough and William Ellengton, 7 Mar. 1846; surity John W. Yarbrough Married 10 Mar. 1846 by John Thompson

Sarah P. Yarbrough to Curtis R. Holmes 8 Jan. 1821 Sur. Joshua Hardy.

Susan W. Yarbrough to Ethelbert J. Hudson, 26 May 1836, Surity, Elizah D. Hardy. W Married 1 June 1836 by John Thompson who gives first name of bride as Luciann.

William Yarbrough and Leanner Andrews married 26 June 1792 by James Shelburne

Martha Yarbrough and Creed W. Khikha Ellengton 18 Oct. 1821 married 19 Oct. 16261x 1821 by Joel Johns, sur., John Wells.

Lunenburg Co. men er Res. James Shelluine, Baplist Hulian Yarkrough, son g William and Many (Mitchell) Randell Yarbrough married Hannah Mitchell, daug y John Cd. 1770)-Boddie Historicae Multian 4. 1763 Va d 1831 Fairfield C. Sc. serned in Author 4. 1763 Va d 1831 Fairfield C. Sc. serned in Souther In Rev. war. M. 1782 Charlotte Burner DAR. - 799-961 55-

fist g tithes Lunenhung Co. Va 1748-1783 Bell. 1758 Richard Yashrough 1

P:147

some Richard Yardrough 1

P. 149.



e which etween

eth his y deed binson. ne, and

hen he

le conof la h



of land

Harry nmonwning. service

homas ter of

s son;

umber litical

•

life of the county. The sons of Mr. Lucien Robinson, who was a son of Samuel Robinson: S. Straughan Robinson was for many years, Chairman of the Board of Supervisors; L. D. Robinson was Treasurer for about forty years; and Col. Charles O. Robinson was also a member of the Board of Supervisors.

For many years there was a private school for girls conducted at Mt. Pisgah which served the generation with exceptional educational opportunities.

(9) FAIRFIELD PLANTATION

On October 25, 1699, Col. Edmund Jennings, a member of the Council of State, was granted 570 acres of land lying on the south side of the Mattapony River in Pamunkey Neck, beginning at the mouth of Lower Herring Creek, and thence along Gravelley branch, the lines of Peter White, Richard Yarborough's land, Foard's cornfield, in King and Queen County.⁴⁶

The same year, Col. Jennings had received a grant to 200 acres, on June 6, 1699, in Pamunkey Neck on the south side of the Mattapony River adjoining Deep Bottom Run.⁴⁷

There was some conflict with the College Tract and the patent was rerecorded. Col. Jennings had appeared before the Committee and asked to have his patents approved.

On October 23, 1703, Col. Edmund Jennings was granted a large tract of land, adjoining his previous grants, which contained 3,490 acres of land lying between Herring Creek and Moncuen Creek near Mill's branch and next to Francis Hill's land in King William County.⁴⁸

The last of the grants to Col. Jennings in Pamunkey Neck was made on October 2, 1704, to 1,900 acres of land lying on the south side of Herring Creek and the south side of Beaver Dam.⁴⁹

This large tract of land covered the area from Moncuen Swamp to Herring Creek which was nearly ten square miles; one of the largest tracts in the county of King William.

It is not known when Col. Edmund Jennings disposed of all of this land, but when he died in 1727, his estate was sold by his

47 Ibid., page 204

49 Ibid., page 587

⁴⁶Land Patent Book No. 9, page 13

⁴⁸Land Patent Book No. 9, page 586

vlett

vien

acral Philip Aylett and Judith Jett was killed in the Capitol tother son who succeeded his nane Aylett (1832-1900). Col. ademy and the University of many years, Commonwealth's

he rank of Colonel' when he m of Armistead's Brigade. He

arough (1838-1895). who married R. T. Goodwin; C. Calloway; Philip married Di. Moses D. Hoge; Jr.: Di. arch in 1900, Sallie Clark of Matrick Henry Aylettt.⁵¹

TON

urfield Plantation was devised ad his wife Ann. John Aylett,

ed con, John Aylett and to lorever the several parcels of ugh, John Donner, Jr., John is and his wife, Jos. Hall and devise to my said son, John ever seven hundred acres of which formerly belonged to ontiguous- beginning at the ven my son Philip and runtil it includes the said John Aylett married Mary Merriweather, daughter of Nicholas Merriweather and Elizabeth Crawford, his wife. He was dead by 1744, having his widow with some legal provisions made for her. The property which he had from his father, was entailed and was to revert to his brother, Benjamin. It so happened that both of these sons, John and Benjamin, died without issue and, under the provisions of his father's will, their lands reverted to William Aylett (1703-1744) the son who had received a marriage allotment in Essex County. This provision in the Will of William Aylett explains the sale of the lands of the two sons, John and Benjamin, for William Aylett was sealed in Essex County.

William Aylett, Will of, made 29 March 1744, and proved 28 August 1744, He named his deceased father, William Aylett of King William County, his four daughers: by the first marriage with Ann, daughter of Col. Henry Ashton, Elizabeth who married Wm. Boothe; and Ann who married Augustine Washington; by the second marriage with Himborh Pakridger daughter of "Colt George Eskridge of "Sandy Points" Anne who married Richard Henry Lee of "Chantilly"; and Mary who married Thomas Ludwell Lee: his brother, John Aylett, deceased, and brother, Benjamin Aylett, deceased.

It is not known when John Aylett died but it is certain that his land, which he had under his father's will, was sold and it went into the Estate that was later the property of Col. James Macon, which plantation contained the exact amount of land willed to John Aylett by his father William Aylett.

King William, September 19, 1768

To be Sold on Tuesday, the 18th day of next month at the plantation of Mr. James Macon, deceased, in King William County, several valuable slaves, a large stock of horses, cattle, sheep, and hogs, quantity of wheat, oats, corn and pease ... Also will sell at King William Courthouse on Thursday the 14th day of November next a tract of valuable land in King William County near Aylett's warehouse, situated on the road to Newcastle containing about 700 acres (adjoining a large tract whereon the subscriber now lives.

William Aylett

William Aylett lived at "Fairfield" and had married the daughter of Col. James Macon (1701-1768) and was the logical person to altend to the business of his late father-in-law. William Aylett's plantation and the plantation of Col. James Macon adjoined. The widow of James Macon survived him for a number of years. She was the daughter of Col. Augustme Moore of Chelsea and she had two daughters. Elizabeth who was the first wife of Bartholomew Dandridge and Mary, the wife of William Aylett. Elizabeth Moore Macon in her will made in 1779, appointed Bartholomew Dandridge

833

General Philip Aylett Died 1848 Born 1787

wife of General Philip Ayleo Died 1860

Judith Page

There were two sons born to General Philip Ayleti and Judith Page Waller his wife. Patrick Henry Aylett was killed in the Capitol Disaster in 1870 in Richmond, Va. The other son who succeeded his father at Montville, was Col. William Roand Aylett (1832-1900). Gol. Aylett was educated at Rumford Academy and the University of Virginia. He studied law and was, for many years, Commonwealth's Attorney for King William County.

During the Civil War he rose to the rank of Colonel when he retired, being then in Pickett's Division of Armistead's Brigade. He was severely wounded at Sailor's Creek.

He married, in 1858, Alice Brokenborough (1838-1895).

They had seven children: Sallie, who married R. T. Goodwin; Pattie Waller who married Dr. Geo. C. Calloway; Philip married Christine Fernquest; Alice Page married Dr. Moses D. Hoge, Jr.; Dr. William Roane Aylett (1871-1956) married, in 1900, Sallie Clark of N. C.; Bessie B. married A. B. Mitchell; and Patrick Henry Aylettt.⁵⁴

(10a) KENNINGTON

The second portion of the large Fairfield Plantation was devised to John Aylett, son of William Aylett and his wife Ann. John Aylett, in 1733, entered into his inheritance.

Item. Give and bequeath unto my beloved son, John Aylett and to the heirs of his body lawfully begotten forever the several parcels of land I hold by deeds from John Yarborgigh, John Donner, Jr., John Donner, George Clements, John Hawking and his wife, Jos. Hall and Abraham Spencer. I likewise give and device to my said son, John Aylett and to his heirs and assigns forever seven hundred acrea of land out of the tract aforementioned, which formerly belonged to Edmund Jennings, Esq., to be laid off contiguous beginning at the upper end of the seven hundred acres given my son Philip and running upwards taken the whole breadth the reacting said quantity of seven hundred acres.

516 Virginia Biography, Tyler, page 1090

John Ayiett i Merriweather and 1744, leaving his w property which h revert to his broti sons, John and P visions of his fat (1703-1744) the s County. This prov of the lands of th was scated in Esse

> William Aylett 1744. He nam-County, his fo of Col. Henry who married Elizabeth: Esk Points Anne Mary who ma deceased, and

It is not kno land, which he h the Estate that a plantation contai by his father Will

> King William, To be Sold ction of Mr. J. valuable slave quantity of v William Courtract of valuhouse, situat-(adjoining a l

William Ayl of Col. James attend to the In tation and the j of James Macor daughter of Cidaughters, Eliz Dandridge and Macon in her w that the said George Parker is since dead, field of Essex County now lays Claim to the said land or some part thereof, but without having yet such but or obtained any patent for the same whereby the pet conceives that the entry of the said Parker and the claim of the said W* Dangerfield under him are according to the orders of the Government become void, and praying that leave may be granted to him the pet to enter for, survey and take out a patent for the said land, it is Ordered that unless the said Will" Dangerfield being duly serv'd with a Copy of this order do appear before this Board at the next Court of Oyer & Terminer, and make out his pretensions to the said land and show Cause why he hath not hitherto such out a Patent, the same be granted to the pet';

On the petition of Henry Willis Gent setting forth that about

seven years ago there was surveyed for Richard Yarborough of King W" County 400 acres of land lying in the Fork of Rappa-hanock River in Spotsylvania County : that the said Richard Yarhanock River in Spotsylvania County, that the said Richard Yar-borough nor any person for him hath hitherto sued out any patent for the said laud, neither is the survey thereof returned into the Secretaries office, whereby the pet conceives that the Entry & Survey of the said Yarborough is become woid, and praying leave may be granted him the pet to enter for, survey and take out a patent for the said land. It is Ordered that unless the said Yarborough being duly served with a Copy of this Order, do appear before this Board at the next Court of Oyer & Terminer and make out his pretensions to the said land, and show cause why he hath not hitherto sued out a patent, the same be granted to the pet'.

Whereas Henry Willis Gent did on the 16" of June last past exhibit his petition to this Board praying leave to enter for ten thousand acres of land in Spotsylvania County surveyed about three years ago for Edmund Jenings Esq' W" Jenings & James Taylor, & no patent sued out for the same, and the said Edmund Jenings W⁼ Jenings and James Taylor having had noRobert Cartes James Blair Philip Ludwell John Smith

William Byrd Alliam Cocke lann Page & Robert Porteus Esq"

3 may 1.1

5

£

n Linvis

The Governor Has.

On reading at this Board the petition of William Hall of Glocester County praying that a patent may inside in his name for three thousand acres of land lying in Esser & King & Onese Countys formerly granted him by order of the General Court at lagged from Coll^o George Morris together with the petition of William Gradock an infant in behalf of himself, John Cave, Jn^o Eckholis & William Glover, who have a patent for part of the Sd Tract & elso, a boad from the sd William Hall, for conveying the whole to them apon a consideration whereof one half hath been already paid It is by content of both parties ordered that one half of the Tract in dispute by granted by patent to the s^d Hall, & that he assign the other half thereof to the s^d William Cradock, John Cave, John Eckholls & William Glover to whom it is also ordered that patents be granted for their connective Shares, upon their paying & refunding to the Executors of Samuell Gradock deceased their pro-portion of the consideration paid It is in a his lifetime for the Sd that patents be granted for their respective Shares, upon their paying & refunding to the Executors of Samuell Gradock deceased their pro-portion of the consideration paid of them in his lifetime for the Sd and. Christopher Smith & William Gradnam having petitioned for Stoping Severall patents Sued out or from a Richard Yareborough & John Higginson for Land in Kinst, finance County as interfering with a prior Entry made by the Return of the sector of the Arguments of both parties It is ordered by the County as interfering with a prior Entry made by the Return of the sector of the petitioner So much of the Land already Surveyed for the sector for the petitioner So much as together with the Land slead to the been by Jn^{*} Higginson shall compleat their quantity of the besided of the them by Jn^{*} Higginson shall compleat their quantity of the besided acres, according to the entry made by them with the sector of the Marrant to enquire of the fascheat of the lands of Martiner Alexandres (Marrant to enquire of the Sacheat of the lands of Martiner Alexandres (John Powell & Marian his wife having this day made spread to this Board their equitable pretensions to her Majestien favour, as having paid since the decease of the afored Nicholas the far gratter part of the purchase of the Sd Tract. It is ordered by the Governor in Council that unless the Sd Tract. It is ordered by the Governor in Council that unless the Sd Tract. It is ordered by the Governor in Council that unless the Sd Tract. It is ordered by the Governor in Council that unless the Sd Tract. It is ordered by the Governor in Council that unless the Sd Tract. It is ordered by the Governor in Council that unless the Sd Tract. It is ordered by the Governor in Council that unless the Sd Tract. It is ordered by the Governor in Council that unless the Sd Tract. It is ordered by the Governor in Council that be granted to the aforenamed John Powell & Martant his wite, they paying the Com-position & all other Charges arises to the Sd Escheat. Dra the petition of H

October

and the state

Dood. Hil; to Barratt (continued) .

7-X

3 31

Queon County, planter, for 1 45 Sterl., 550 acres lying in Kin Archivos Division. William County, adjoining Brays Sweep. Wit. Joseph Bickloy signed John Hill junu William ha Edwi Gathrie Jone Hill

.

7-R

Deads

Virginia State Lib

Dend. 16 April 170

of St Stephens in parish of St John

Laing part of a part

Fonny and Margaret. 22rd 1703", lying of Manhaoomano swa"

lote: These recor arranged as best the

widently the onto

South East side o in Mr Madison's F Lated 15th April

winal x Williams isha x Thomas

1:1 . 681:0 179.

Fin , "" Mn. 17, AND STATE

rorlam 115.

1 3 1/5,4+ 1

1 10 5

12 1

+ top 240

Recorde

tere is part of the

Mantation".

Mitnesses

inves Wood

Book 1. 1702-1707

10.1

Recorded Sing William County 20th November 1703.

Deed. Yurbrough to Aylott. Fred Brek 1 + " C 1704.

Ibide page 15C. Deod. 20 May 1704. John Yarbrough of the par. of St. John is! William Co., Flanter, sells to Wm Aylett, Gent. of the same m and Co., for L 20 Sterl. and 6000 lb, tobo., 200 abros in St. par. King William Co., on the bank of Wattapony River, adj. is Crock, ots., "bhe said Land being part of a greater Cuantity of formerly x x cold x by the Chickshomany Indians with arnold for Lands and by the said Arnold then of King and Queen County is Stephens Parish sold and conveyed to John Hurt then of the al parish of St Stephen and County of King and Queen (as by Feri apknowledged in King and Queen County Court the 12th day of im ber 1892 may appear) and by the said Hurt of the said Courty ' King and Queen and parish of St John (sic) sold and Courty : Rich'd Yarbrough (father of the aforesd John Yerbrough as by w acknowledged in Court held for the said Courty of Ming and A the 12th law at ffebruary 169676 may appeare) and is now in it Passeepice of the said John Yatbrough and halfs by virtue fi from his brother Rich'd Yarbrough and the other salfs as wer lie the cill John Yarbroughs Der'nd ffather"

Arigail Tarbrough to rolingulat hor r'. ... Einz William Solat. inter ine a alig BA

Titze: 195 Names destroye...

Frank - 21-2 Million Contage in - 241.

1 Brea

conner of Autoritings Solis to brained

.........

1 200 11 Teners of "they. "& Ort. 1753. Francis Falls of our 12+4. , and 1/0. Tructy and woll colored firing West. Source and and Their norch't' to collect dobts, etc. signed ffran Weile

Witnesson John West John Graves Herry fior

in the

Roce King William Co. 20 in., 170

Fing Williams Co. Recents

1722 Hilliam 21 Yarbeaugh to Martin Chandler deed Eleaned wife relinguishes dower. 1722 - - land sold which was patented by Denug Unitiongh (p. 54, 55)

1790 List of surveys of Jas. Taylor, Surveyor of King Tellian Co. Kecords. Valleam Yachrough 400 acres Um Helmes Richard Yarbiangh 400 acres " Deven Han Keconics Brack XI Reherby Richard Charles XXIV Keherby att development one g ad menus hater 391 Jahn Jackstright one g ad menus hater in dehelf of themas + 7 lower Ir, et uphar, The phan the second - 21 12392 Jula yould to Wim aylett on profiter home Wal XXXII In Hist may P1703 Line Burk I 040 I Eling the surfe Phillip Hibitehand If Glouwster Ce to Rechard gardering h. 1702 Jame Junonsi na uhrne. Book I P. 51,52

Anne Yarbrough married John Freeman -- no date given.

()

Extracts from King William County Records from Va. Hist Mag. KENKXXXXXXXXXX Vol. XXIV p. 389 King Wm Co. Records Book XI xpxn368 pp 11, 112, 117

1704 Richard Yarbrough and Sarah, his wife sold to Robert Abbott (deed) p. 390 1706 John Yarbrough one of administrators in behalf of Thomas and Flour Smith, orphans of John Smith.

p. 392 Copied with xeroxcopier

Vol XXXI King Wa Records from Va Hist Mag. Vol XXXI

1703 deed Book V p. 40

Philip Whiteheac of Cloucester For and Eliz. his wife to Richard Yarbrough.

16 215

1702 same persons as above.

Vol. XXXII of Va Hist Mag.

- p. 75 mf Rent Rolls of King William Co. 1704 John Yarborough 150 acres Richard Yarborough 300 acres
- p. 119 What I have copied about Richar Yarbrough petition of Henry Willis (should put page no on my copy.

p. 1704 John Yarbrough owned 150 acres in King Mm. Co. kiphard 350 acres.

- Western The

KING AND QUEEN COUNTY RECORDS -- from Tyler Quarterly Magazine Vol 24

- 112 112

page 389

1704 Richard Yarbrough and wife, Sarah to Robert Abbott, deed .-- witness Joseph Cooperham (aiss page 111, 112, 117)

Page 390

1706 Mary Barker, John Oakes and John Yarbrough administrators in behalf of Thomas Smith and Flower Smith, orphans of John Smith.

5 492

Lage 392

1704 John Yarbrough, planter, to Wm. Aylett, deed. Land sold and exchanged by the Chickshoming Indians with Arnold for other lands and by said Arnold, of King and Queen County sold to John Hurt

of K. and Q (St. Stephens Parish) Deed arknowledged in K. & Q. Nov. 12, 1691 and by said Hurt sold to Richard Terbrough, father of said John as by deed for 1/2 interest conveyed from said John's brother Richard Yarbrough (P. 104-133 Modern)

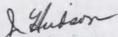
+ + 5 AL * . - +

Williams-Marriages of Goochland Co. Virginia 1733-1815

John Yarbrough and Barshada Harris, daughter of William Harris—21 Oct. 1762. Sur. William Meriwether; Wit. Wm. Spurlock and Fanney Yarbrough. (John is son of Thomas & Kikk Grigg Yarbrough p. 10

2953 18

A Richard Yarbrough to Tabitha Johns Dec. 23, 1817 (Old Southern Bible Records) /



- Susan W. Yarbrough and Ethelbert-5/26/1836, Elijah D. Hardy, security-Lunenburg Co.
- Sarah P. Yarbrough and Curtis R. Holmes 1/8/1821 Joseph Hardy, security. Lunenburg Co.

T. B. Yarbrough and Annie W. Page 27 Aug. 1891 from Religious Herald, Richmond Va.

Temperance Diansha Yarbrough (daug. of Richard and Tabitha) to William T. Harrison June 4, 1833 (Old Southern Bible Records.)

+ William Yarbrough and Leanus Andrews June 26, 1792, Lunenburg. Ref and the Bart
 William Yarborough (son of William and Mary (Mitchell) Randall Yarborough
 M. Hannah Mitchell, dau. of John (d 1770) Boddie
 William b. 1763 Va. d 1831 Fairfield Co., So. Car. served in Rev. War
 married 1782 Charlotte Burnes DAR no 79961

Joseph Yarbrough, surety for William Towler and Hannah Watson 1813 Lunenburg Co. Va. also for Thomas for Thomas Staples and Sarah Smithson in 1814 Lunenburg Co. Va.

Petersburg Va - Heatings Court Marrige Register Noel Hadell merried Eliza & Mathins Feb 24, 1286 Surety - RC Zarbraugh

t

Therefer -0 x a i : 13 about man Jugalo mile for kitanon age 38 aques dies 5 7.4 1822 2 " i 72A 1823 38 7. yly 2-1 -21 1511 - 2-71 and e Urm.

The Register of Christ Church, Middlesex County, Va.

+

- p. 142--Sarah, daughter of Griggs and Elizabeth Yarbrough born Feb. 20; baptized Mar. 21, 1735
- p. 146--Griffin, son of Griggs and Elizabeth Yarbrough born Nov. 28; baptized Dec. 4, 1737.
- p. 169--Griggs Yarborough and Elizabeth Lewis married June 27 (Banns) 1735
- p. 192--Elizabeth Yarbrough died Mar Mar. 4, 1738-9

Register & St. Peters Parish NewKent Co. K. I John, son g Thomas Zjarbrough departed this life aug. 13, 1717.

ALBEMARLE PARISH REGISTER Surry County, Virginia

Patty Yarbrough, daughter of William and Hannah Yarbrough, b. Oct. y; c. Nov. 13, 1768. gdpts: Samuel Mitchell, Martha Han(?), Ann Mitchell--p. 221.

is

- William, son of William and Hannah Yarbrough, b. Mar. 15; c. April 23, 1779 gdpts: Seymour Powell, Chamberlain Jones, Susanna Jones.---p. 306
- + Rhoda Yarbrough, daughter of William Yarborough and wife⁺Hannah, b. Sept. 18; c. Nov. 7, 1773; gdpts. Peter Cain, Rhoda Harwell, Mary Mitchell-288
- Mary, d. of Lazarus Yarbrough and wife Sarah, b. Nov. 18, 1742 c. Mar. 6, 1742/3 gdpts. Wm Yarborough, Mary Hix, and Mary Dickens.
 - Mary, d. of Wm. Yarborough and wife Mary, b. June 21, c. Sept. 28, 1746 gdpts. --

Mary, d. of Sam'l Yarborough and wife Mary, b. Oct. 19, c. Dec. 5, 1773

Yarbrough godparents

+

- William Yarborough, Anne Yarborough and Susanna Parham godparents for Frances,
 d. of Charles and Sarah Judkins. 1739
- + James Yarborough, James Spane, and Eliza Whitehead godparents of Thomas, son of James and James ?? Horn. 1744
 - William Yarbrough a Mary Yarborough and B. Rutherford Randall godparents of Mary, daughter of Peter and Olive Randell. 1761
 - Rich'd Yarbrough, Fred^k Jones and Suzanna Christian gdpts of Bathurst, son of Augustine and Mary Claiborne. 1774
 - William Yarbrough, Wm. Woodward and Phoebe Randall gdpts of Peter, s of George and B. Rutherford Randall 1750

Wm Yarbrough one of gdpts of Thomas, s of Wm and Mary Wynne

Wm Yarborough gdpt of Charles son of John and Amy Carlton.

THE DOUGLAS REGISTER by JONES

Marriages of Goochland Parish ist James Malton Parish

- Alsop Yarborrough in Hanover to Sarah Macnemara in Albemarle Co. April 16, 1768 page 10
- + John Yarborough and Barsheba Harris both of this parish Oct. 22, 1762 pg. 7

+ Frances Yarbrough and John Haines June 16, 1783

Baptisms

- John Yarbrough and Bathsheba Harris, a son, Daniel, born July 27, 1763, baptized Aug. 28, 1763 p. 65
- Thomas Griggs Yarbrough and Mary Spurlock, a son named Randolph Norman, born June 15, 1756; baptized July 11, 1756 p. 49

Thomas Griggs Yarbrough and Mary Spurlock, a son, Richard, born Feb. 1, 1759; baptized Mar. 4, 1759 p. 54

Thomas Griggs Yarbrough and Mary Spurlock, a son, James, born Dec. 20, 1764; bapt. Mar. 3, 1765 p. 70.

Mary Yarbrough, a daughter named Elizabeth, born Sept. 5, 1764; baptized Oct. 7, 1769 p. 69

MARRIAGE BENDS AT LOUISA 1767 - 1800

:

A HISTORY OF LOUISA COUNTY, VIRGINIA

John Dicken and Catherine Darnell
The Jack Assold and Hilly abits 1990
John Groome and Lydia Groom
Joseph Chiles and Susan Graves
Samuel Perkins and Jane Johnson
John Wood and Sarah Hambleton
Nathan Hall and Mary WoodOctober 11, 1784
The second biomation in the second
A Loss Themastern and Ann Clopton Anderson
The When is and headfor lift
William Pettus, Jr. and Lucy W. Pettus
Joel May and Jane Editabeth Yancey
George Johnson and Jane RoweOctober 20, 1784
Beber Barris and Mary Davis
George Johnson and Jane RoweJuly 30, 1784 Robert Harris and Mary DavisDecember 27, 1785 Robert Cole and Susan Sansum
Robert Cole and Susan Sonsum. January 3, 1785 Thomas Wash and Susan Fox. January 3, 1785
C Cillada and Mally lines
D. M. sand Sarah White
The Manager and Luca Surface and
Pri Alialat and babala lerinne
William Crenshaw and Sarah Baker
Lewis Sims and Peggy Lenord
lames Wood and Ann LipscombSeptember 7, 11.1
John Sims and Petty Smith
Robert Groom and Frances Panal
Robert Groom and Prances Fahar. October 13, 1788 Charles Foster and Molly Luck. October 25, 1786
Scorge Goodloe and Judith Honaud,

Blaxton Gen Mark H. Go John Sargeni Waddy Thou Christopher Thomas Shre John Badget Joseph Woo William Art Randolph W Christopher Benj. Moss William Tri-Elijah Hawk Augustus Y. Robert Dun John Ward . Reuben That Elijah Long William Bu: John Bailey James Trice Charles 1974 Thomas Bib Abraham Es Thomas Las Nicholas Me William Wi Thomas M. Anthony La: Bartlet Grav Nicholas Mr Mattin Walt John Plennts William Beg Webert Shet Y. Gian C. Thomas Chi John Slavi, Free Rossie Spenser Col-John Smith. Plandes Su Nathan Ten Charles 7th

258

Be it knowne unto all men by these presents that I Richard Pasmuch?? for and in consideration of the natureall love and affection which I doe bear unto Edward Yearborrough sone of Edward Yarborrough late of York ? doe give unto Edw: Yarborrough, Jun. and his heires and assigns one pide black and white cowe calfe being marked as followeth viz cropt on the right eare a hole in the right and soe slit out and the fore part of the left eare cut out to have and to hold the said cow calfe with all her female increase unto the said Edward Yarborrough Jun. or his heires or assignes for ever from and against all men shall and will warrent and for ever defend by these presents the male increase descending backe unto me the said Richard Pasmuch?? or my heires or assines in witness whereof I have hereunto set my hand and seal on the 25th day of May 1646 and in the twoe and twentyeth year of the Raigne of our sovevrigne lord Charles by the grace of God King of England

> Signed Rich. R. Pasmuch???? the seale

> > 0

0

C

Sealed and delivered in the presence of John Pefet 3 Sudgun on Juryion or Jurgion after studying this I think it is Petit W. Baxter??

YARBROUGH

YORK COUNTY, VIRGINIA Formed 1634 - Original Shire

1645

23 Jan. Edw:Yarrbough, son of Edw: Yarrbough, deed of gift of one brown cow calfe, from Richard Lee. York County Record Book 2, page (about 100)

1646 25 May. Richard Pasmuch gives to Edward Yarborrough Jr., son of Edward Yarborrough, dec'd, a cow calf. Record Book 2, page 142.

1658 "It is ordered that the Sheriff convey Edward Yarbrough, son of Edward Yarbrough, deceased, to the next court to be delivered to constable and from that constable to another constable until he be delivered to Col. Robert Abrall, who is desired by this Court to dispose of him to his Mother or other ways which are fitting. Next Court to be 24 Aug 1658." York County Book III - Wills, Deeds and Orders, page 28

SPOTSYLVANIA COUNTY, VIRGINIA

- 1761 1 June Wm Garrett and wife of Spotsylvania Co. to Alsop Yarbrough of Hanover Co. 600 acres in Spotsylvania Co. 135 pounds current species. Book F., p. 223.
- 1785 Joel Yarbrough witnessed deed of Thomas Chiles and Mary, his wife, Oct. 1 of Caroline Co. to Henry Terrell of Spotslyvania Co. DB F, p. 392
- 1797 26 June Jeremiah Yarbrough witnessed a deed between John Parrish of Spotslyvania Co. to Henry Hewlett of Caroline Co. DB F p. 495.

Jeremich Zerbrough Family Shiet 30 ih ash 1768 m. B Temp. Richards son of ambrose & Mary mason yackrough

tamily groupsheets CDLS

Jeremiak Gashrough Jane Burds P 410 had sold his part of James Epilsouph, deceased land to Groves zactionings hope 1816 Brook & P. 205

Franklin Ca Ga beads

Jeremiah Typakes shat \$70 A. 1836 50 man g Stephent Susen Layton yardrough gran Dumphay & May Blackstek 4 gigs son ambrose & Mary Maron +

245. ZAS

Hind Rendo 27 Caroline Co. Ja. andri Books 1752-1754 maninge Reards R 3775 Jernich Zurhieugh man 18. witnedes duck detuin John Phruich & Apotrylanie & A Joserna Barlang Jand heads Py/2 Josernah Tradhsough couther 238 10 mar 1753 activing heat Butho durinett Plenting + Bank Revemberd Jerenich Yurkwyh Timkshit 689 Jeremich Gardonygh men 4 1834 Jankowyh Tanka Janis Jadwyk 8-37-1807 son 3 Thomas & Maille Janis Jadwyk 8-37-1807 Clarke Co., Hu. Here med Zackrouch authouse 288 Rentemen for Batho. Durretto administration gester of formes debuise Careline Co the Orler Book 1750-1754 all this fail of James Gulaufrideld and. The blonge thellemain 137, 138 Inabler Co. In Deet

Spotsylvania County, Virginia Records

ALSOP YARBROUGH, JOEL YARBROUGH, JEREMIAH YARBROUGH

- Deed Book F, 1761-1766 Deed dated 1 June 1761 from William Garrett and Elizabeth his wife of Spotsylvania County to ALSOP YARBROUGH of Hanover County, Virginia for L135 currency 600 acres in Spdsylvania County. Witnesses: Wm. Garrett, Jr., Wm. Taylor, Lewis Day. Recorded 7 Sep 1761 (2)
- JOEL YARBROUGH, Charles Terrell, James Mason and Wm. Cook were witnesses to a deed recorded 1 Nov 1785 between Thos. Chiles and Mary his wife of Caroline County, Virginia, and Harry Terrell of Spotsylvania County, Virginia (3)
- JEREMIAH YARBROUGH, Robert Coleman and Aylett Waller were witnesses to a deed recorded 3 Sep 1797 between John Parrish of Spotsylvania County, VA and Henry Hewlett of Caroline County conveying 301 acres in Spotsylvania County for L205.4 (4)

St. Peters Parish, New Kent County, Virginia

John, son of Thomas Yarborough born August ye 5th 1717

1. Spotsylvania County Records by Wm. Armstrong Crozier 1955

- 2. Supra pg. 223
- 3. Supra pg. 392
- 4. Supra pg. 495
- 5. St. Peters Parish Records, New Kent County, Va. 1684-1786, pg 148 by C. G. Chamberlayne 1937

Index to Deeds of Prince Edward County, VA Grantors

June 1, 1883 Yarbrough, Anne E to Davis, John B. 35 p. 240 11 23 Dec. 1803 Archibald_et al ex to Smith, Owens b. 14 p. 59 200 A Henry, ex, to Walker, Wm book 5 p. 444 160 A. 8 Dec, 1772 11 18 Nov. 1771 James etal to John Rowlet Jr. b. 4 p. 82 1897 Tax deed J. D. et al by clk to SmithWickclippe b. 44 p. 47 26 A 16 Nov. 1897 same as one above 11 23 Aug. 1898 J. D. et al to Robt W. Price 182 A, Book 44 pp 387-388 18 March 1873 John R and Lyconia to Creed Hardaway 10 A, Book 30 p. 404 " John R. to Lyconia Yarbrough 28 A, Book 31, p. 361 22 Dec. 1874 11 24 Dec. 1874 John R. and Lyconia to Jacob Morton 28 A, Book 32, p. 409 11 17 Mar. 1856 Joseph D & Heymrea?? to Wm W. Yarbrough 118 A. Book 27, p. 135 ** Joseph D. 240 acres of land to Frances Wooton Book 27 p. 220 18 Feb. 1857 " Jos D. and Hymera to Mary Dejaruette 12 A. R & D R R 17 Sept 1873 Book 30, p. 518 " Richard to Nat'l J. Palmer Int Est Martha Wallen or Waller? Book 22, p. 168 " W. West to Davis, John D. 131A Pr. Edw. Co. Book 43 p. 550. 23 Aug. 1897 Grantee's Index of Deeds of Prince Edward County, Virginia Yarbrough, Henry from Edmund Leewood, 15 Sept. 1770 deed, Book 4 p. 120 1. 11 , James S. from Thomas Owen book 6 p. 103 deed Apr. 22, 1771 2. , John R. from James R. Harding, book 28, p. 116 deed 38 A 3. R & D R R, 15 Aug. 1860 23 Apr. 1799 Power of Attorney Joseph Yarbrough from Thomas Moore 4. book 11, p. 355 5. Deed 15 Oct. 1855 Joseph D. Yarbrough from Washington Watkins 118 A, Book 27, p. 87 R&DRR 6. Joseph D. Yarbrough from Wm Henghart Exe Int 240 A Green Bay, Book 30 p. 231 17 Mar. 1856. 18 June 1872, deed, Joseph Yarbrough from R. H. Dejarnett 261/2 A. Green Bay, 7. Book 30 p. 231 8. 22 Dec. 1874 deed Lyconia (or Lycoma) from John R. Yarbrough 28 A., Book 31, p. 361. 9 William W. Yarbrough from Hiram W. V. A. Wall, Int. 10A+ Book 26, p. 427 10. 17 Mar. 1856 William W. Yarbrough from Joseph D. Yarbrough, deed 118 A Book 27, p. 135.

(PRINCE EDWARD COUNTY)

1794*

17 Feb. William Yarbrough, final estate account. There is an oath attached, sworn to in Nansemond County, Va, by Richard Yarbrough which states the reason that appraisers were not present at the sale was because of his remote situation & apprehensions that the estate might be wasted by an imprudent brother who had been in possession of it and who had wasted a considerable part of it, says negroes fled to him in Petersburg to prevent James S. Yarbrough conveying them to Mississippi the place that he was then destined for..reason he is tardy filing estate was that he had settled with all parties interested under his father's will except a younger brother who also went out of this county but he having safely returned Richard felt it right to transmit papers to Prince Edward Court to be recorded. Oath was made 25 Oct 1793. Will Book 2, pp 205-3 & 221-23.

1796*

2 Sep. George Walton will. Names: son Robert Walton- " estate he has in possession formerly lent him & lands in the State of Georgia that "I received titles for by directions of George Walton of that State", Leaves to Rober the slaves & property he formerly lent to his daughter Mancy Hughes Moore - Robert to sell them & divide proceeds among the children of daughter Nancy. Dau: Fatty Knight -all estate formerly lent her: Leaves in trust in hands of W odson Knight 300 acres land where 'dau Suckey Morton lives lying between Colling's line hogpen branch, camp Creek, Bush River; Dau Doshia had married John Walton & gone t: Georgia - leaves her - slaves formerly lent ner, if dau Doshia died without children husband to have slaves provided John Walton paid 200 prunds towards a british debt George W. owed; Son John Walton - 1100 acres both sides Bush River below the whetstone; Woodson Knight for sole use of George's dau Sally Betts 300 acres land E side of Campt Creek-Sally wife of W. Betts. This property to go to wife Martha Walton in case of Sally Betts death. Dau Temperance Yarbrough all she has in possession (including land) except one half of the mill & its appurtenances; Son Thomas - lands on Bush River; Granddau D shea Morton; Wife Martha - 4,000 acres of land on the North side of Green River in the Kentucky G vernment; half mill on Maherran, other estate, for life to do with as she pleased (no mention of widowhood). After wife's death to go to sons John & Thomas so long as the never interferred with their mother's use of it..tney forfeit in that event. Wife Martha whole & sole Executrix no appraisement or inventory be taken & she not to post any security or give any account of her transactions. Wits: Juel Puckett, Isaac Read, James Young. Prov Jul 17, 1797 WB 3, np 77 - (long will - 5 legal pages typed.

	\mathbf{a}	3	-	
	м,	- 4	1	
-	. *		1	

22 June. Richard Yarbrough of Caswell Co., No to Nation J. Palmer of Caswell Co., NC. "Whereas Richard Yarbrough is indebted to certain parties conveys to Nathaniel J. Palmer 3L acres on County line Creek ...his interest in the estate of his late Father. Joseph Yarbrough of Lunenburg Co now in possession of Mary Tarbrough...his interest in the estate of Martha Walton, deceased. late of Prince Edward County now in possession of John W. W Mary Yarbrough in trust ..DB 22, pp 163, 169. Also recorded in Caswell Co, NC DB DD, P 146.

- 1975 19 Sen. Joseph D. Yarbrough, son of W. W. Farbrough married Hymera V. Watkins, dau Edwin & America Watkins
- 1355 15 Oct. Joseph D. farbrough George T. Watkins & Susan A. his wife & Washington L. Watkins who is a minor by Com⁴ convey to Joseph D. Yarbrough 119 acres known as "Scofield" for \$300.00. DB 27. P 37
- 1356 17 Mar. Joseph D. Yarbrough & Tomera his wife converto William W. Yarbrough a tract in Prince Edward & Lunenburg known as Scofield on which William W. Yarbrough now lives. 3650.00. DB 27, P 135.
- 1807 19 Feb. Joseph D. Yarbrough to Francis Wooton, Trustee, both of Prince Edward Co, tract the bought from Wm H. Hughart, 200 acres. DB 27, p 220.
- 1373 17 Sep. Joser. D. Yarbrough & wife Hymera to Mary de Jarnette, colored, 12 acres them our from R & D RRy. DB 30, F 513

(PRINCE EDWARD COUNTY)

1799

22 Apr. J seph Zarbrough buys land from Thomas Moore. Book _____ P.___

1975*

15 Apr. Joseph Yarbrough & Polly Ellington marriage bond. Joseph Yarbrough & Firrest Farley bondsmen: Wit: F. Watkins, clerk. Filly daughter of John Ellington, who gives consent.

- 1975* 20 May. Nancy Highes Yarbroigh & Walton Knight marriage bond. Walton Knight & William Morton bondshen; Ben Watkins, wit. Joseph Yarbrough, father of Nancy Highes Tarbroigh gives his written consent to the marriage dated 18 May, 1805 wit by Joseph Smith Jr., Wm Morton & Thomas Walton. Written certification from Woodson Knight that his con Walton is of lawful age wit by Thomas Walton; Norton, Wm; Higes Morton.
- 1307* 17 Jin. John Ellington will. Pro 21 Sep 107. Names Wife Elizabeth; sons: John W. & Greed Ellington; Daus: Frances Farley: Elizabeth Farley: Pollev Marbrough; Fatience Ellington, Lenea Ellington: Son Mourning Ellington: Son William Ellington: Exrs: wife Elizabeth & Forrest Farley & Cack Rice. Wits Thomas Pettus: Robert Flippen. 18 Apr 1903, Elizabeth Ellington takes path as Executrix & Joseph Marbrough posts bond of S10,000. Book ____ P____
 - Note: Polle, Ellington was 2nd wife of Joseph Marbrough. Creed Ellington married 1321 Martha Marbrough, dau of Joseph Marbrough & his first wife Temperance Walton.
- 19171 17 Sec. Martha Walton will. Pro 27 Seo 1313. Names: Granddau Elizabeth Smith Dupuy; Son Thomas; Children of Thomas - Thomas. Robert George, Mary, Martha, Elizabeth. Catherine, each got a slave: Gradau: Dosha Davie: Granddau out of will; Josep. Yarbrougn, son-in-law, one-half mill at double bridges; Granddau Nanc- Higles Knight; Residue of estate divided into 7 equal parts with following each receiving one-fifth: Son Thomas: children of day Temperance Yarbrough; children of dan Susanah Morton except Hughes Morton; sons of Son Robert-Robert & Thomas; dau Salley Betts. Also leaves property nusband George Walton loaned to Elisha Betts to day Salle ; Betts. "I intentionally leave out of my will my day Martha Knig t & my son John B. Malton & all grandchildren not mentioned." Exrs: Joseph Yarbrouge & son Thomas. Mits: Alex. Marshall & George F. Burkes, Lydia Williams. WB 1, P 55

(PRINCE EDWARD COUNTY)

1771*

4 Mar. William Yarbrough Will; "sick & weak"; Names Sons: James Smith Yarbrough; Osweld Yarbrough, Richard Yarbrough, William Yarbrough, Joseph Yarbrough; Dau: Elizabeth. Exrs: sons James Smith Yarbrough & Richard Yarbrough. Wits: Richard Beasley, Jun, Thomas Hughes, Janney Yarbrough. Prov. 13 Nov 1771. W3 1, p 135.

1771*

1771

2 May. From <u>The Virginia Gazette</u> "All persons having any demands against the estate of William Yarbrough, deceased are desired to make them known to James Smith Yarbrough, in Prince Edward County, or to me in Blandford, before the 10th of September next, that provision may be made to satisfy the same; and those indebted to him are desired to make payment soon. Richard Yarbrough. Purdie & Dixon, Printers, Col 2, page 3

wm Yarbrough - brief inventory filed WB 1, p 147.

1785* 11 Mar. Jesse H. Walton will. Names his sisters son George Walton Moore...one Negro Girl slave named Betsy. Remainder of estate to father and Mother, George & Martha Walton. George & Martha named Exrs. Recuests no appraisement or inventory be made. Wits: Rice Scott, Thomas Eroadway, John Harrison, John Walton. Pro 21 Feb 1791. WB 2, p. 108

1795

19 Dec. Marriage Bond of Joseph Yarbrough & Temperance Walton spinster Dau of George Walton. Jos. Yarbrough & Francis Watkins bondsmen. Marriage date 12 Jan 1786.

YARBROUGI:

PRINCE EDWARD COUNTY, VA Formed 1753-4 from Amelia

1745

Eristol Parish Vestry Book & Register (p =page nos from book). Technically the first dates should be in Amelia County. They are shown under Prince Edward just to keep records together.

James Smith, son	of William &	Dianner	Yarbrough	b. 2	Sep	1745
Richard				18	Mar	1747-8
Elizabeth dau				23	Oct	1750
William son				7	Anr	1753
Joseph				4	Nov	1758
Ruth, their Negro	girl slave			b.15	Jul	1751
Marsilva				22	Mar	1753
Anthoney	boy			1	Mar	1763
Sukey	girl			31	Jan	1766

3 May 1768 13 Feb 1769

Dianer, wife of Wm Yarbrough departed life 18 May 1767 age 42 years

(pp 394-5

Tom

Nanny

1757

Wm Yarbrouch, Clerk of Brick Church, paid 1,125 lbs Tobacco (p 166)

1758 Wm Yarbrough, Clerk of Brick Church, paid 1,500 lbs Tobacco (p 168)

girl

1760 Wm Yarbrouch, Clerk of Brick Church, paid 2,000 lbs Tobacco (p 172)

> Wm Y - Church wardens pay Wm Yarbrough 3 lbs 2 shil. 9 pense out of parish money for keeping of John Reeves 3 weeks, 3 days in his sickness & for his funeral expenses. (p 174)

.1770 Wm Yarbrough for sundry services, 100 Lbs. (P. 175)

1771

21 Mar. "ordered that Robert Armistead be appointed clerk of the Vestry in the Room of Wm Yarbrough, Dec'd." (P. 223)

Book 4 of Orange Co., Va. Order Books continued

and on the defendant's motion the judgment obtained by the plantiff against him and Russell Hill and Jerewish Rapon his securities is set aside and the defendant saith he hath said in the declaration mentioned according to the writing obligatory in the said declaration and of this he puts himself upon the country and the plantiff likewise, therefore the trial of the issue is referred to the next court.

Shat-

- and

(more)

H. Margers (The second

State:

1.4091

THE T

-10-27

01134

ANT THE

- 27-6

1.00 0000

(day at

-per l 436-1 经相关 15-SAM BUSP 1

Page 496 27 June 1746

Edward Spencer, Gent. plantiff)

against)) Richard Yarbrough, defendant)

This day came the plantiff by Wm. Waller, gent., his attorney, and the defendant being returned arrested was solernly called but caue not, therefore on the motion of the plantiff it is ordered that unless he appears here at the next court and answer the plantiff's action, judgment shall then be endered for the plantiff against him, the said defendant and Richard Mauldin, his security for the debt in the declaration mentioned.

In debt

ORANGE COUNTY, VIRGINIA, ORDER BOOKS 1734-1755

Book 5 1747-1750 Page 20 Sat 25th of July 1747

The attachment brought by Christopher Thomas and others against the estate of Richard Yarbrough is continued til next court.

Page 54 Friday, 28th Aug. 1747

Horne Upon the attachment brought by Christopher Homes, George horne? (Home), Jeremish Ra-sor (Rapor) and Rybel?? Hill against the state the estate of Richard Yarbrough this day came the parties by their attorneys and the defendant not appearing to reploy (preplay) the effects condemned in the several garnisher hands whereupon 1.00 the said plantiff produced in court a transcript of a judgment of this court obtained by Daniel Hornby, gent. against them as ??? recognance of bail, therefore it is considered by the court that the spec E 75 the plantiff recover against aforesaid defendant thirty nine 792.9 pounds seventeeen shillings and five pence to be discharged 100 by the payment of nineteen pounds eighteen shillings and eight 橋町 pence with interest thereon after the rate of five per cent per annum to be computed from the 29th of September 1743 to the time 1.00% appending this amount shall be paid to the said Daniel Hornby and one hundred eighty two pounds of Rett #15/or 150# tobo' tobacco, the cost of the said judgment together with their costs by them about and the their suit in this behalf expanded.

Page 280 Aug. Court 1750

On the motion of Joel Yarbrough a witness for Richard Tawlor at the suit of Marian Barnot Ex^T of John Barnet, dec'd against the said Tawler it is ordered that the said Rich^d Tawler pay him one hundred pounds of tobacco for four days attendance at this court according to law. 5 1500

= 1

4 × 1

1

Book 6 1754-1755

Page 27 Thursday 25th day July 1754

The petition of Hugh Boyles against Richard Yarbrough is dismissed. Book 4 of Orange Co., Va. Order Books continued

and on the defendant's motion the judgment obtained by the plantiff against him and Russell Hill and Jeremiah Rapon his securities is set aside and the defendant saith he hath said in the declaration mentioned according to the writing obligatory in the said declaration and of this he puts himself upon the country and the plantiff likewise, therefore the trial of the issue is referred to the next court.

4 Page 496 27 June 1746

Edward Spencer, Gent. plantiff)

against In debt Richard Yarbrough, defendant)

This day came the plantiff by Wm. Waller, gent., his attorney, and the defendant being returned arrested was solemnly called but came not, therefore on the motion of the plantiff it is 5299923 ordered that unless he appears here at the next court and answer the plantiff's action, judgment shall then be endered for the plantiff against him, the said defendant and Richard Mauldin, his security for the debt in the declaration mentioned.

19.0

(Training

10.100

Berrall 1 95.51

and and

1. 1000

-ignat

-

- NER

-10000 (and No. of Contraction acteria-Harge and the C COLORA 1.00.00

BOOK 4 OF ORANGE CO. VIRGINIA ORDER BOOKS CONTINUED

by the court that the plantiffs tecover against said defendant and William Russell, gent. sheriff of this county eight pounds three shillings and eight pence current money the debt in the declaration mention and their costs ?????? and said defendant Mercy, but this judgment except as to the costs is to be discharged by the payment of four pounds one shilling and ten pence together with interest, thereupon to be computed after the rate of 5% per annum from the 29th day Sept 1743 to the payment.

Page 484 Thursday 22 May 1746

Wm. Waller, Gent., having obtained an attachment against ' the estate of Joshua Yarbrough who hath privately removed himself out of this county or so absconded so that process cannot be served on him for three pounds current money due from said Joshua to the said William. This day came the plantiff who proved his demand to be just by his own oath, therefore it is considered by the court that the plantiff recover against the said defendant the said sum of three pounds and his costs by him about his suit in this behalf expended and Edward Spencer, gent., appeared and being sworn saith that he is endebted to the defendant in three pounds seven shillings and three pence half penny which he is ordered to pay to the plantiff in discharge of this judgment and to restore the residue if any to the defendant.

Page 513

The petition brought by Richard Yarbrough against James Suggitt is dismissed.

Page 309

Daniel Hornby, plantiff) against) In debt Richard Yarbrough)

The defendant not being arrested on the motion of the plantiff by his attorney a Fecicias?? Capias is awarded him against the said defendant returned to the next court.

Page 465 March 1746

(Wm. Russell, gent., late sherif of Orange Co. plantiff. In case) against

(Richard Yarbrough, defendant

John Bramham Junior, security for the defendant appearance delivered him up in custody of the sheriff of this county in discharge of himself in the other bail.

Page 487 1746

Daniel Hornby, plantiff against

In debt

Richard Yarbrough, defendant) This date came as well the plantiff by Zachary Lewis, gent. attorney as the defendant by Wm. Waller, gent., his attorney, (continued) ORDER BOOKS OF ORANGE COUNTY, VIRGINIA 1734-1755

Book 4 1743-1746

Page 20- 24 Sept. 1743

In the action of trespass?? on the case between John Swayre plantiff and Richard Yarbrough, defendant, at the defendant's motion ????? imparlance is granted him until the next court.

Page 235 | Bellefield, John & Jordan, Wm vs Yarbrough, Richard Jan. 1744

 Judgment is granted plantiffs against said defendant and sherrif for the part of the sum sued for in the declaration shall appear to be justly due unless defendant appear at next court and answer the said action.

Page 235 + Jan. 1744 Hornsby, Daniel vs Richard Yarbrough--In debtage

t The sheriff having returned the ?????not executed for want of time, on the motion of plantiff's attorney, it is ordered an ab^s??Capicas?issue returnable next court.

Page 260 Jan. 26, 1744

 φ Upon the petition of John Newport against Richard Yarbrough for four pounds current money of Virginia or six hundred fifty pounds tobacco due by note of hand. This day plantiff produced the said note and acknowledged he had received part of said sum and it appearing that two pounds sixteen shillings and one penny was the ballance due to the said John therefore it is considered by the court that he recover against the said Richard the sum of two pounds sixteen shillings and a penny and his costs by him about his suit in that behalf expended and the said defendant in mercy $\frac{1}{2}$

Page 29 Sat. 28 March 1744 Issac Smith, plantiff) against) + Richard Yarbrough, defendant)

This day came as well the plantiff by James Porteus, Gent., his attorney, as the defendant in his proper person and the said defendant confesseth the plantiff's action for five pounds ten shillings and six pence current money, the **Meismann in the** declaration mentioned. debt

In debt

Therefore it is considered by the court that the plantiff recover against defendant the said sum of five pounds ten shilling and six pence and his cost by him about his suit in this behalf expended and the said defendant in mercy

Page 307 John Eclfield & Wm Jordon, gentlemen Ex^{r3} of Thomas + Wright Felfield, gent. dec'd, plantiffs) against) in debt

This day came plantiffs by their attorneys and defendant being again solemnly called came not therefore it is considered may make

Revertiges -

* tracitoria

一時的道義

-

ministration and

日日の

CHIP-INTON

1987 AND

2000

的导动的

With a line

小市漫

动原白市

结约 月

管理总统

影利得

ORDER BOOKS OF ORANGE COUNTY, VIRGINIA 1734-1755

Book 3 1741-1743

Page 113 25 Mar. 1742

Richard Yarbrough is hereby appointed constable in the room of Matthew Hanton who being called appeared and having taken the oaths appointed by law subscribed the test and was sworn in the said office accordingly.

Page 210

新

Richard Yarbrough having made oath that he had attended five days as an evidence for Thomas Red against Abraham Strickler. It is on his motion ordered that he pay him for the same one hundred and twenty five pounds of tobacco according to law.

Innetible

the property 一時調季

Dis Anticia -

议、注意

Mar - Mar

ALL DI CAL SL

作物:副结 ****

1127

開始に

Nort HEALTH

医朝天外 100

R WALLAR AD

11 - 343 史はまできます

1 福山 記書で

A TUPES !!

"江海西代

TT AND

SE PLAN 1684 Autor 常設設

新会供考日 SULTING ?

We KE

(chiltre)

1182-618

- Storiand.

2.110年 豫川公

15 Martin

Freedow .

- 1.7

- Dear 12-19-14 415-340.1

Page 228 Sat. 28 day Aug. 1742

In the action of trespass??? upon the case between Mary Aylett, Wm. Mereweather, and Phillip Aylett, executrix and executors of last will and testament of John Aylett, gent. deceased, plantiffs and Richard Yarbrough, defendant at the defendant's motion a ? ? ? imparlance?? is granted him until the next court.

Page 228 28 Aug. 1742

In the action of debts between David McCullock, merchant, plantiff, and Richard Yarbrough, Matthew Hanton, and Charles Powell defendants, at the motion of the defendants to have ???? inger of kix bills in the declaration mentioned, it is granted them andthee suit is continued untill the next court.

Page 238 Thurs 23 Sept. 1742

Richard Yarbrough having taken the oaths appointed by the act of parliament to be taken instead of oath of allegiance as formerly and the adjuration ?? oath subscribed the test?? and was sworn to the military commission of ensign accordingly.

Sat. Sept. 25, 1742 Page 283

In the action of debts between David McCullough, merchant, plantiff and Richard Yarbrough, Matthew Stanton and Charles Powell, defendants, the defendants pleaded payment and the plantiff joyning in the issue?? the trial thereof is referred until the next court.

ORDER BOOKS OF ORANGE COUNTY, VIRCINIA 1734-1755

Book 3 1741-1743

Fage 44 October 5, 1741

Richard Yarbrough, Robert Shelton, David Bruce, Lawrence Greas and Robert Patterson in open court suverally acknowledged themselves indebted to our noversign Lord the King, his heirs and successors in the sum of twenty pounds sturling each to be levyed of their goods and chattles lands and htr, myd2?? to the use of our said sovereign Lord the King, his heirs and successors in case they do not personally appear at the next court to be held for the county on the fourth Thursday in November next there to give in their evidence for our Sovereign Lord the King against John Bruce and depart not thence till they be dismissed by the said court.

= Sighten/s

123-11

al-all it

A 4 1 1 1 1 1 1 1 1

4 - 13.4

· signation ·

nten 4 Atte

11

1-1

1 - 15

L'ant

1. 1. 11. 12

121497

e-pelierita:

また 1011

1 - B. ...

1. 1. 1. 1.

Page 88 Sat. 28th Nov. 1741

In the suit brought by John Allan Herick against Richard Yarbrough and Thomas Taylor for three pounds three shillings and three pence current money due by bills; the defendants not appearing, judgment is granted the said plantiff against the defendant for said may sum of three pounds three shillings and three pence current money and costs, together with seven shillings and six pence for an attorney's fee.

Page 119 25 Mar. 1742

George Chapman, storekeeper, for William Chuyhoind and Co. by oath proved his action?? against Richard Yarbrough to be two account?

pounds and eleven pence current money and that he had received no satisfation for the same, each is ordered to be certified on the said action??.

Page 119 25 Mar. 1742

The action of trespass?? upon the case between Joshua Yarbrough, plantiff, and John Griggs, defendant, is dismissed; said defendant being run away.

Page 128 Friday 26th Mar. 1742

Joshua Yarbrough having made oath that he had attended four days as an evidence for Richard Halcomb against Isaac?? Smith, it is ordered that he pay him for the same one hundred pounds of tobacco according to law.

Page 185 23 July 1742

24 24

In the suit by petition brought by William Chilwynd, Esq. and Company, plantiff, against Richard Yarbrough, defendant for two pounds eleven pence currentmoney due by action (account??) the plantiff having proved his account? and the defendant failing to appear, judgment is granted the the said plantiff against the said defendant for said sum of two pounds and eleven pence current money and costs together with seven shillings and sixpence for

Book 3 of Orange Co. Va. Court Orders continued

clear the land under Theopheleus Eddius who is hereby appointed overseer of said road and it is further ordered that the said Eddius with the aforesaid tithables cause the said road to be cleared and bridges to be made where they shall be wanting and when cleared keep the same in repair according to law.

Page 460 April 1743

The suit by petition brough by Wm. Petty, plantiff, against Joshua Yarbrough, defendant, being agreed dismissed.

Page 487 25 June 1743

In the action trespass upon the case between Humphrey Belle of London, merchant, plantiff, and Richard Yarbrough, defendant. The defendant not appearing and the sheriff having returned"a copy left"ix At the defendants motion it is ordered that an Alias Copis??? issued against said defendant returnable to the next court.

Page 496 Thurs. 28 July 1743

A Richard Yarbrough having taken the oath appointed by act of parliament to be taken instead of the oath of abjuration?? subscribed therefore on motion of Wm Rugsell, Gent. Sheriff of this county sworn deputy sheriff of this county accordingly.

1 contractor

11日本市内

一日 二日 二日 二日

The Contraction

そうち たきまたの

在10%的例

法非正行的

許強機能

DATASTR

行,地 一班包里里

- 10.油油 空料或

State of the second

1000 1000 1000 ORDER BOOKS FOR GRANCE COUNTY, VIRCINIA1734-1755

Book 2 1741-1743

Page 283 Sat. Sept. 25, 1742

In the action of trespass?? upon the case between Hery Aylett, Wm. Mereveather, and Phillip Aylett, Ex^I and Ex^{IS} of last will and testement of John Aylett, Gent., dec'd, plantiff and Eichard Yarbrough, defendant. Judgment by ????Gibil???streck?? is granted the plantiff against the said defendantfor the sum sued for shall appear justily due unless the said defendant appear at the next court to answer the said action. (a lot of the words were hard to make out some vere impossible)

1. 1.1.1

the total

Wet : the

N 8.22

Antip to -

· · /05

- water

Aret

116.5

1000

- MARTIN

int And

--- mig

一一二月二日

· · · · · · · · · ·

204

- - 2° Le. - 6.000-14

age brighter

at Sall

Walk Weti

Protection in

小学の

No. of the second

-

- ing

2.60

Page 328 10th day Jan. 1742

In the action of debt between David McCullock, merchant, plantiff, and Richard Yarbrough, Matthew Stanton, and Charles Powell, defendants for thirty four pounds ten shillings current money ??duly??appeared????the defendants came by Wm. Walter, their attorney who says that he is not informed by his said clients of any answer for said debts to the said plantiff in the said action to be given and he says nothing in barr??? thereof by each?? the said plantiff remains thereof against the said defendants undefended therefore it is considered by the court that the said plantiff recover against the said defendants the said sum of thirty-four pounds two shillings current money with interest thereon from the first day of October 1741 until paid and cost of suit.

Page 355 Friday 25 Feb. 1742

In the action of trespass?? upon the case between Mary Aylett, Wm. Mereweather, and Phillip Aylett, Ex² & Ex²⁵ of last will and testament of John Aylett, Cent., plantiffs and kichard Yarbrough, defendant, the defendant pleaded he did not assume and the plantiff joyning in the issue the tryal thereof is referred until next court.

Page 377 Sat. 26 Feb. 1742

The suit by petition brough by We Petty, plantiff against Joshua Yarbrough, defendant is continued until next court.

Page 415 25 Har. 1742

Joshua Yarbrough and Menj. Yowell having made their return on the order to view, lay off and mark the road petitioned for by Wa. Eddus in these words. "We have viewed the road from the upper ford called He Eddius's ford on the Reppidon????River to Wa. Satisfeys quarter and Find it will make a good road and very convenient for the publick" wherefore it is ordered by the court, that all the tituables under Elliott Boazaman, Thomas JOhes, Robert Carrell, Wm. Reid, Wm. Eddium, Henry Haw's, Wm Battaley,

Searching for Indexed Terms¹

First, find the name or phrase (search term) in the index. Then, from the menu bar, select "Edit", and then "Find" or press CTRL+F. A search field will appear in the upper right corner of the page. Enter the search term into this field and press ENTER. If the search term is not found, nothing will happen; otherwise, the search term will be displayed on the first page in which it occurs. Repeated pressing of the ENTER key will high-light other occurrences within the file. Use the left and right arrow buttons to the right of the search field to look ahead or to look backwards for other occurrences of the term in the document

A directory (folder) or even an entire hard drive may also be searched². First, high-light the selected folder or drive and then press SHIFT+CTRL+F to obtain a listing of all the files in which the search term appears. Next, select and open an individual file to find the first occurrence of the search term(s) in the file, as described in the preceding paragraph.

Index

+ 10+8+01+

Α

Abbot, Robert, 287 Abbott. 308 Abbott, Robert, 271, 305, 308 Abrall, Robert, 342 Accuff, Christopher, 240 Adams, Clarissa, 35 Airlett, John, 326 Aldredge, Eliza, 206, 280 Allen, Abraham, 238, 242, 243, 255 Allen, Ann, 239 Allen, Isaac, 238 Allen, Robert, 163 Allen, Robert N., 155, 163 Ambrose, Nancy, 57 Anderson, 88, 142, 226 Anderson, Frances, 43 Anderson, James, 70, 86 Anderson, John, 79, 81 Anderson, Marv, 142 Anderson, Sarah, 142 Anderson, Thomas, 75, 215 Anderson, William, 9

Andra. Olive, 166, 275 Armistead, Robert, 352 Arnold, 267, 271, 277, 283, 284, 286, 298, 333 Arnold, Ann, 268, 277, 298, 299 Arnold, Anthony, 238, 267, 268, 306 Arnold, Ben, 268, 298, 299 Arnold, Benjamin, 299, 321 Arnold, Lindsay, 340 Arnson, Ada, 10 Ascough, John, 84 Austin. John. 340 Axion, Sarah, 9 Aylett, 269, 271, 275, 277, 290, 326, 329, 360 Aylett, John, 325, 358 Aylett, Mary, 358 Aylett, Phillip, 358 Aylett, Robert, 287 Aylett, William, 283, 286, 287, 291, 308, 325, 326

+ 10+2+01 +

В

Baber, 239, 242, 243 Baber, Robert, 238, 243, 278, 279

¹ In order for the search feature of Adobe Acrobat[©] Reader to be enabled, a certain level of document legibility is required. That is, post-scanning processing cannot overcome poor print quality of an original document. With this caveat, each volume has been made searchable by Adobe Acrobat, version 9 or later.

² This may take quite some time, depending on the size of files contained therein.

Bailey, John, 234 Bailey, Robert, 232 Baillie, George, 24 Baily, Jane, 50 Baily, John, 234 Bailv. Robert, 234 Ball, Thomas, 218 Bankes, Thomas, 240 Banton, Matthew, 358 Barber, John, 177, 188 Barber, Robert, 230 Barker, James, 259 Barker, Mary, 271, 333 Barkham, Spencer, 146 Barnet, John, 354 Barnett, John, 296 Barrow, James, 161 Barton, William, 33 Basley, Richard, 146 Batte, William, 76 Baylor, John, 253 Beal, Elizabeth, 140 Beasley, 67, 69 Beasley, Ambrose, 57, 213 Beasley, Ann, 57 Beasley, Richard, 57, 59, 213, 219 Beasley, Sarah, 213 Beasley, William, 59, 219 Beasleys, Richard, 220 Beazley, Richard, 62 Beesley, John, 59, 218, 219 Belfield, John, 357 Bell, 225, 302 Bell, John, 238 Bell, William, 217, 220, 227 Bellany, Asa, 35 Bentley, James, 71 Berry, Anderson, 31, 32, 33 Bevill, Thomas, 71 Bide, Robert, 290 Biggerstaff, Sarah Carolina, 40 Billup, John, 154 Birch, Thomas, 238 **Bird**, 298 Bird, Robert, 268, 298 Bird, William, 277 Bishop, John, 162, 163 Bishop, Stephen, 142 Bloodworth, Joseph, 294, 295, 296 Bohannon, Duncan, 239 Bomgardener, Frederick, 311 Booker, Edmund, 220 Booker, Edward, 60 Boone, Carrie, 39 Boothe, William, 325 Borough, James, 138 Bowes, Nathaniel, 262

Boyd, Catherine, 10 Boyle, Hugh, 354 Bradley, John, 239 Bradley, Mary C., 262 Bradley, Robert A., 262 Bradly Bradley), John, 239 Bramblett, William, 238 Branch, Rocky, 166 Broadaway, John, 155 Brock, George, 260 Brown, Abraham, 174 Brown, Jesse, 174 Browne, Ann. 268, 298, 299 Brownlee, John, 167 Bruce, David, 360 Bruster, Henry H., 20 Bryair, Charles, 302, 322 Bumgrdour (Bomgardener), Fredrrick, 310 Burch, 243 Burch, Thomas, 239 Burk, Henry, 240 Burke, Charles, 71 Burlat, William, 81 Buttler, 239 Buttler, John, 238, 242

С

Cade, Andrew, 283 Cain, Peter, 338 Caldwell, Henry, 24 Caldwell, James, 142 Campbell, 232, 233, 235, 255, 256 Campbell, William, 31, 33 Carlton, Amy, 338 Carr, William, 238 Carrie, George, 65 Carson, 30, 31, 37 Carson, James M., 37 Castleberry, Elizabeth, 39 Cater. 4 Cater, Silas B., 4 Caudle, Samuel, 149 Chalham, Stephen, 31 Chambers, Timothy, 238 Chandela, Martin, 275 Chandler, 256 Chandler, Joseph, 278, 279 Chandler, Mart1n, 287 Chandler, Martin, 280, 287 Chandler, Timothy, 205, 256, 278, 279 Chapman, George, 359 Charles, Abraham, 237 Charles, James, 204 Chatham, 31 Chatham, James, 35 Chatham, Stephen, 30, 31

Chiles, 346 Chiles, Joseph, 340 Chiles, Thomas, 343 Chisum, John, 259 Chranshaw, John, 65 Chuvhoind, William, 359 Claiborne, 80 Claiborne, Mary, 338 Clark, 195 Clark, Sterling, 232, 233 Clarke, David, 140 Clarke, Elijah, 150 Clarke, Joseph, 298, 299, 321 Clopton, Harriet, 262 Clopton, Patrick, 262 Cloud, Ezekiel, 146, 147 Cloud, Jeremiah, 146, 147 Clough, Richard, 77-79 Cocke, Abraham, 76 Cockerham, 242 Cockerham, William, 239 Cockram, Joseph, 308 Cole, 155 Cole, Robert, 340 Coleman, Robert, 346 Coockson, Sarah, 241 **Cook**, 346 Cook, Joseph, 147 Cook, Judith, 147 Cordelia, Emily, 40 Corheim, Aaron, 148 Cornelius, George, 79 Cosby, Charles, 340 Cour, Queen, 303 Craig, James, 145 Craw, William, 39 Critchfield, Richard, 163 Crittenton, Henry, 60, 63 Crockett, Hugh, 230 Cross, John F., 262 Cross. William. 76 Crutcfield, William, 149 Cume, George, 65 **Currie**, 70 Currie, George, 75, 76, 215

D

Dales, Thomas, 142 Daniel, 261, 339, 357 Darnell, Catherine, 340 Davis, 63, 80, 82, 156, 164, 258, 340, 347 Davis, Elizabeth, 340 Davis, Lewis, 84, 184, 195 Davis, Mary, 81, 162 Davis, William, 63 Davis. Jas., 156

Debrillee, James, 254 Dejaruette, Mary, 347 DeJernett, Reuben, 146 Delaney, William, 149 DeWitt, Charles, 295-97 Dicken, John, 340 Dickens, 43 Dickens, Mary, 338 Dickey, John C., 172 Dixon, 136, 207, 209-10 Dixon, John, 208 Donellson, James, 280 **Dooly**, 149 Dooly, George, 149 Dougherty, John, 174 Douglas, James, 32 Douglas, John, 32 Douglas, Robert, 84 Downer, Benjamin, 238 Downer, John, 238 Downey, Edmond, 149 Downs, Henry, 292 Downs, John, 238 Downs, William, 149 Dozier, Thomas, 25 Duratt, Francis, 239 Duratt, Richard, 240 Duratt, William, 238, 239, 240 Durham, Thomas, 238 Durkie, Nathaniel, 146 Durrat, Francis, 279 Durrett, Francis, 255 Durrett, William, 252 Dyer, John, 239

Ε

Eacon. Nathaniel, 267 Eastham, George, 297 Echols, Boyd, 14 Eckhols, John, 71 Edwards, 41 Edwards, Angeline, 39 Edwards, Edward, 41 Edwards, Elizabeth, 41 Edwards, Enoch, 41 Edwards, James, 84 Edwards, Nancy, 41 Edwards, Susannah, 39 Edwards, William, 41 Ellington, 301 Ellington, John, 319 Ellington, Polly, 319 **Ellis**, 66 Ellis, John, 238 Erskin, Alex, 218 Erskine, Alexander, 81, 218 Estis, Robert, 77 Evans, Charles, 206 Evans, James, 54 Evans, Thomas, 206, 278, 279 Evins, William, 240

F

Farley, 74, 301, 350 Farley, Forrest, 319, 350 Farley, Henry, 74 Farley, Peter, 213 Farrar, Mary, 7 Fawlkes, Gabriel, 227 Fawlkes, John, 218 Fawlks, John, 218 Fernquest, Christine, 326 Fetters, George, 57 Few, William, 150 Finney, Benjamin, 23 Flournay, Francis, 142 Flournay, John F., 142 Floyd, Maurice, 286 Fogg, Nathaniel, 240 Folks, 73 Folks, Gabriel, 105, 123 Folks, John, 73 Forrest, Abraham, 213 Foster, Charles, 340 Foster, Elizabeth, 7 Foster, James, 217 Fowlkes, 91, 219 Fowlkes, Gabriel, 90, 105, 107, 123, 222, 227 Fowlkes, John, 57, 105, 113, 118, 122, 123, 222 Fowlkes (Fawlkes), John, 227 Frances, Mary, 5 Franklin, William, 43 Freeman, 331 Freeman, John, 265 Fretwell, Richard, 42

G

Galighrty, James, 147 Gant, 161, 163 Gant, Andrew, 161 Gant, William, 161 Garratt, 243 Garratt, John, 242, 244 Garrett, 346 Garrett, Thomas, 297 Garrett, William, 260 Garson, John E., 30 Gatewood, 272 Gatewood, Adeline R., 272 Gee, James, 199 Gee, Phillip, 162 Gen, 23, 33, 42, 47, 51, 142, 177, 210 a.xton, 340 George, John, 239 George, William, 227 Gibbs, John, 314 Gilleton, Nicholas, 205 Gillipsie, James, 35 Gillispie, 37 Gillispie, James L., 37 Gillispie, Milton W., 37 Ginney, Michael, 238, 239 Gleanings, Virginia, 283 Gleason, Henry M., 4 Golightly, James, 142 Good, Sarah, 10 Goodall, 244 Goodall, Charles, 244 Goodlow, George, 238 Gordon, William, 77 Graves, Reuben, 259 Gray, 80, 178, 189, 212, 222 Gray, Alex, 218 Gray, Alexander, 227 Gray, Joseph, 59, 219 Gray, Pauline, 54, 209 Gray, William, 253 Green, Marshall, 217 Greenwood, Thomas, 259 Griffice, Nancy, 39 Griggs, John, 359 Grinage, Joshua, 23 Groom, Lydia, 340 Groome, John, 340 Grymes, John, 315

н

Hackett, Thomas, 238 Hail, William, 68 Haile, Jesse, 33 Hailme, William, 66 Haines, John, 59, 219 Haley, Edward, 297 Hall, 40 Hall, John, 79, 81 Hall, John R., 259 Hall, Sally B., 301 Ham. Lucinda, 144 Hamilton, Alexander, 167, 176, 187 Hamilton, Joseph, 32 Hammock, Hugh, 147 Hampton, John, 81 Han (?Hancock, Handley?), Martha, 338 Hancock, Samuel, 40 Hancock, William C., 40 Hancock, William Crawford, 40 Handley, Joel, 57

Harbison, James, 174 Hardin, Henry, 31 Harding, James R., 347 Hardways, Seth, 85 Hardy, 301, 323 Hardy, Elijah D., 300, 335 Hardy, Joseph, 335 Hardy, Joshua & Mary A., 301 Harem, Thomas, 278 Hargett, Henry, 158 Harmon, William, 238 Harris, Jane, 320 Harris, John, 174 Harrison, 214, 238, 239, 259 Harrison, John, 293, 351 Harrison, Sarah, 259 Harrison, William, 238 Harrison, William T., 335 Harvey, James, 179, 190 Harwell, Rhoda, 338 Hatchell, William, 214 Hatchitt, 322 Hatchitt, Robt, 302 Haynes, Thomas, 23 Heard, Charles, 145, 147 Heard, Stephen, 149 Heath, William, 142 Heavill, Joseph, 240 Heber, Henry, 306 Hellard, Michael, 122 Helms, Jonathan, 158 Henton, William R., 38 Herndon, 238 Herndon, James, 297 Hewlett, Henry, 343, 346 Hezekiah, William, 105, 123 Higaens, Ann. 88 Hildreth, William, 9 Hildreth, Wilson, 9 Hill, Isaac, 280 Hill. Issac. 275 Higgins, William, 235 Hix, 265 Hix, Mary, 338 Hix, Richard, 70 Hohns, Joel, 323 Hollard, Michael, 107 Holliday, Ambrose, 142 Hollingsworth, 30 Hollingsworth, Henry, 30 Holloway, John, 238 Holloway, Robert, 239 Holmes, Curtis R., 301, 323 Holmes, Robert, 275 Holmes, Sally B., 300, 301 Holt, Eliza J., 7 Holt, Richard, 73, 91, 105, 107, 122, 123

Hoomes, George, 254 Hooper, 262 Hooper, Edmund, 261 Hooper, Joseph, 262 Hoore, Richard, 146 Hornby, Daniel, 354, 356 Horris, William, 206 Houston, John, 24 Hudson, 262, 300, 323 Hudson, James, 107 Hudson, John, 163 Humfres (Humphreys), Ann, 260 Hundley, Joel, 229 Hurt, 204, 271, 275, 286, 303, 333 Hurt, James, 235 Hurt, John, 269, 283, 284, 286, 287, 305, 306, 307 Hurt, Sarah, 305 Hurtt, John, 286, 287, 306-8 Hurtt, Sarah, 287, 306 Hutcheson, Robert, 294

I

Irby, 63, 64 Irby, Charles, 60, 64, 76, 88, 90, 226 Irby, Dolly P., 259 Irby, Harrison, 259 Irby, William, 259 Isbell, Henry, 244

J

Jackson, 75, 215 Jackson, Isaac, 75, 215 Jackson, James, 150 Jav. Ann Yarborough, 39 Jav. Jessie, 39 Jenings, Edmund, 327 Jenkins, Nelle Morris, 204 Jennings, Ann. 59, 219 Jennings, Edmund, 268, 269, 324 Jennings, Joseph, 217 Jennings, Robert, 218, 229 Jennings, Robt, 57 Jennings, William, 54, 57, 76, 82, 113, 118 Jenninga, William, 58 Jennings, Edmund, 269 Jennings, Robert, 58 Jennings, William, 58 Jeter, 219, 221 Jeter, James, 113, 118 Jeter, John, 113, 118 Jeter, Oliver, 54, 57, 58, 59, 218, 226, 229 Johns. 259 Johns, Jacob, 235 Johns, Joel, 301, 302

Johns, John, 238, 240 Johns, Joseph, 258 Johnson, Jane, 340 Johnson, Jonathon, 239 Johnson, Thomas, 253 Johnson, Timothy, 278, 279 Johnston, 259 Johnston, Isaac, 54 Jones, 163, 214, 339 Jones. Dudlev. 30 Jones, Pauline, 38 Jones, Thomas, 142, 236, 293 Jones, Thomas C., 262 Jordan, 57, 113 Jordan, Samuel, 118 Jordan, Son, 54 Jordon, 75, 215 Jordon, Samuel, 75-78, 215 Jordon, William, 75, 76, 77, 215 Joseph, Amanda, 14 Judkins, Sarah, 338 Justice, Isaac, 149 Justices, Maties, 298

Κ

Kannon, Elizabeth, 259 Kannon, Mary, 259 Kelley, William, 182, 193 Kennon, William H., 30 Killgo, Robert, 147 Kilgore, Robert, 147 Kimball, 113, 118, 164 Kimball, Peter, 163 Kimbrough, Joseph, 340 King, Hannah, 17 Kirkland, Jesse, 180, 191

L

Lan. Samuel. 38 Lane. Amanda. 40 Lane, John, 268, 298 Lang, John, 149 Lasseter, John, 24 Latham, 238 Latham, John, 238 Lawrence, John, 260 Lawson, 252 vlilliam, 253 Lawson, William, 235 Layton, Stephen, 182, 193 Lea, John, 174 Lea, William, 174 Lee. 158 Lee, Edward, 39 Lee, Richard, 342

Lee, William, 206 Leewood, Edmund, 347 Leget, John, 149 LeNance, John, 71 Lener, Edmund, 302, 322 Leonard, Joe, 178, 189 Lester, Adam R., 31 Lewis, 84, 166, 184, 195 Lewis, Charles, 57 Lewis, Elizabeth, 337 Lindsay, James, 238 Lindsay, John, 146 Lockwood, Frances, 240 Lowe, William, 142 Lowrey, 40 Lowrey, Basil, 40 Lowrey, Emily, 40 Lowrey, John H., 40 Lucas, 142 Lucas, Barbara, 142 Luck. Francis. 259 Lumnkin, Jacob, 268 Lump, Jacob, 298 Lumpkin, Anna R., 30 Lumpkin, Jack, 30, 31 Lumpkin, Jacob, 298, 299, 321

Μ

MacCallister, Andrew, 269 Macnemara, Sarah, 339 Macon, James, 325 Madison, James, 236 Malory, Roger, 298 Marshall, William, 239 Martin, James, 30, 31, 32 Martin, Thomas, 302, 322 Martin, Zachary, 310-311 Martin, Zachery, 292, 310 Mason. 322 Mason, Hannah, 302, 322 Mason, James. 346 Mason, Nathaniel, 302, 322 Mason, Travis, 302 Mauldin, 260, 297 Mauldin, Richard, 260, 280, 294, 297, 353, 355 May, James, 107, 122 May. John. 239 McClendon, Jacob, 147 McCollum, William, 172 McCullock, David, 358 McLane, Bobbie J., 14 McLaughlin, David, 31 McManus, Isabella, 39 Mills, Henry, 260 Mills, Martha, 135 Mitchell, 335

Mitchell, Ann, 338 Mitchell, Hannah, 335 Mitchell, Samuel, 338 Mitchell, Stephen, 142 Moore, George, 179, 190 Moore, Matthew, 149 Moore, William, 179, 190 Morgan, John, 238 Morris, 181, 192 Morris, Nancy, 133 Morris, Thomas, 238 Morris, William, 232, 233, 270 Morton, Jacob, 347 Morton, Joseph, 312 Moryson, Francis, 283 Motley, Joseph, 225 Munford, 82, 213 Munford, Robert, 54, 212, 214 Murphy, William, 174

Ν

Nail, Henry, 33 Nance, John, 70, 71 Nanny, Tom, 352 Napier, Richard R., 282, 291 Nebber, Jane, 244 Nelms, Joshua, 161, 164 Neviles, John, 68 Newport, John, 357 Newsan, Ephram, 157 Nichols, 238 Nichols, George, 149 Nichols, John, 74, 238 Nichols, William, 149 Nordick, Abraham, 149 Normand, John, 238 Nowell, James, 238 Nowlin, John, 210

0

Oakes, John, 270, 271, 333 Oaks, John, 280, 305 Ogilvie, 242, 243 Ogilvie, William, 242, 243 Oliver, 184, 195, 219 Oliver, John, 207 Oneal, John, 149 Osteen, Solomon, 14 Owen, 39, 64, 166, 212 Owen, George S., 39 Owen, John, 174, 186 Owen, Sallie R., 39 Owen, William, 39 Owens, John, 174, 239 Owens, John, 174, 239 Owins (Owens), Thomas, 149

Ρ

Page, Annie W., 335 Pailev. John R., 234 Parham, 214 Parham, George, 238 Parham, Susanna, 338 Parish, Raleigh, 64 Parnell, Cynthia, 52 Parriott, Michael, 239 Parrish, John, 343, 346 Parrott, Sarah, 235, 252 Pasmuch, 341 Pasmuch, Richard, 341, 342 Patillo, George H., 43 Patrick, David, 31, 33 Patrick, Mary, 31 Payne, 37, 82 Pavne, David H., 37 Payne, John, 212 Payne, Samuel, 30 Pearson, Richard, 9 Peatross, Matthew, 255 Peavy, Joseph, 142 Pendleton, James, 238 Perkins. Samuel, 340 Perry Jr., Jno., 238 Peterson, John, 78 Philips, John, 54, 213, 226 Philips, Reuben, 158 Phillips, 14 Phillips, John, 228 Pickett, James, 295 Pierce, George, 40 Pigg. Paul. 240 Pillow, William, 213 Pindar, John, 207 Pinkston, Lavinia H., 148 Pinnell, Jonathan, 181, 192 Plant, John, 238 Poindexter, John, 260 Pollard, 260, 262 Pollard, Sara, 261 Pollard, Sarah, 260, 261 Pollard, William, 308 Pool. Mary. 156 Pool, William, 77 Pope, John, 163 Porter, Nathaniel, 11 Porteus, James, 357 Portor, Nathaniel, 11 Potter, Daniel, 163 Powell, Ambrose, 297, 311 Powell, Charles, 358 Powell, Harriet, 259

Powell, Henry, 217 Powell, Martha, 217 Pratt, Jonathan, 294 Presfer (Presler?), Andrew, 71 Presley, Andrew, 70 Preslev. Thomas, 174 Preslor, Thomas, 174 Presly, Andrew, 65 Price, Francis, 232, 233 Price, Robt W., 347 Proctor, 73, 105, 123 Purdie, 209, 210, 351 Purdie, Alex, 207, 208, 234 Purtts, John, 286 Putman, 217, 314 Putman, Charles H., 38

Q

Quales (Quarles?), Roger, 255 Quarles, Roger, 238 Quinn, 218 Quinn, Joseph, 54, 218, 220, 228 Quinn, William, 213

R

Raigins, Jesse, 167, 176, 187 Randall, Phoebe, 338 Randell, Olive, 338 Rannnon, John, 275 Rapon, Jeremiah, 355 Raven, Nancy, 134 Rawlins, 84, 205, 282 Rawlins, Jeremiah, 240 Rawlins, William, 84, 325 Reed. John. 32 Reeves, John, 352 Reynolds, Arthur, 43 Reynolds, Arthur Lester, 43 Revnolds. Lester. 43 Revnolds. Marion. 43 Riden, Joseph Scot, 149 Rieves, Thomas, 39 **Rives**, 39 Rives, Jackie, 39 Rives, Reuben P., 39 Rives, Thomas, 39 Robarts, John, 62 Roberts, 152 Roberts, Henry, 152 Roberts, John, 149 Roberts, Levi, 152 Robertson, 66, 68, 212 Robertson, Edward, 73, 105, 123 Robertson, Henry, 54, 86 Robertson, John, 54, 214, 226

Robertson, Priscilla, 88, 226 Robins, Thomas, 259 Robinson, 324 Robinson, Edward, 88 Robinson, John, 238 Robinson, Lucien, 324 Robinson, Nathaniel, 73, 105, 123 Robinson, Samuel, 324 Ronaldson, Patrick, 266 Ross, George, 32 Ross, Israel, 181, 192 Rowland, Rob, 70 Rowland, Robert, 73, 105, 123 Rry (??Roy??), Joshua, 297 Russell, 356 Russell, William, 356 Rutledge, Russell, 229 Ryan, 282, 291 Ryan, Joseph, 30 Ryland, Sarah, 57

S

Sammon, William, 302 Sample, Martha, 9 Sanam, Cornelius, 286, 306 Sanders, 49 Sanders, James G., 174 Sanders, Lewis, 174 Sanior, James, 233 Scarbrough, 203 Scarbrough, Richard, 203 Scott, 17 Scott, James, 71 Seal, John, 240 Secrest, Gertrude Connie J., 157 Sellars, Jacob, 205, 282 Sellers, Jacob, 279 Sellers, Phillip, 157 Senter, Stephen, 232, 233 Severight, John, 158 Shannon, 149 Simmons, Elizabeth, 21 Simms, George, 233 Simms, John, 163, 233 Simms, William, 233 Sims, John, 340 Slainback, William, 81 Smith, Christopher, 205, 278, 279 Smith, Elizabeth, 340 Smith, Elizabeth Wiley, 43 Smith, Issac, 357 Smith, James, 351 Smith, John, 70, 90, 91, 107, 122, 235, 332, 333 Smith, Mildred (Milly), 41 Smith, Robert, 238 Smith, Thomas, 271, 280, 287, 305

Smith, William, 41 Smithson, Sarah, 323, 335 Solan, Jeremiah, 244 Southworth, William, 239, 240 Sparks, Henry, 314 Sparks. Zacharv, 292, 297 Sparks, Zachery, 314 Spencer, 313 Spencer, Edward, 355, 356 Spencer, Moses, 32 Spurlock, 334 Spurlock, Mary, 339 Stanley, 262 Stanley, Frances, 262 Stanton, Matthew, 358 Staples, Thomas, 335 Stapleton, Cyril D., 43 Starret, Benjamin, 30 Starrett, 30, 31 Starrett, Benjamin, 30 Staton, Frederick, 155 Stevens, 254 Stevens, Chas, 260 Stone, Richard, 65, 74, 75, 91, 215, 218 Stones, Richard, 222, 226, 227 Story, Joshua, 298 Street, David, 300 Suchett, Samuel, 235 Sulton, John, 206 Suttcn, John, 242 Sutton, 205, 240, 279 Sutton, John, 205, 238, 278, 279, 280 Swan, Jeremiah, 239 Swayre, John, 357

т

Tarborn, William, 73, 74 Tarriley, Joseph, 40 Tayler, John, 292 Tavlor. 267. 313. 346. 359 Taylor, Edmund, 260, 261 Taylor, James, 205, 298, 327 Taylor, William, 238, 260 Taylor, Zachary, 297 Tcmpkins, Daniel, 235 Temple, Joseph, 260, 277 Templeton, John, 146, 147 Terrell, Charles, 346 Terrell, Harry, 346 Terrell, Henry, 343 Terrell, John, 238 Terrell, Timothy, 30 Terrell, William, 238 Terry, 206, 340 Terry, Emanuel, 340 Terry, Stephen, 84

Terry, Thomas, 206 Theseal, Edward, 71 Thomas, Christopher, 354 Thomas, James, 155 Thomas, John, 239 Thomason, Travis, 202 Thompkins, Christopher, 235 Thompson, 64 Thompson, Samuel, 57 Thornton, 202 Thornton, John, 260, 261 Thrower, Edward, 232 Thueatt, James, 142 Thwaitt, Edmund, 105, 123 Tiller, Lucy, 262 Tinsley, John, 25 Tomkins, Christopher, 255 Tomkins, Francis, 255 Tomkins, Robert, 255 Tony, Rob, 60 Torborn, William, 73 Torrence, Clayton, 202 Towler, William, 301, 335 Town, James, 277 Townes, David, 233 Trice, William, 272 Turner, 22 lewis, 238 Turner, Elizabeth, 180, 191 Turner, Henry Y., 174 Turner, James, 235, 238, 240 Turner, John, 180, 191 Turner, Martha, 180, 191 Turner, Richard, 238 Twiman, William, 317

۷

Vance, 62 Vance, James, 174 Vinson, 162 Vinson, Charles, 240

W

Wagnon, Daniel, 146 Walden, Charles, 239 Walker, 172, 347 Walker, Edmund, 71 Walker, Thomas, 239 Wallace, Jeff, 105, 107, 122, 123, 227 Wallace, Jeffery, 73, 105, 123 Wallace, Mary, 77 Wallis, Jesse T., 174 Walton, 319 Walton, George, 57, 58, 214, 222, 227, 319, 348, 351 Walton, John, 348, 351 Walton, Martha, 348 Walton, Polly, 25 Walton, Simeon, 214 Ware, Elisha, 49 Ware, Sarah H., 49 Ware, Sarina, 49 Warren, Charles, 32 Warren, John B., 11 Watkins, Eliza, 272 Watkins, Francis, 351 Watkins, John, 149 Watson, Hannah, 301, 335 Watson, William, 63, 220 Wattson, William, 217 Webb, Jesse, 149 Webber, Henry, 305 Weber, Henry, 307 Webster, John H., 259 Wedman, Judy Mae, 22 Wesley, John, 38, 43 West, John, 298 Wharton, Richard, 290 Wharton, Samuel, 179, 190 White, Henry, 238 White, Jacob, 30 White, James, 149 White, Peter, 206, 269, 324 White, Richard, 163 White, Thomas, 238 Whitehead, 282, 290, 291 Whitehead, Eliza, 282, 338 Whitehead, Elizabeth, 290 Whitehead, Phil, 287 Whitehead, Philip, 290, 291, 304 Whitehead, Phillip, 282 Whitehead, Richard, 291 Whitlock, Sarah, 265 Whitmire, Bertha Alene, 22 Whitney, James R., 33 Whitt, John, 340 Wiggins, Willis, 157 Williams, 30, 192 Williams, Daniel, 233 Williams, Henry, 149 Williams, James, 146 Williams, Joshua, 155 Williams, Nathaniel, 30 Williams, Robert, 30 Williams, Samuel, 206 Williams, William, 204 Williamson, 31 Williamson, George, 31, 32, 33, 34 Williamson, Gilbert E., 48 Williamson, Joseph, 283 Willis, 40, 204, 282, 317, 327 Willis, Robert, 65

Willis, Thomas, 204 Wilson, John, 297 Wilts, Virginia, 202 Winn, 54 Winn, John, 64, 218 Winston, 290 Winston, Philip B., 261 Woodcock, Henry, 240 Woodroof, Clifford, 138 Woods, Josiah, 238 Wrenn, Francis, 266 Wright, 200, 266 Wright, John, 205 Wright, Lewis, 142 Wright, Margaret, 260, 261 Wyatt, 298 Wyatt, Zachariah, 11 Wylene, Jessie, 43 Wynne, Mary, 338

Y

Yancey, Lewis, 200 Yancey, Richard, 254 Yarberough, Richard, 270 Yarberry, James., 147, 156, 170, 179, 190, 238, 275, 297 Yarberry, Richard, 197, 268 Yarboro, 40, 80, 82, 184, 212 Yarboro, Hannah, 213 Yarboro, Henry, 81 Yarboro, Jordon, 212, 213 Yarboro, Priscilla, 74 Yarboro, Richard, 84 Yarboro, Thomas, 80 Yarboro, William, 57, 58, 82 Yarboroh. Thomas. 80 Yarborough, 14, 40, 60, 182, 184, 193, 195, 316 Yarborough, Jeremiah, 193 Yarborough, Amanda, 143 Yarborough, Ambrose, 181, 182, 192, 193 Yarborough, Ann, 39 Yarborough, Anne, 338 Yarborough, Benjamin, 136 Yarborough, Charles, 235 Yarborough, Edward, 146 Yarborough, Elizabeth, 23, 40, 259 Yarborough, Ezekiah, 123 Yarborough, Frances, 59 Yarborough, Hannah, 218 Yarborough, Henry, 75, 113, 118, 215 Yarborough, J. G., 178, 189 Yarborough, James, 21, 25, 30, 143, 145, 150, 234, 338 Yarborough, Jane, 59, 219 Yarborough, Jeremiah, 230

Yarborough, John, 39, 40, 41, 73, 232, 233, 282, 339 Yarborough, Jordan, 54 Yarborough, Joseph, 50, 259 Yarborough, Joshua, 138, 174, 186 Yarborough. Littleton, 23 Yarborough, Marv. 338 Yarborough, Moses, 107, 122, 179, 190 Yarborough, Nancy, 39, 142 Yarborough, Polly, 39 Yarborough, Rachel, 180 Yarborough, Randall, 335 Yarborough, Richard, 84, 197, 204, 232, 258, 268, 282, 315 Yarborough, Samuel, 87, 107, 122, 234 Yarborough, Sarah, 39, 265 Yarborough, Susanna, 138 Yarborough, Thomas, 25, 54, 81, 145, 150, 212, 346 Yarborough, William, 40, 54, 60, 150, 235, 278, 279.338 Yarborough, William H., 182, 193 Yarborour, Richard, 275 Yarborow, 84 Yarborow, John, 84 Yarborow, Richard, 84 Yarborrough, 341 Yarborrough, Edward, 341, 342 Yarborrough, Thomas, 65, 113, 118 Yarbough, Ambrose, 155 Yarbourgh, Thomas G., 211 Yarbro, 70, 71, 80, 82, 86, 162, 254, 351 Yarbro, Henry, 70, 113, 118, 163 Yarbro, Jordon, 80 Yarbro, Joshua, 311 Yarbro, Thomas, 75, 215 Yarbro, William, 70 Yarbroth, James, 31, 32 Yarbrou,gh Samuel, 259 Yarbrough, 13, 58, 195, 235, 242-44, 253, 323, 349-52 Yarbrough, James, 242 Yarbrough, Ishom, 228 Yarbrough, Temperance Dianisha, 259 Yarbrough, Abigail, 275, 280 Yarbrough, Abraham, 235, 237, 238, 241, 244 Yarbrough, Adeline R., 272 Yarbrough, Ambrose, 166, 182, 193 Yarbrough, Ann, 213, 265 Yarbrough, Anne, 140, 331 Yarbrough, Archibald, 227 Yarbrough, Benjamin, 255 Yarbrough, Betty, 107, 122, 227 Yarbrough, Caroline F., 48 Yarbrough, Carrie E., 22, 65 Yarbrough, Catherine, 226 Yarbrough, Cecil, 202

Yarbrough, Charles, 238, 239, 240, 244, 253, 254, 255, 256 Yarbrough, Christian, 204, 317 Yarbrough, Clement, 149 Yarbrough, David, 10 Yarbrough, Diana, 237, 252 Yarbrough. Dorothy, 43 Yarbrough, Edward, 205, 206-7, 238, 239, 278, 279, 341, 342 Yarbrough, Eleanor, 287 Yarbrough, Elisha, 261-62 Yarbrough, Eliza, 7, 242 Yarbrough, Elizabeth, 34, 35, 264, 265, 268, 299, 321, 337 Yarbrough, Elizabeth J., 236 Yarbrough, Emily, 40 Yarbrough, Frances, 179, 190, 219, 339 Yarbrough, Francis T., 301 Yarbrough, Franklin, 7 Yarbrough, George, 10, 11, 148 Yarbrough, George W., 166 Yarbrough, Gideon, 32 Yarbrough, Hannah, 212, 226, 228, 338 Yarbrough, Harriet J., 262 Yarbrough, Henry, 57, 60, 63, 73, 74, 76, 163, 244 Yarbrough, Henry M., 236 Yarbrough, Hezekiah, 74, 222 Yarbrough, Hiram, 158 Yarbrough, Isaac, 45 Yarbrough, James, 30, 31-34, 233, 238-39, 242, 243, 255, 256 Yarbrough, James E., 272 Yarbrough, James J., 11 Yarbrough, James M., 167, 176, 187 Yarbrough, James S., 348 Yarbrough, James W., 4 Yarbrough, Jasper, 35 Yarbrough, Jeremiah, 31, 151, 152, 254, 346 Yarbrough, Jesse G., 262 Yarbrough, Joel, 158, 294, 296, 343, 346, 354 Yarbrough, John, 161-64, 255, 286, 287, 297, 303, 306, 307 Yarbrough, John Gordan, 22 Yarbrough, John H., 7 Yarbrough, John R., 347 Yarbrough, Jordan, 64, 214, 228 Yarbrough, Jordon, 64, 212, 213, 214, 218 Yarbrough, Josbua, 313 Yarbrough, Joseph, 144, 300, 301, 302, 319, 323, 347, 351 Yarbrough, Joseph D., 347 Yarbrough, Josh, 70, 71 Yarbrough, Joshua, 88, 161, 162, 164, 174, 293, 295, 297 Yarbrough, Katherine, 35 Yarbrough, Leana, 302, 322

Yarbrough, Lewis, 135 Yarbrough, Littleton, 152 Yarbrough, Lucinda Chaffin, 13 Yarbrough, Manoah, 161 Yarbrough, Marcella, 167, 176, 187 Yarbrough. Margaret, 43 Yarbrough, Margaret E., 261 Yarbrough, Martha, 9, 227, 301 Yarbrough, Mary, 234 Yarbrough, Melonah, 161 Yarbrough, Micajah, 162 Yarbrough, Milly, 9, 48 Yarbrough, Moses, 63, 73, 74, 75, 105, 107, 122, 123 Yarbrough, Nancy, 20, 35, 39 Yarbrough, Nathan, 9 Yarbrough, Nathan M., 10 Yarbrough, Owen, 166 Yarbrough, Patty, 338 Yarbrough, Phebe, 11 Yarbrough, Phoebe, 11 Yarbrough, Priscilla, 226 Yarbrough, Rachael, 150 Yarbrough, Rhoda, 338 Yarbrough, Richard, 158, 204, 268-71, 287, 291, 295-99, 308-12, 356-60 Yarbrough, Richardard, 292 Yarbrough, Robert P., 203 Yarbrough, Sally, 158 Yarbrough, Samuel, 63, 64, 66, 78, 80, 90, 91, 142 Yarbrough, Sarah, 9, 52, 176, 187, 214, 287, 293 Yarbrough, Sarah B., 301 Yarbrough, Sarah P., 323, 335 Yarbrough, Silas, 51 Yarbrough, Susan W., 335 Yarbrough, Susannah, 31 Yarbrough, Thomas, 24-25, 63, 64, 73, 75, 78-79, 105, 123 Yarbrough. Thomas Griggs, 252 Yarbrough, Thomas J., 261, 262 Yarbrough, Thonas, 244 Yarbrough, Vincent, 178, 189

Yarbrough, Virgil, 202 Yarbrough, Walter, 146 Yarbrough, Wiilliam, 278 Yarbrough, Wiley, 43 Yarbrough, William, 60, 87, 239, 241, 252, 255, 280, 351 Yarbrough, William G., 4 Yarbrough, William H., 262 Yarbrough, William N., 262 Yarbrough, William S., 181, 192 Yarbrough, William W., 347 Yarbrough, Willian, 226 Yarbrough, Williarn, 252 Yarbrough, Wyatt, 52 Yarbrough, Zachariah, 63, 161 Yarbrough, Zackary, 60 Yarbrough Abraham, 241, 244 Yarbrough Jr, Richard, 204 Yarbrough Lydia, 9 Yarbrough Sr. Joseph, 301 Yarbrough Sr. Richard, 204 Yarbrough William, 241, 252 Yarbrough, Alsop, 260 Yarburah (Yarbrough), Richard, 268 Yaroroug (Yarborough), Edward, 147 Yearborrough (Yarborough), Edward, 341 Yerby, 6, 202 Yerby, Isaac, 6 Yerby, J. N. (Bud), 6 Yerby, James T., 6 Yerby, Martha, 12 Yerby, Mary, 12 York, John G., 37 Young, John, 149

Ζ

Zachariah, John, 63 Zachary, David, 90 Zachary, Nancy, 25 [Created with TExtract /www.Texyz.com]